

# Examination Policies Map modifications

June 2022

1.	Introduction	3
2.	Amendments to Sites of Importance for Nature Conservation (SINCs)	4
3.	Site allocations	9
4.	Scheduled Monuments	37
5.	Waste site	39
6.	Vale Royal and Brewery Road LSIS	41
7.	Cultural Quarters	43

#### 1. Introduction

- 1.1 This document sets out the proposed changes to Policies Map designations that have arisen since the end of the Regulation 19 consultation. These map changes are set out in the Schedules of Modifications for the Local Plan where relevant, but are also set out in this document with additional detail. These map changes are in addition to those set out in following document:
  - Policies Map changes from adopted Local Plan, Proposed Submission (Regulation 19) in the Examination Library (document reference PD6, September 2019)
- 1.2 The Council proposes that the changes set out in these documents will made to the Islington Local Plan Policies Map.
- 1.3 This document supersedes the following document:
  - Policies Map Changes, Examination addendum January 2021 in the Examination Library (document reference PD5a, March 2021)
- 1.4 Further information on the new Local Plan can be found at the Council's website: <a href="https://www.islington.gov.uk/localplan">www.islington.gov.uk/localplan</a>

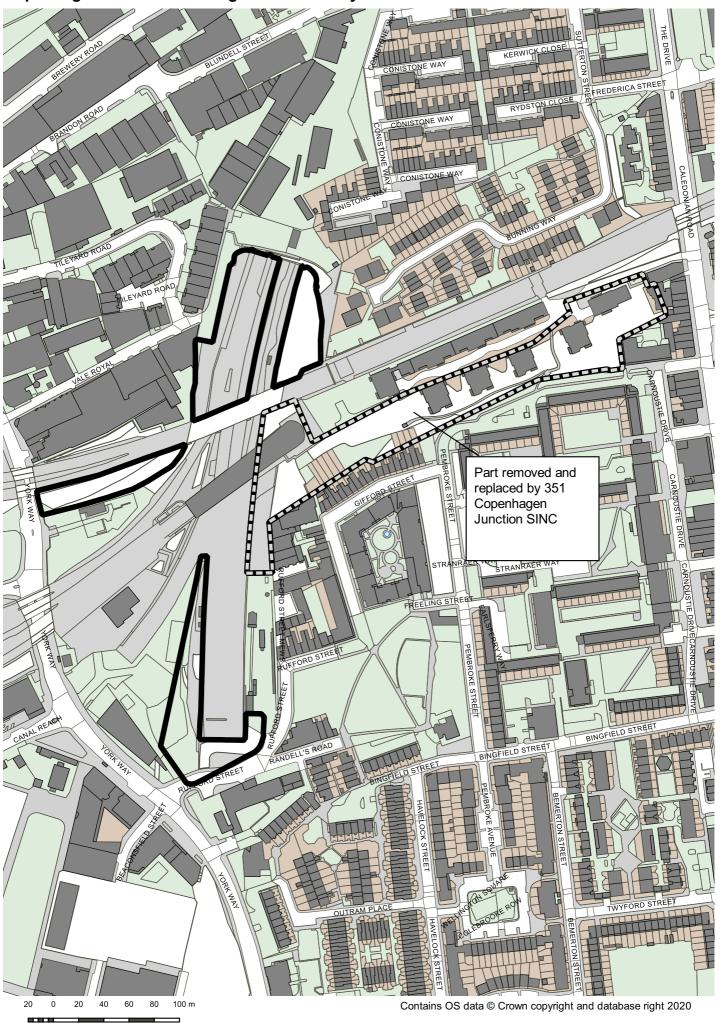
## 2. Amendments to Sites of Importance for Nature Conservation (SINCs)

#### 351 Caledonian Road

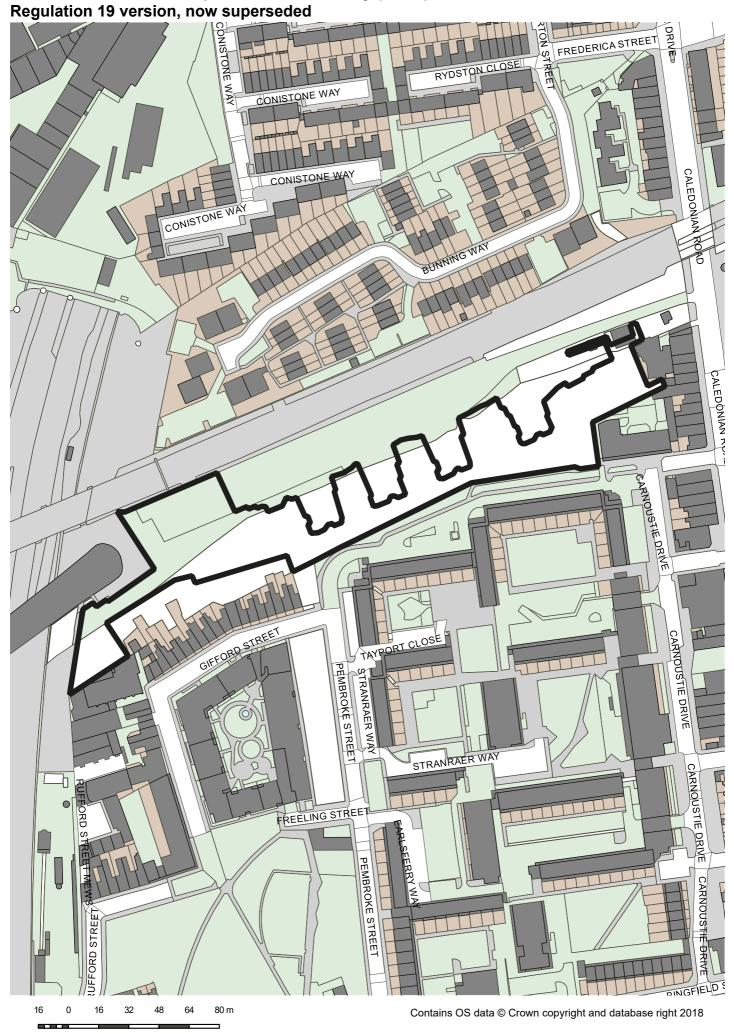
- 2.1 The SINC boundary for 351 Caledonian Road has been amended for the following reasons:
  - The residential gardens on Gifford Street have been retained as SINC (they are currently designed as SINC under the Copenhagen Junction designation). At Regulation 19 stage it was proposed to exclude these gardens due to the limitations on managing private residential gardens as SINC however these gardens benefit from a bespoke management agreement outlined in the s106 agreement for the development of 351 Caledonian Road (2014/0609/FUL) to use the gardens in a manner to promote their nature conservation and biodiversity value (the Gifford Street Agreements).
  - The boundary around the buildings on site and around the entrance to the site has been amended for improved accuracy. This has been possible due to updated Ordnance Survey Mastermap mapping which includes the development on site and receipt of a Habitat and Biodiverse Roof Plan. This revised boundary also includes a small curved parcel of SINC value land at the north east of the site near the entrance of the site.
    The western boundary has been extended west to adjoin the railway line. This covers the SINC designation currently part of the Copenhagen Junction designation. This area was not included in the replacement 351 Caledonian
- 2.2 Refer to main modification SDMP56 in the Strategic and Development Policies modifications.

Road designation in error and has therefore been reinstated.

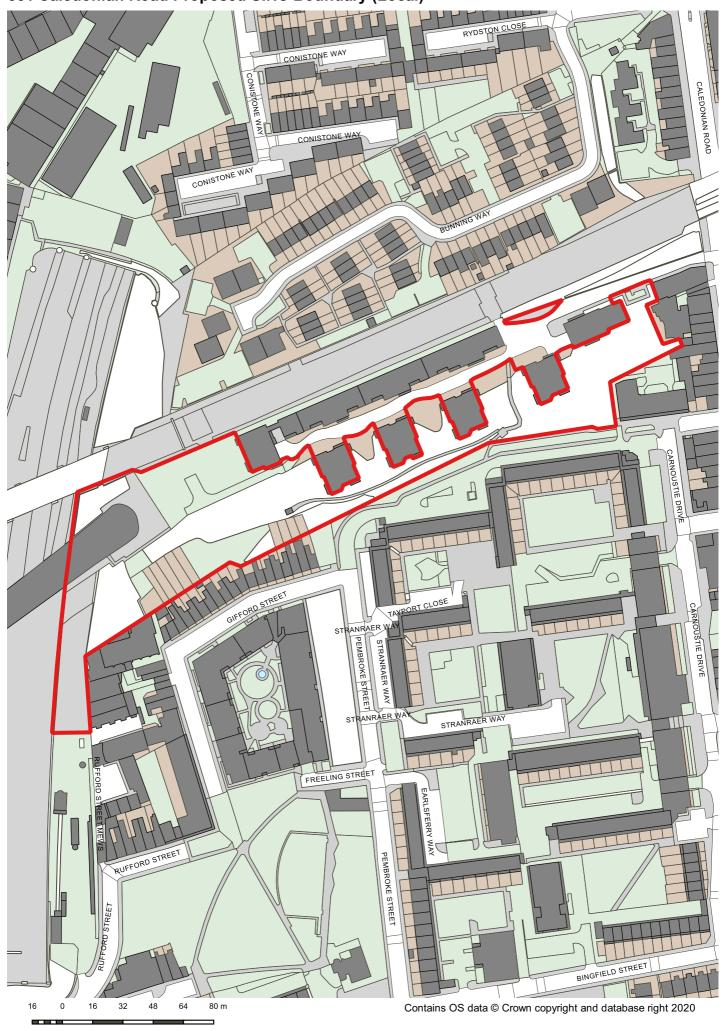
#### **Copenhagen Junction Existing SINC Boundary**



### 351 Caledonian Road Proposed SINC Boundary (Local)



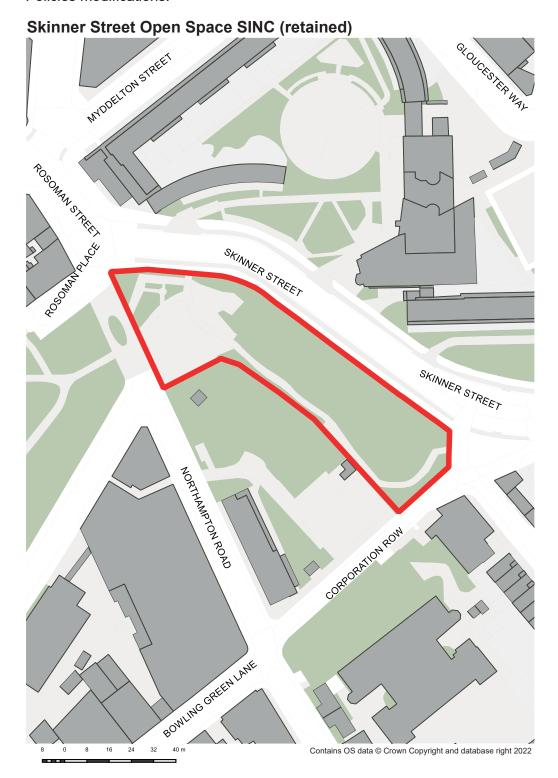
351 Caledonian Road Proposed SINC Boundary (Local)



#### **Skinner Street Open Space SINC**

Skinner Street Open Space is a Local SINC identified in the existing Local Plan and Policies Map. Due to a database error this space was omitted from the Regulation 19 Policies Map. The SINC is not proposed to be de-designated and no change of status was proposed in the Islington Sites of Importance for Nature Conservation (SINC) Review (EB8 in the Examination Library).

Also refer to main modification SDMP56 in the Strategic and Development Policies modifications.



#### 3. Site allocations

3.1 As part of the examination the Council has allocated ten new Site Allocations, made amendments to three sites, and removed four sites. A number of site allocation reference numbers have been subsequently amended.

#### **New Site Allocations**

- GT2 154 Junction Road (added post hearing)
- KC8: Bemerton Estate South
- OIS9: Highbury Quadrant Congregational Church
- OIS12: New Orleans Estate
- OIS26: York Way Estate
- OIS27: Barnsbury Estate
- OIS28: Cluse Court Estate
- OIS29: Hillside Estate (amended post hearing to remove Hillside Park)
- OIS30: Kerridge Court Estate
- OIS31: Drakeley Court Estate and Aubert Court Estate

#### **Amended Site Allocation boundaries**

- VR1: Fayers Site, 202-228 York Way, Former Venus Printers, 196-200 York
   Way (amended post hearing to remove part of the site which is now VR5)
- VR5: 22-23 Tileyard Road and part of 226-228 York Way (added post hearing)
- OIS4: BT Telephone Exchange, Kingsland Green
- OIS13: Highbury Roundhouse Community Centre, 71 Ronald's Road / GT3: 71 Ronalds Road, and land to rear of 10 and 12 Arvon Road (amended post hearing)
- OIS23: Pentonville Prison, Caledonian Road
- BC10: 254-262 Old Street (east of roundabout) (added post hearing)

#### **Removed Site Allocations**

- OIS9: Ladbroke House, 62-66 Highbury Grove
- FP10: Former George Robey Public House, 240 Seven Sisters Road
- OIS12: 202-210 Fairbridge Road (removed post hearing)
- VR6: The Fitzpatrick Building, 188 York Way (removed post hearing)

#### Table of site allocation reference and name changes

**GT2 154 Junction Road (proposed boundary)** 



#### Main modification SA-MM-122

Allocation proposed to meet the need for Gypsy and Traveller pitches identified in the Gypsy and Traveller Accommodation Assessment (2019) and set out in SDMP Policy H12.

This site allocation was added after the examination hearings.

### **KC8: Bemerton Estate South**



Main modification SA-MM-15

### **OIS9 Highbury Quadrant Congregational Church**



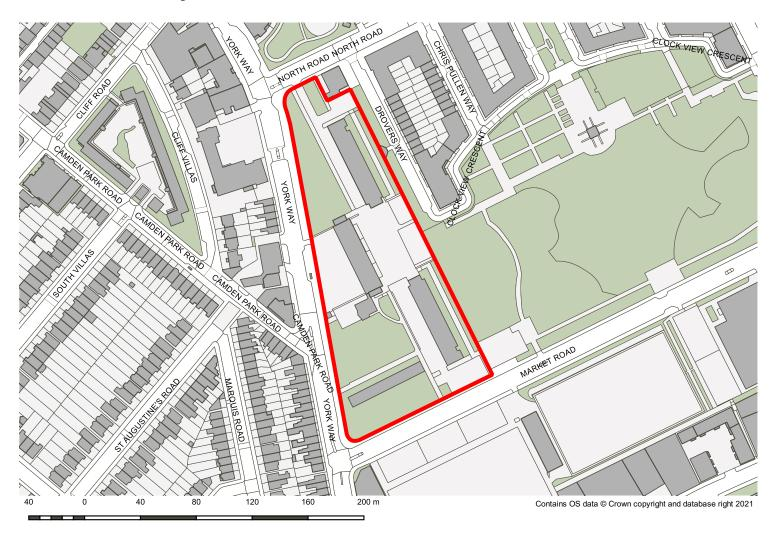
Main modification SA-MM-98

#### **OIS12 New Orleans Estate**



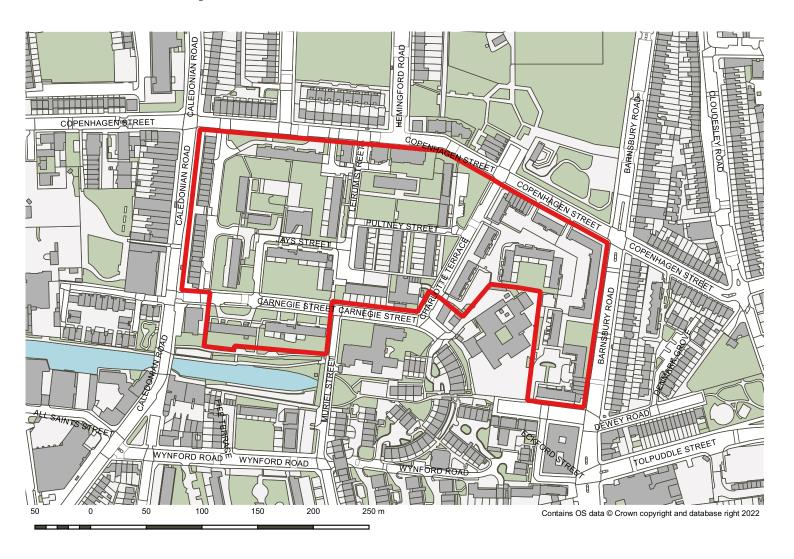
Main modification SA-MM-101

### **OIS26 York Way Estate**



Main modification SA-MM-113

### **OIS27 Barnsbury Estate**



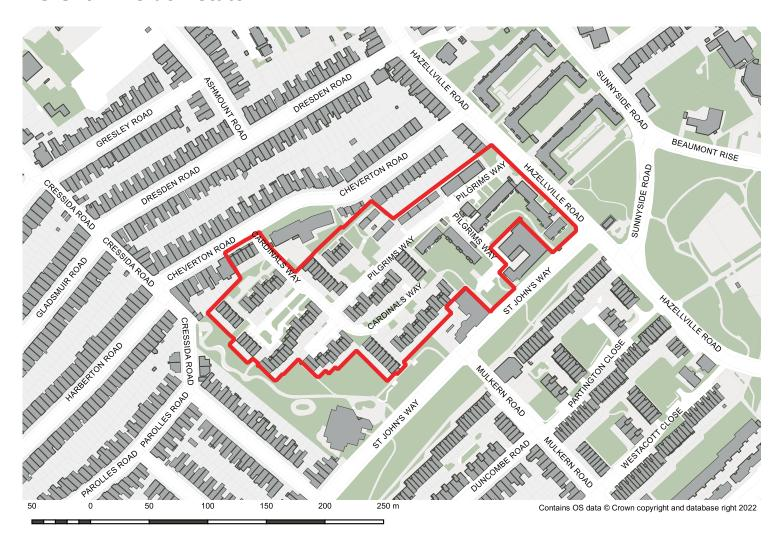
Main modification SA-MM-114

### **OIS28 Cluse Court Estate**



Main modification SA-MM-115

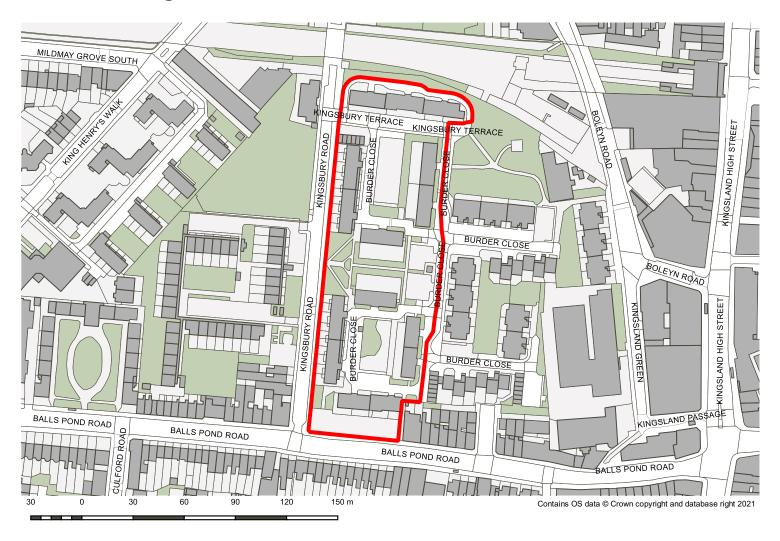
### **OIS29 Hillside Estate**



Main modification SA-MM-116

New site allocation added for effectiveness. Amended post hearing to remove Hillside Park.

### **OIS30 Kerridge Court Estate**



Main modification SA-MM-117

### **OIS31 Drakeley Court Estate and Aubert Court Estate**



Main modification SA-MM-118

VR1 Fayers Site, 202-228 York Way, Former Venus Printers, 22-23 Tileyard Road, 196-200 York Way (existing boundary)



VR1 Fayers Site, 202-228 York Way, Former Venus Printers, 196-200 York Way (proposed boundary)



Main modification SA-MM-18

22-23 Tileyard Road removed and allocated separately to reflect separate planning permissions for each part of the site. 22-23 Tileyard road is now VR5 (refer to main modification SA-MM-23).



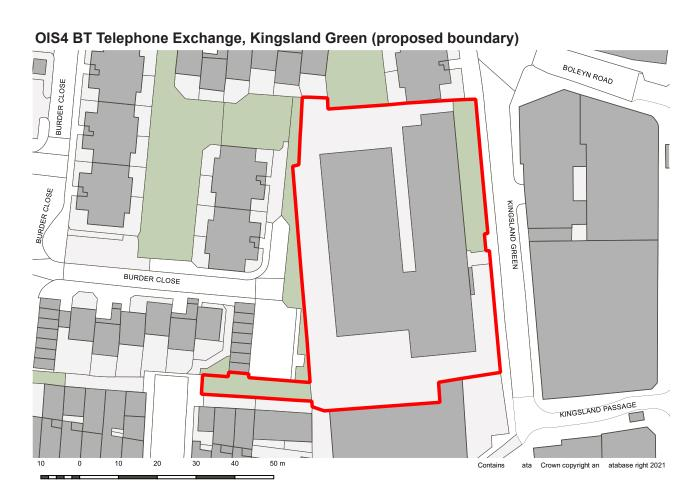
VR5 22-23 Tileyard Road and part of 226-228 York Way (proposed boundary)

#### Main modification SA-MM-22

The site was formerly part of VR1 but has been allocated separately to reflect separate planning permissions for each part of the site.

OIS4 1 Kingsland Passage and BT Telephone Exchange, Kingsland Green (existing boundary)





#### Main modification SA-MM-92

Planning permission for 1 Kingsland Passage has made comprehensive development of the site as originally envisaged by the allocation unlikely during the plan period. Site allocation updated to reflect removal of 1 Kingsland Passage.

### OIS13 Highbury Roundhouse Community Centre, 71 Ronalds Road (existing boundary)



GT3 71 Ronalds Road and land to rear of 10 and 12 Arvon Road (proposed boundary)



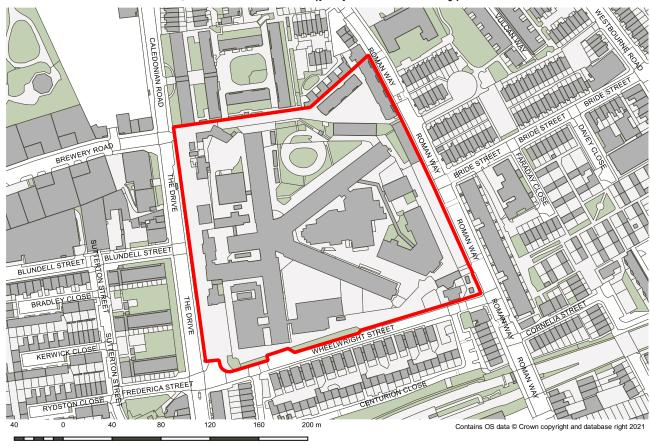
#### Main modification SA-MM-123

The community centre has been developed in line with planning permission P2013/0311/FUL on the rear portion of site allocation OIS13 Highbury Roundhouse Community Centre, 71 Ronald's Road. The allocation stated that residential development may be acceptable on the Ronald's Road frontage. Given the completion of the community centre the site boundary has been amended to remove the rear portion and extended to include a small portion of land to west. The amended allocation is proposed to meet the need for Gypsy and Traveller pitches identified in the Gypsy and Traveller Accommodation Assessment (2019) and set out in SDMP Policy H12. This site allocation was amended after the examination hearings.

#### OIS23 Pentonville Prison, Caledonian Road (existing boundary)



#### OIS23 Pentonville Prison, Caledonian Road (proposed boundary)



#### Main modification SA-MM-110

Site boundary amended to extend further west up to the boundary with Caledonian Road, for accuracy. The boundary is also amended to include the land to the northeast of the site at Wellington Mews because this forms part of the prison estate and is ancillary to the prison.

BC10 254-262 Old Street (east of roundabout) (existing boundary)



BC10 254-262 Old Street (east of roundabout) (proposed boundary)



#### Main modification BC-MM-26

Site boundary amended to accurately reflect that the Public House should not be included within the redevelopment proposals in line with Islington's protection of Public Houses policy.

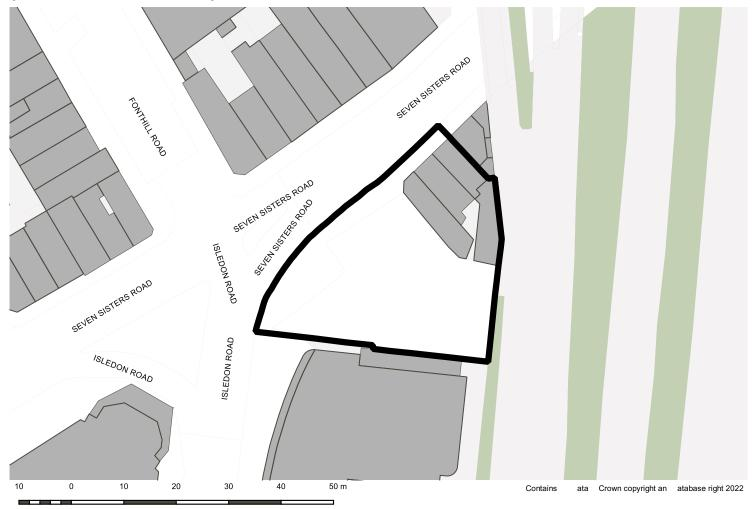
### OIS9 Ladbroke House, 62-66 Highbury Grove (allocation removed)



#### Main modification SA-MM-97

The extant planning permission has been completed and the allocation is no longer required.

# FP10 Former George Robey Public House, 240 Seven Sisters Road (allocation removed)



#### Main modification SA-MM-65

Development of this site has been completed, with a hotel opening on the site in early 2020. As such it is considered the allocation is no longer required.

### OIS12 202-210 Fairbridge Road (allocation removed)

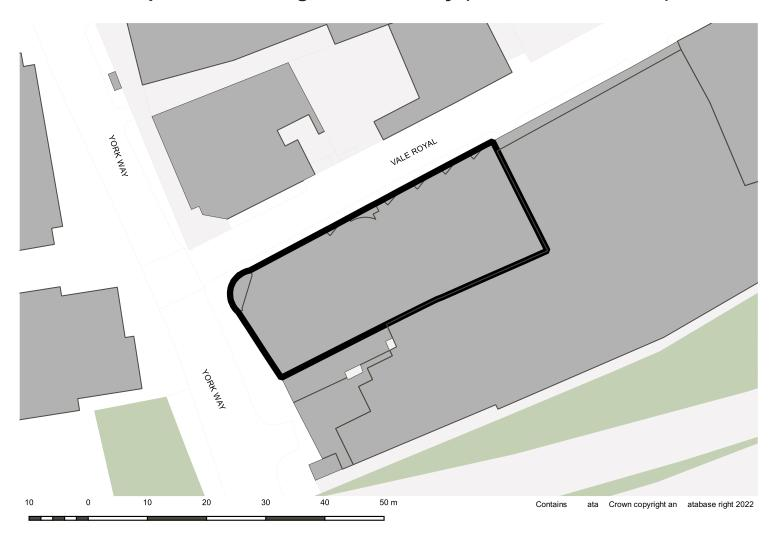


#### Main modification SA-MM-100

The extant planning permission has been completed and the allocation is no longer required.

This site allocation was removed post examination hearings.

### VR6 The Fitzpatrick Building, 188 York Way (allocation removed)



#### Main modification SA-MM-23

The extant planning permission has been completed and the allocation is no longer required.

Note: the numbering reference has been reassigned to 4 Brandon Road (formerly VR5).

This site allocation was removed post examination hearings.

### Site Allocations reference and name changes

Site name	Direction of Travel draft (Feb 2018) site reference	Regulation 18 draft (Nov 2018) site reference	Regulation 19 draft (Nov 2018) site reference (where changed from Regulation 18 draft)	Final version
Vorley Road/Archway Bus Station, N19	DOT1	ARCH1	No change	No change
4-10 Junction Road (buildings adjacent to Archway Underground Station), N19 5RQ	DOT2	ARCH2	No change	No change
Archway Central Methodist Hall, Archway Close, N19 3TD	DOT3	ARCH3	No change	No change
Whittington Hospital Ancillary Buildings, N19	DOT4	ARCH4	No change	No change
Archway Campus, Highgate Hill, N19	DOT5	ARCH5	No change	No change
Job Centre, 1 Elthorne Road, N19 4AL	DOT6	ARCH6	No change	No change
207A Junction Road, N19 5QA	DOT7	ARCH7	No change	GT1
Brookstone House, 4-6 Elthorne Road, N19 4AJ	DOT8	ARCH8	No change	ARCH7
724 Holloway Road, N19 3JD	DOT9	ARCH9	No change	ARCH8
Elthorne Estate, Archway, N19 4AG	DOT10	ARCH10	No change	ARCH9
City North Islington Trading Estate, Fonthill Road and 8-10 Goodwin Street, N4	DOT11	FP1	No change	No change
Morris Place/Wells Terrace (including Clifton House), N4 2AL	DOT12	FP2	No change	No change
Finsbury Park Station and Island, Seven Sisters Road, N4 2DH	DOT13	FP3	No change	No change
129-131 & 133 Fonthill Road & 13 Goodwin Street, N4	DOT14	FP4	No change	No change
Highbury Vale Police Station, 211 Blackstock Road, N5 2LL	DOT15	FP5	N/A – site removed as development on site is near completion	N/A
Cyma Service Station, 201A Seven Sisters Road, N4 3NG	DOT16	FP6	No change	No change
Holloway Police Station, 284 Hornsey Road, N7 7QY	DOT17	FP7	No change	No change
113-119 Fonthill Road, N4 3HH	DOT18	FP8	No change	No change
221-233 Seven Sisters Road, N4 2DA	DOT19	FP9	No change	No change
ormer George Robey Public House, 240 Seven isters Road, N4 2HX	DOT20	10	No change	N/A – site removed as development completed.

Site name	Direction of Travel draft (Feb 2018) site reference	Regulation 18 draft (Nov 2018) site reference	Regulation 19 draft (Nov 2018) site reference (where changed from Regulation 18 draft)	Final version
139-149 Fonthill Road, N4 3HF	DOT21	FP11	No change	FP10
179-199 Hornsey Road, N7 9RA	DOT22	FP12	No change	FP11
Tesco, 103-115 Stroud Green Road, N4 3PX	DOT23	FP13	No change	FP12
Andover Estate bounded by Durham Road, Moray Road, Andover Road, Hornsey Road, Newington Barrow Way and Seven Sisters Road, London N7	DOT24	FP14	No change	FP13
216-220 Seven Sisters Road, N4 3NX	DOT25	FP15	No change	FP14
1 Prah Road, N4 2RA	DOT26	FP16	FP5	No change
Morrison's supermarket and adjacent car park, 10 Hertslet Road, and 8-32 Seven Sisters Road, N7 6AG	DOT27	NH1	No change	No change
368-376 Holloway Road (Argos and adjoining shops), N7 6PN	DOT28	NH2	No change	No change
443-453 Holloway Road, N7 6LJ	DOT29	NH3	No change	No change
Territorial Army Centre, 65-69 Parkhurst Road, N7 0LP	DOT30	NH4	No change	No change
392A and 394 Camden Road, N7	DOT31	NH5	No change	No change
Ada Lewis House, 1 Dalmeny Avenue, N7 0LD	DOT32	NH6	N/A – site removed as development on site is near completion	No change
Holloway Prison, Parkhurst Road, N7 0NU	DOT33	NH7	No change	No change
457-463 Holloway Road, N7 6LJ	DOT34	NH8	No change	No change
Islington Arts Factory, Parkhurst Road, N7 0SF	DOT35	NH9	No change	No change
798-804 Holloway Road, N19 3JH	DOT36	ARCH12	No change	ARCH11
273 Camden Road, N7 0JN	DOT37	NH10	N/A – site removed as development on site is near completion	N/A
Mamma Roma, 377 Holloway Road, N7 0RN	DOT38	NH11	No change	No change
12, 16-18, 20-22 and 24 Highbury Corner, N5 1RA	DOT39	HC1	No change	No change
pring House, 6-38 Holloway Road, N7 8JL	DOT40		No change	No change

Site name	Direction of Travel draft (Feb 2018) site reference	Regulation 18 draft (Nov 2018) site reference	Regulation 19 draft (Nov 2018) site reference (where changed from Regulation 18 draft)	Final version
166-220 Holloway Road, N7	DOT41	NH13	No change	No change
236-250 Holloway Road, N7 6PP and 29 Hornsey Road, N7 7DD	DOT42	NH14	No change	No change
295 Holloway Road, N7 8HS	DOT43	N/A – site removed as development on site is near completion	N/A	N/A
45 Hornsey Road (including land and railway arches 1-21 to rear), N7 7DD and 252 Holloway Road, N7 6NE	DOT44	NH15	NH10	No change
11-13 Benwell Road, N7 7BL	DOT45	NH16	NH6	No change
Highbury and Islington Station, Holloway Road, N5 1RA	DOT46	HC3	No change	No change
Dixon Clark Court, Canonbury Road, N1 2UR	DOT47	HC4	No change	No change
65-70 White Lion Street, N1 9PP	DOT48	AUS1	N/A – site removed as development on site is near completion	N/A
Pride Court, 80-82 White Lion Street, N1 9PF	DOT49	AUS2	No change	No change
Electricity substation, 84-89 White Lion Street, N1 9PF	DOT50	AUS3	No change	No change
Land at 90-92 White Lion Street, N1 9PF	DOT51	AUS4	No change	No change
94 White Lion Street (BSG House), N1 9PF	DOT52	AUS5	No change	No change
Sainsbury's, 31-41 Liverpool Road, N1 0RW	DOT53	AUS6	No change	No change
1-7 Torrens Street, EC1V 1NQ	DOT54	AUS7	No change	No change
161-169 Essex Road, N1 2SN	DOT55	AUS8	No change	No change
10-14 White Lion Street, N1 9PD	DOT56	AUS9	No change	No change
1-9 White Lion Street, N1 9PD	DOT57	AUS10	No change	No change
Proposed Collins Theatre, 13-17 Islington Green, N1 2XN	DOT58	AUS11	No change	No change
Public Carriage Office, 15 Penton Street, N1 9PU	DOT59	AUS12	No change	No change
re, Parkfield Street, N1	DOT60	US13	No change	No change

Site name	Direction of Travel draft (Feb 2018) site reference	Regulation 18 draft (Nov 2018) site reference	Regulation 19 draft (Nov 2018) site reference (where changed from Regulation 18 draft)	Final version
46-52 Pentonville Road, N1 9HF	DOT61	AUS14	No change	No change
46 Essex Road, N1 8LN and 160-162 Packington Street, N1 7UG	DOT62	AUS15	N/A – site removed as development on site is near completion	No change
Angel Square, EC1V 1NY	DOT63	AUS16	No change	No change
Windsor Street Car Park, N1 8QF	DOT64	AUS17	AUS15	No change
Fayers Site, 202-228 York Way, Former Venus Printers, <del>22-23 Tileyard Road,</del> 196-200 York Way, N7 9AX	DOT65	VR1	No change	No change
230-238 York Way, N7 9AG	DOT66	VR2	No change	No change
Tileyard Studios, Tileyard Road, N7 9AH	DOT67	VR3	No change	No change
20 Tileyard Road, N7 9AH	DOT68	VR4	No change	No change
4 Brandon Road, N7 9AA	DOT69	VR5	No change	VR6
The Fitzpatrick Building, 188 York Way, N7 9AD	DOT70	VR6	No change	N/A – site removed as development completed.
43-53 Brewery Road, N7 9QH	DOT71	VR7	No change	No change
55-61 Brewery Road, N7 9QH	DOT72	VR8	No change	No change
Rebond House, 98-124 Brewery Road, N7 9BG	DOT73	VR9	No change	No change
King's Cross Triangle Site, bounded by York Way, East Coast Main Line & Channel Tunnel Rail Link, N1	DOT74	KC1	No change	No change
176-178 York Way, N1 0AZ; 57-65 Randell's Road, N1	DOT75	KC2	No change	No change
Regents Wharf, 10, 12, 14, 16 and 18 All Saints Street, N1	DOT76	KC3	No change	No change
Pentonville Prison, Caledonian Road, N7 8TT	DOT77	OIS24	No change	No change
Leroy House, 436 Essex Road, N1 3QP	DOT135	OIS1	No change	No change
The Ivories, 6-8 Northampton Street, N1 2HY	DOT136	OIS2	No change	No change
Belgravia Workshops, 157-163 Marlborough Road, N19 4NF	DOT137	OIS3	No change	No change
ingsland Passage and tT he BT Telephone xchange, Kingsland Green	DOT138	IS4	No change	No change

Site name	Direction of Travel draft (Feb 2018) site reference	Regulation 18 draft (Nov 2018) site reference	Regulation 19 draft (Nov 2018) site reference (where changed from Regulation 18 draft)	Final version
Bush Industrial Estate, Station Road, N19 5UN	DOT139	OIS5	No change	No change
Site of Harvist Under Fives, 100 Hornsey Road, N7 7NG	DOT140	OIS6	No change	No change
Highbury Delivery Office, 2 Hamilton Lane, N5 1SW	DOT141	OIS7	No change	No change
Legard Works, 17a Legard Road, N5 1DE	DOT142	OIS8	No change	No change
Ladbroke House, 62-66 Highbury Grove, N5 2AD	DOT143	OIS9	No change	N/A – site removed as development completed.
500-502 Hornsey Road and Grenville Works, 2A Grenville Road, N19 4EH	DOT144	OIS10	No change	No change
Park View Estate, Collins Road, N5	DOT145	OIS11	No change	No change
202-210 Fairbridge Road, N19 3HT	DOT146	OIS12	No change	N/A – site removed as development completed.
Highbury Roundhouse Community Centre, 71 Ronald's Road, N5 1XB	DOT147	OIS13	No change	N/A – site removed as development completed
17-23 Beaumont Rise, N19 3AA	DOT148	OIS14	No change	OIS13
Athenaeum Court, 94 Highbury New Park, N5 2DN	DOT149	OIS15	No change	OIS14
Harvist Estate Car Park, N7 7NJ	DOT150	OIS16	No change	OIS15
Hathersage and Besant Courts, Newington Green, N1 4RF	DOT151	OIS17	No change	OIS16
Wedmore Estate Car Park, N19 4NU	DOT152	OIS18	No change	OIS17
Charles Simmons House, 3 Margery Street, WC1X 0HP	DOT108	OIS25	No change	OIS18
Amwell Street Water Pumping Station, EC1R	DOT126	OIS26	No change	OIS19
2 Holloway Road, N7 8JL and 4 Highbury Crescent, London, N5 1RN	N/A – site added at Regulation 18 draft (November 2018)	HC5	No change	No change
acent to 40-44 Holloway Road, N7 8JL	N/A – site added at Regulation 18 draft (November 2018)		No change	No change

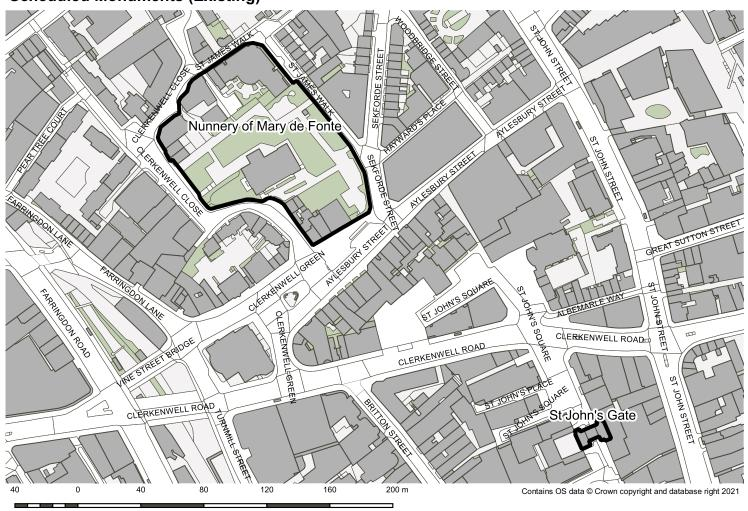
Site name	Direction of Travel draft (Feb 2018) site reference	Regulation 18 draft (Nov 2018) site reference	Regulation 19 draft (Nov 2018) site reference (where changed from Regulation 18 draft)	Final version
Former York Road Station, 172-174 York Way	N/A – site added at Regulation 18 draft (November 2018)	KC4	No change	No change
Belle Isle Frontage, land on the east side of York Way	N/A – site added at Regulation 18 draft (November 2018)	KC5	No change	No change
8 All Saints Street, N1 9RJ	N/A – site added at Regulation 18 draft (November 2018)	KC6	No change	No change
All Saints Triangle, Caledonian Rd, N1 9RR	N/A – site added at Regulation 18 draft (November 2018)	KC7	No change	No change
Bemerton Estate South	N/A – site added after Regulation 19	N/A – site added after Regulation 19	N/A – site added after Regulation 19	KC8
Dwell House, 619-639 Holloway Road, N19 5SS	N/A – site added at Regulation 18 draft (November 2018)	ARCH11	No change	ARCH10
379-391 Camden Road and 341-345 Holloway Road	N/A – site added at Regulation 18 draft (November 2018)	NH12	No change	No change
25-27 Horsell Road, N5 1XL	N/A – site added at Regulation 18 draft (November 2018)	OIS19	No change	No change
Vernon Square, Penton Rise, WC1X 9EW	N/A – site added at Regulation 18 draft (November 2018)	OIS20	No change	OIS19
Former railway sidings adjacent to and potentially including Caledonian Road Station	N/A – site added at Regulation 18 draft (November 2018)	OIS21	No change	OIS20
114 Balls Pond Road and 1 King Henry's Walk, N1 4NL	N/A – site added at Regulation 18 draft (November 2018)	OIS22	No change	OIS21
wther Road, N7 8US	N/A – site added at Regulation 18 draft (November 2018)	IS23	No change	OIS22

Site name	Direction of Travel draft (Feb 2018) site reference	Regulation 18 draft (Nov 2018) site reference	Regulation 19 draft (Nov 2018) site reference (where changed from Regulation 18 draft)	Final version
34 Brandon Road, London N7 9AA	N/A – site added at Regulation 18 draft (November 2018)	VR10	No change	No change
22-23 Tileyard Road and part of 226-228 York Way, London N7	Part of VR1	Part of VR1	Part of VR1	VR5
Royal Bank of Scotland, 40-42 Islington High Street, N1 8EQ	N/A – site added at Regulation 18 draft (November 2018)	AUS18	AUS1	No change
Highbury Quadrant Congregational Church	N/A – site added after Regulation 19	N/A – site added after Regulation 19	N/A – site added after Regulation 19	OIS9
New Orleans Estate	N/A – site added after Regulation 19	N/A – site added after Regulation 19	N/A – site added after Regulation 19	OIS12
York Way Estate	N/A – site added after Regulation 19	N/A – site added after Regulation 19	N/A – site added after Regulation 19	OIS26
Barnsbury Estate	N/A – site added after Regulation 19	N/A – site added after Regulation 19	N/A – site added after Regulation 19	OIS27
Cluse Court Estate	N/A – site added after Regulation 19	N/A – site added after Regulation 19	N/A – site added after Regulation 19	OIS28
Hillside Estate	N/A – site added after Regulation 19	N/A – site added after Regulation 19	N/A – site added after Regulation 19	OIS29
Kerridge Court Estate	N/A – site added after Regulation 19	N/A – site added after Regulation 19	N/A – site added after Regulation 19	OIS30
Drakeley Court Estate and Aubert Court Estate	N/A – site added after Regulation 19	N/A – site added after Regulation 19	N/A – site added after Regulation 19	OIS31
154 Junction Road	N/A – site added during examination	N/A – site added during examination	N/A – site added during examination	GT2
nalds Road, N5 1XB and land to rear of d 12 Arvon Road	N/A – site added during examination	/A - site added ing examination	N/A – site added during examination	GT3

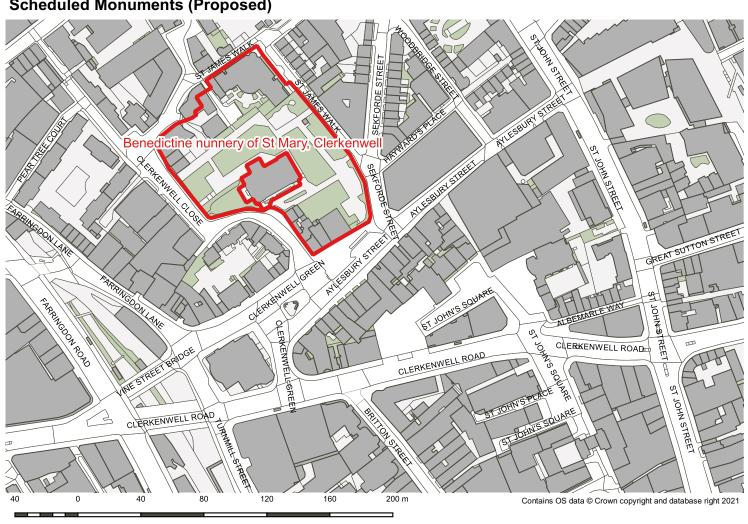
#### 4. Scheduled Monuments

- 4.1 St John's Gate was de-scheduled from being a scheduled monument, but remains a Grade I listed building. This change is being made in response to Historic England Regulation 19 comments, and to update to reflect current heritage status of sites. The changes comprises:
  - · Removal of St. John's Gate as a scheduled monument
  - The designation for the scheduled monument for the Nunnery of St. Mary de Fonte has been amended to exclude Saint James's Church, the designation is now called the Benedictine nunnery of St Mary, Clerkenwell to match the Historic England entry reference 1002003.
- 4.2 Refer to main modification SDMM70 in the Strategic and Development Policies modifications.

#### **Scheduled Monuments (Existing)**



#### **Scheduled Monuments (Proposed)**



### 5. Waste site

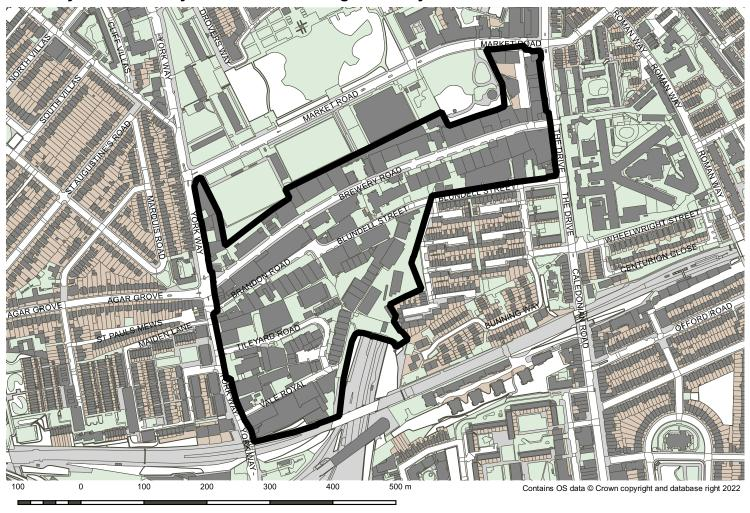
- 5.1 The Hornsey Street Waste, Reuse and Recycling Centre will be shown on the Policies Map as a protected waste site in accordance with the North London Waste Plan.
- 5.2 Refer to modification SDMM74 in the Strategic and Development Policies main modifications.

# Waste Site: Islington Resue and Recycling Centre STOCK ORCHARD CRESCENT HORNSEY STREET 00 CALEDONIAN ROAD NORTH ROAD CALEDONIAN ROAD GEORGE SROPO COTTAGE ROAD CALEDONIAN ROAD 60 20 100 m Contains OS data © Crown copyright and database right 2021

### 6. Vale Royal and Brewery Road LSIS

- Boundary to the Vale Royal and Brewery Road LSIS updated for effectiveness taking exclude residential sites at the edge of the area as set out in note LBI18.
- Refer to modification SDMP09 in the Strategic and Development Policies main modifications.

### Vale Royal and Brewery Road LSIS - Existing boundary





### 7. Cultural Quarters

The Archway Cultural Quarter designation is proposed to be removed as reflected in the Strategic and Development Management Policies Schedule of Main Modifications (refer to modification SDMP51 in Examination Library document reference INS14).





