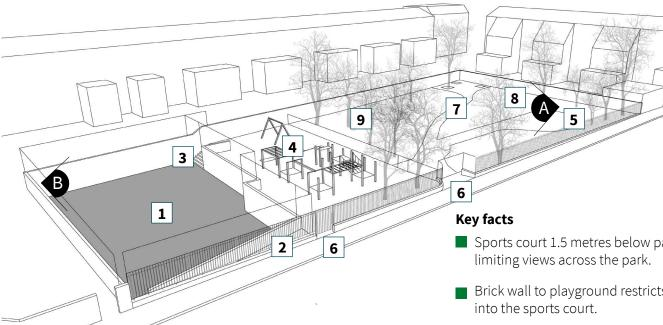
## The existing park



- Sunken Sports Court
- Steep Ramp (not accessible) 2
- 3 Steps
- 4 Play area
- Seating

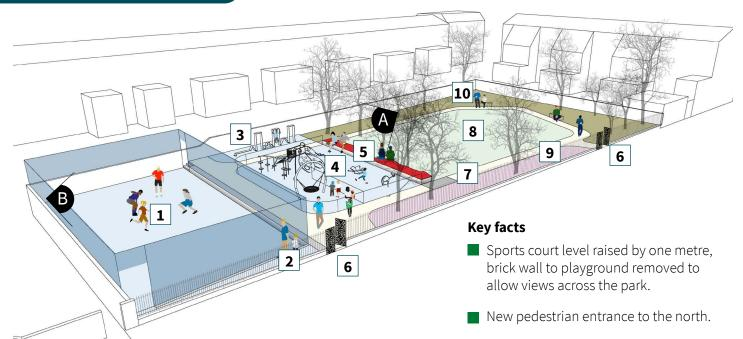
- Entrance gates
- Footpath 7
- 8 Lawn
- Planting

- Sports court 1.5 metres below park level,
- Brick wall to playground restricts views
- Steep ramp access makes it difficult for many people to get into the sports court.
- The planting makes it difficult to see across the park.
- Play equipment.
- Footpaths lead to dead-ends.





## Proposals: **Option 1**



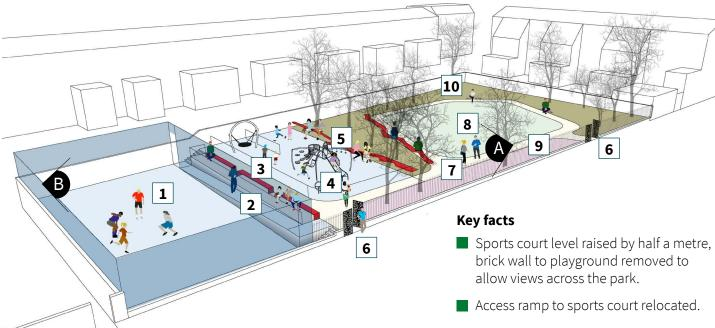
- **1** Sports Court
- **2** Accessible ramp
- **3** Outdoor gym
- 4 Play area for under 7s
- **5** Seating

- **6** Entrance gates
- **7** Footpath
- 8 Lawn
- **9** Planting
- **10** Area for plants and wildlife
- Footpath layout provides a walking route around the park.
- Playground retained in current location.
- Outdoor gym.
- New planting to park boundaries to allow views across the park.





## Proposals: **Option 2**



- 1 Sports Court
- **2** Accessible ramp
- **3** Spectator seating
- 4 Play area for under 7s
- **5** Seating

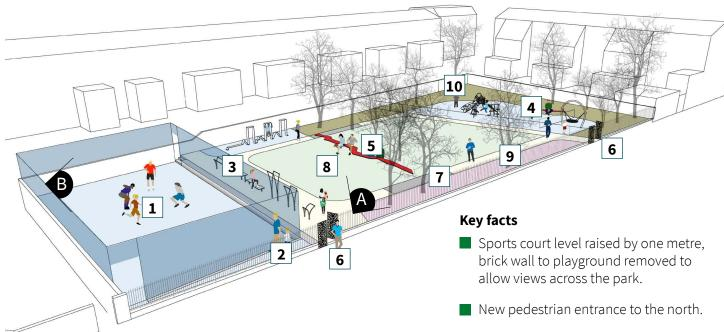
- **6** Entrance gates
- **7** Footpath
- 8 Lawn
- **9** Planting
- **10** Area for plants and wildlife

- New pedestrian entrance to the north.
- Footpath layout provides a walking route around the lawn.
- Playground retained in current location.
- New planting to park boundaries to allow views across the park.





## Proposals: Option 3



- 1 Sports Court
- **2** Accessible ramp
- **3** Outdoor gym
- 4 Play area for under 7s
- **5** Seating

- **6** Entrance gates
- **7** Footpath
- 8 Lawn
- **9** Planting
- 10 Area for plants and wildlife
- Footpath layout provides a walking route around the park.
- Playground relocated to the north.
- Outdoor gym.
- New planting to park boundaries to allow views across the park.



