

## **London Borough of Islington**

### **Traffic Management Order**

#### 2022/118

The Islington (Free Parking Places, Loading Places and Waiting, Loading and Stopping Restrictions) (Amendment No. 2) Order 2022

Made on ... 15 July 2022 Coming into operation on ... 22 July 2022

The Council of the London Borough of Islington, after consulting with the Commissioner of Police of the Metropolis, in exercise of the powers conferred by Sections 9, 10 and 124 of and Part IV of Schedule 9 to the Road Traffic Regulation Act 1984(a) as amended by section 8 of and Part 1 of Schedule 5 to the Local Government Act 1985(b), and of all other powers thereunto enabling hereby make the following Order:-

#### Citation and commencement

1. This Order may be cited as The Islington (Free Parking Places, Loading Places and Waiting, Loading and Stopping Restrictions) (Amendment No. 2) Order 2022 and shall come into force on the 22<sup>nd</sup> of July 2022.

#### Interpretation

2. (1) In this Order:

"Council" means the Council of the London Borough of Islington;

"map schedule legend" means the map schedule legend attached to the Order of 2022 which, when used in conjunction with a map tile, identifies the specific type of parking place or loading place designated by or waiting restriction or loading restriction provided by this Order and the specific type of parking place and loading place designated by or waiting, loading or stopping restriction provided by the Order of 2022 and, where specified, certain of their governing provisions;

"map tile" means an individual map with a specific tile reference, being part of the map based schedule attached to this Order;

(a) 1984 c.27; (b) 1985 c.51

"map based schedule" means the collection of map tiles attached to and to be read in conjunction with this Order and listed in Schedule 1 to this Order which depicts the parking places designated by and the waiting restrictions and loading restrictions provided by this Order and the parking places and loading places designated by and waiting restrictions, loading restrictions and stopping restrictions provided by the Order of 2016 and, in conjunction with either the map schedule legend or a map tile label, or both, identifies the type of each particular parking place or loading place or length of waiting restrictions, loading restrictions or stopping restrictions, and, where specified, certain of their governing provisions:

Provided that the Council does not accept responsibility for any inaccuracies contained in the Ordnance Survey data relied upon to create the map based schedule and where a parking place, loading place or length of waiting restrictions, loading restrictions or stopping restrictions is depicted in the map based schedule, that parking place, loading place or length of waiting restrictions, loading restrictions or stopping restrictions will continue to apply irrespective of any subsequent changes that have been made to the underlying Ordnance Survey data;

"the Order of 2022" means The Islington (Free Parking Places, Loading Places and Waiting, Loading and Stopping Restrictions) (Consolidation) Order 2022(c1).

- (2) Any reference in this Order to any enactment shall be construed as a reference to that enactment as amended, applied, consolidated, re-enacted by or as having effect by virtue of any subsequent enactment.
- (3) Unless the context otherwise requires, any expression used in this Order which is also used in the Order of 2022 shall have the same meaning as in that Order.

#### Substitution of map tiles and amendments of the Order of 2022

- 3. Whilst this Order continues in force and without prejudice to the validity of anything done or to any liability incurred in respect of any act or omission before the coming into operation of this Order, the Order of 2022 shall have effect as though:
  - (1) in respect of any map tile attached to that Order and specified in column 1 of Schedule 1 to this Order, there were substituted by the map tile attached to this Order in Schedule 2 and specified in relation thereto in column 2 of Schedule 1 to this Order.

#### Placing of traffic signs, etc.

- 4. The Council shall:
  - (a) place and maintain traffic signs indicating the limits of each waiting restriction imposed by this Order; and
  - (b) carry out such other work as is reasonably required for the purposes of the satisfactory operation of a length of each waiting restriction.

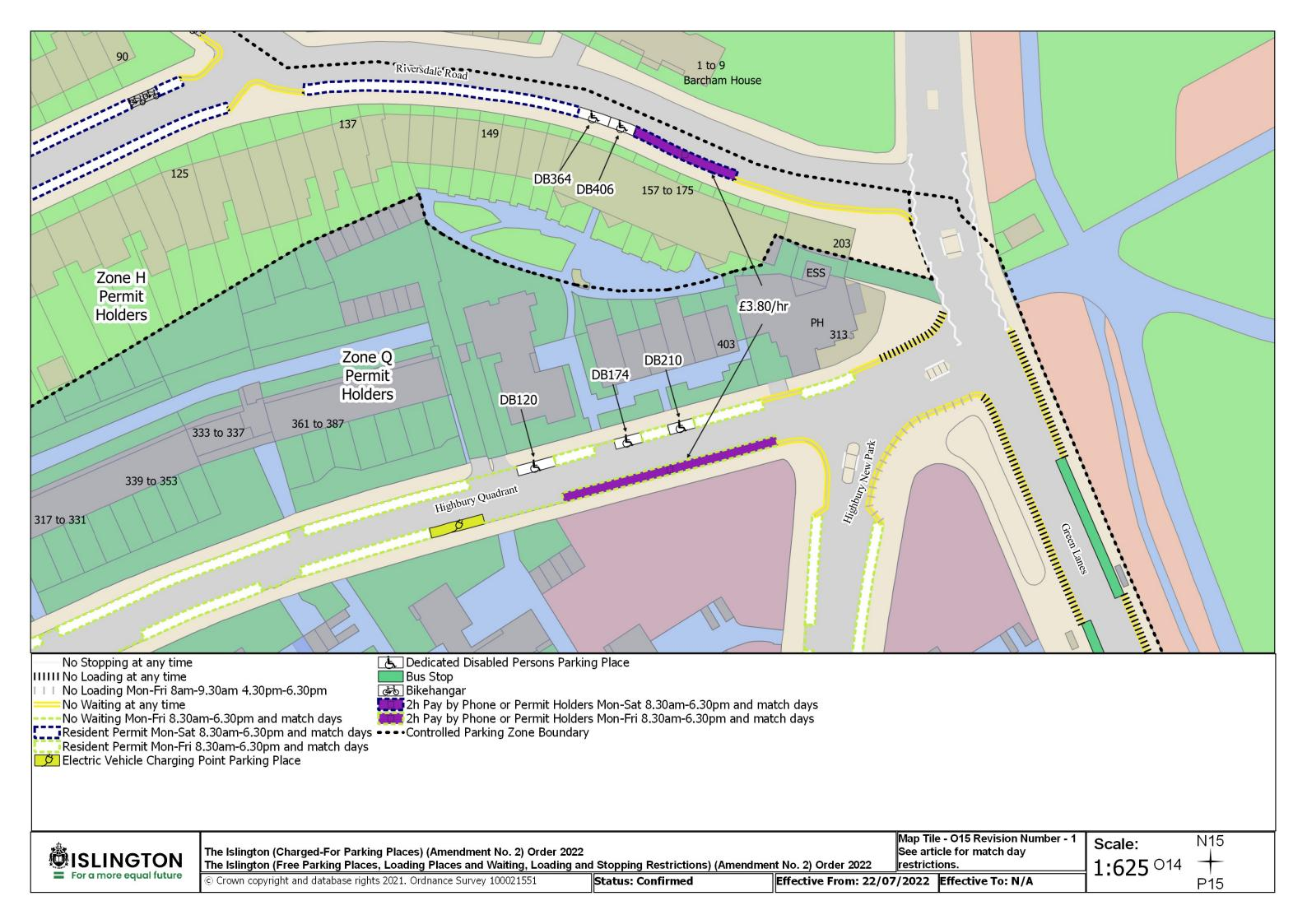
<sup>(</sup>c) LBI 2022/111

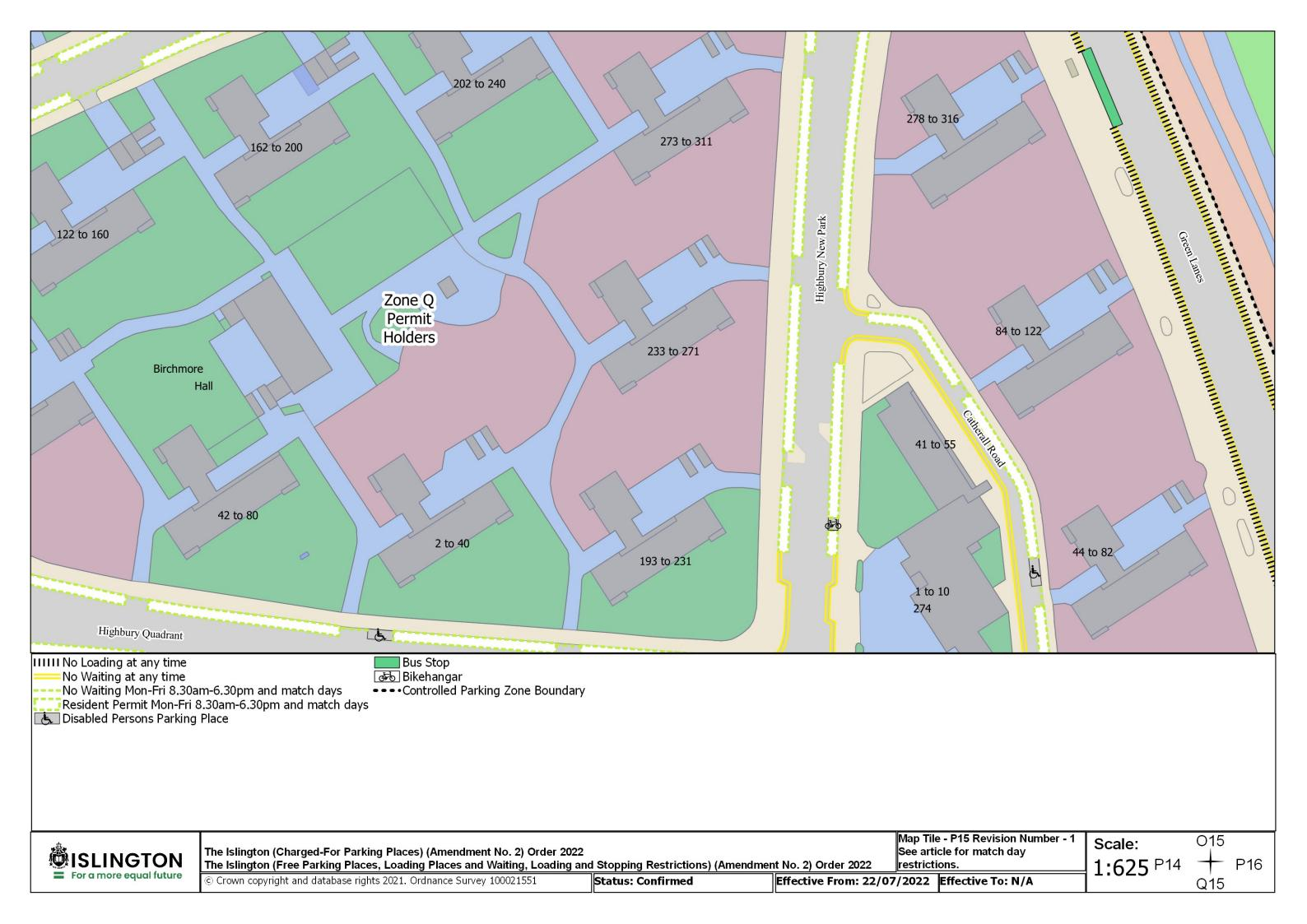
Dated this 15th day of July 2022
Tony Ralph Director of Environment & Commercial Operations
Zanastan an Zanastan an Zanastan a Parastan an Zanastan an Zanasta
118/3
1 10/0

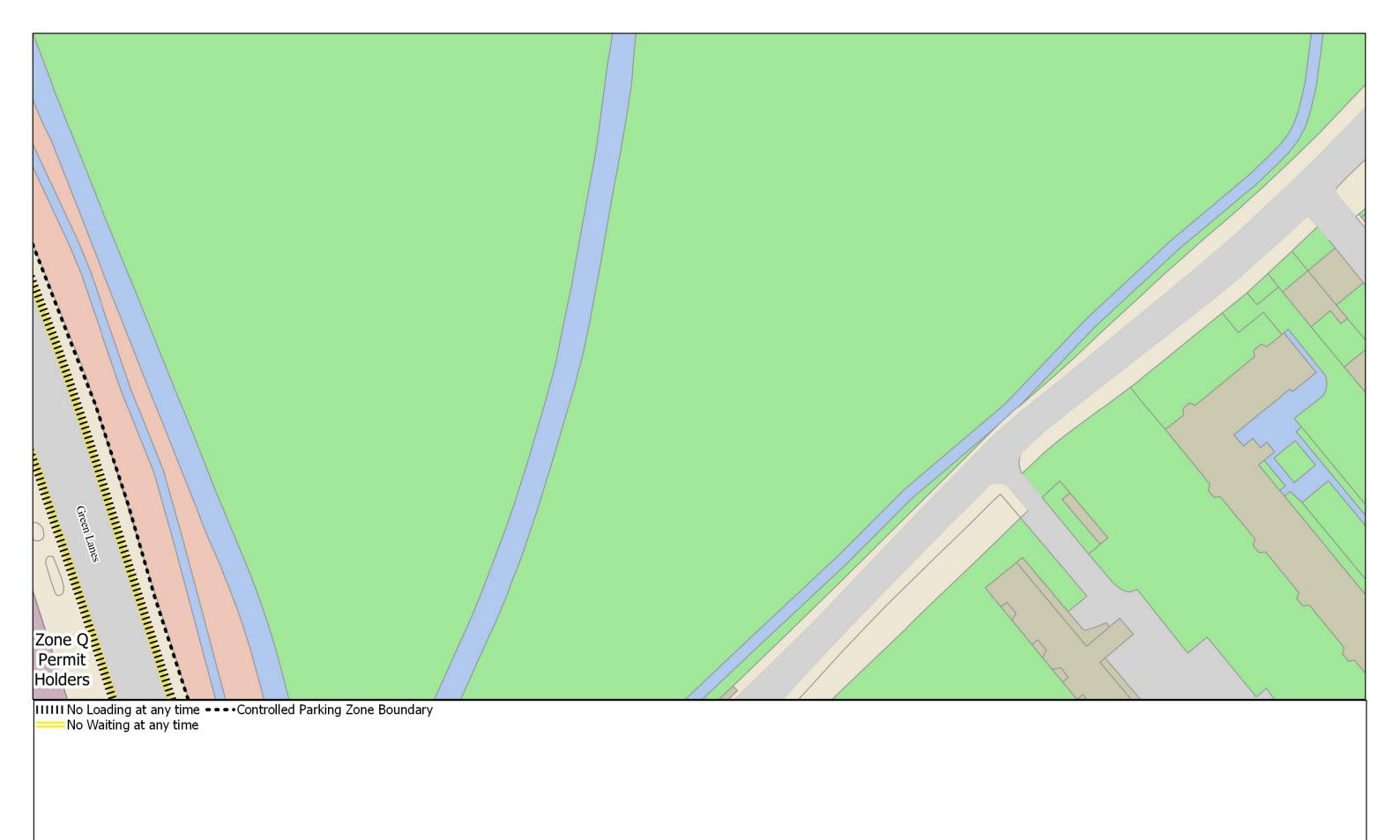
# SCHEDULE 1 – see Article 3(1)

Map tile attached to the Order of 2022 (1)	Map tile attached to this order (2)	Effective date (3)
Map Tile O15 Revision No. 0	Map Tile O15 Revision No. 1	22/07/2022
Map Tile P15 Revision No. 0	Map Tile P15 Revision No. 1	22/07/2022
Map Tile P16 Revision No. 0	Map Tile P16 Revision No. 1	22/07/2022
Map Tile Q16 Revision No. 0	Map Tile Q16 Revision No. 1	22/07/2022
Map Tile R16 Revision No. 0	Map Tile R16 Revision No. 1	22/07/2022

SCHEDULE 2 – Substituted map t	tiles (See Article 3(1) and Schedule 1)	
	118/5	







ISLINGTON For a more equal future

The Islington (Charged-For Parking Places) (Amendment No. 2) Order 2022 The Islington (Free Parking Places, Loading Places and Waiting, Loading and Stopping Restrictions) (Amendment No. 2) Order 2022

Status: Confirmed

Map Tile - P16 Revision Number - 1 See article for match day restrictions.

Scale:

1:625 P15 Q16

© Crown copyright and database rights 2021. Ordnance Survey 100021551

Effective From: 22/07/2022 Effective To: N/A

