Islington Local Plan Site allocations September 2019



 $(\mathbf{\hat{e}})$

0



Islington Council Local Plan: Site Allocations - Regulation 19 draft, September 2019

> For more information about this document, please contact: Islington Planning Policy Team Telephone: 020 7527 2720/6799 Email: planningpolicy@islington.gov.uk

1	Introduction	1
	Site selection process	2
	The sites	3
	Policy SA1: Delivering development priorities	5
	Strategic and non-strategic site allocations	5
	Site capacity assumptions	. 11
2	King's Cross and Pentonville Road	. 14
	KC1: King's Cross Triangle Site	. 16
	KC2: 176-178 York Way & 57-65 Randell's Road	. 18
	KC3: Regents Wharf, 10, 12, 14, 16 and 18 All Saints Street	. 20
	KC4: Former York Road Station	. 22
	KC5: Belle Isle Frontage, land on the east side of York Way	. 23
	KC6: 8 All Saints Street	. 25
	KC7: All Saints Triangle, Caledonian Road	. 27
3	Vale Royal/Brewery Road Locally Significant Industrial Site	. 28
	VR1: Fayers Site, 202-228 York Way, 22-23 Tileyard Road, 196-200 York Way	. 30
	VR2: 230-238 York Way	. 32
	VR3: Tileyard Studios, Tileyard Road	. 33
	VR4: 20 Tileyard Road	. 34
	VR5: 4 Brandon Road	. 35
	VR6: The Fitzpatrick Building, 188 York Way	. 36
	VR7: 43-53 Brewery Road	. 38
	VR8: 55-61 Brewery Road	. 39
	VR9: Rebond House, 98-124 Brewery Road	. 40
	VR10: 34 Brandon Road	. 41
4	Angel and Upper Street	. 42
	AUS1: Royal Bank of Scotland, Regents House, 40-42 Islington High Street	. 44
	AUS2: Pride Court, 80-82 White Lion Street	. 46
	AUS3: Electricity substation, 84-89 White Lion Street	. 48
	AUS4: Land at 90-92 White Lion Street	. 50
	AUS5: 94 White Lion Street (BSG House)	. 52
	AUS6: Sainsbury's, 31-41 Liverpool Road	. 54
	AUS7: 1-7 Torrens Street	. 56
	AUS8: 161-169 Essex Road	. 58
	AUS9: 10-14 White Lion Street	. 59
	AUS10: 1-9 White Lion Street	. 61
	AUS11: Proposed Collins Theatre, 13-17 Islington Green	. 63
	AUS12: Public Carriage Office, 15 Penton Street	. 64
	AUS13: N1 Centre, Parkfield Street	. 65

	AUS14: 46-52 Pentonville Road	67
	AUS15: Windsor Street Car Park	69
	AUS16: Angel Square	70
5	Nag's Head and Holloway	72
	NH1: Morrison's supermarket and adjacent car park, 10 Hertslet Road, and 8-32 Sever Sisters Road	
	NH2: 368-376 Holloway Road	76
	NH3: 443-453 Holloway Road	78
	NH4: Territorial Army Centre, 65-69 Parkhurst Road	79
	NH5: 392A Camden Road and 1 Hillmarton Road, N7 and 394 Camden Road	80
	NH6: 11-13 Benwell Road	82
	NH7: Holloway Prison, Parkhurst Road	83
	NH8: 457-463 Holloway Road	85
	NH9: Islington Arts Factory, 2 and 2a Parkhurst Road	86
	NH10: 45 Hornsey Road and 252 Holloway Road	88
	NH11: Mamma Roma, 377 Holloway Road	90
	NH12: 379-391 Camden Road and 341-345 Holloway Road	91
	NH13: 166-220 Holloway Road	93
	NH14: 236-250 Holloway Road and 29 Hornsey Road	94
6	Finsbury Park	95
	FP1: City North Islington Trading Estate, Fonthill Road and 8-10 Goodwin Street	97
	FP2: Morris Place/Wells Terrace (including Clifton House)	99
	FP3: Finsbury Park Station and Island, Seven Sisters Road	101
	FP4: 129-131 & 133 Fonthill Road & 13 Goodwin Street	
	FP5: 1 Prah Road	
	FP6: Cyma Service Station, 201A Seven Sisters Road	106
	FP7: Holloway Police Station, 284 Hornsey Road	107
	FP8: 113-119 Fonthill Road	108
	FP9: 221-233 Seven Sisters Road	
	FP10: Former George Robey Public House, 240 Seven Sisters Road	
	FP11: 139-149 Fonthill Road	
	FP12: 179-199 Hornsey Road	114
	FP13: Tesco, 103-115 Stroud Green Road	
	FP14: Andover Estate	
	FP15: 216-220 Seven Sisters Road	
7		
	ARCH1: Vorley Road/Archway Bus Station	
	ARCH2: 4-10 Junction Road	
	ARCH3: Archway Central Methodist Hall, Archway Close	
	ARCH4: Whittington Hospital Ancillary Buildings	126

ARCH5: Archway Campus, Highgate Hill	. 127
ARCH6: Job Centre, 1 Elthorne Road	. 128
ARCH7: 207A Junction Road	. 129
ARCH8: Brookstone House, 4-6 Elthorne Road	. 130
ARCH9: 724 Holloway Road	. 131
ARCH10: Elthorne Estate, Archway	. 132
ARCH11: Dwell House, 619-639 Holloway Road	. 133
ARCH12: 798-804 Holloway Road	. 134
Highbury Corner and Lower Holloway	. 135
HC1: 10, 12, 16-18, 20-22 and 24 Highbury Corner	. 137
HC2: Spring House, 6-38 Holloway Road	. 139
HC3: Highbury and Islington Station, Holloway Road	. 140
HC4: Dixon Clark Court, Canonbury Road	. 142
HC5: 2 Holloway Road and 4 Highbury Crescent	. 143
HC6: Land adjacent to 40-44 Holloway Road	. 145
Other important sites	. 146
OIS1: Leroy House, 436 Essex Road	. 149
OIS2: The Ivories, 6-8 Northampton Street	. 150
OIS3: Belgravia Workshops, 157-163 Marlborough Road	. 151
OIS4: 1 Kingsland Passage and the BT Telephone Exchange, Kingsland Green	. 152
OIS5: Bush Industrial Estate, Station Road	. 154
OIS6: Site of Harvist Under Fives, 100 Hornsey Road	. 155
OIS7: Highbury Delivery Office, 2 Hamilton Lane	. 156
OIS8: Legard Works, 17a Legard Road	. 157
OIS9: Ladbroke House, 62-66 Highbury Grove	. 158
OIS10: 500-502 Hornsey Road and Grenville Works, 2A Grenville Road	. 159
OIS11: Park View Estate, Collins Road	. 160
OIS12: 202-210 Fairbridge Road	. 161
OIS13: Highbury Roundhouse Community Centre, 71 Ronald's Road	. 162
OIS14: 17-23 Beaumont Rise	. 163
OIS15: Athenaeum Court, 94 Highbury New Park	. 164
OIS16: Harvist Estate Car Park	. 165
OIS17: Hathersage and Besant Courts, Newington Green	. 166
OIS18: Wedmore Estate Car Park	. 167
OIS19: 25-27 Horsell Road	. 168
OIS20: Vernon Square, Penton Rise	. 169
OIS21: Former railway sidings adjacent to Caledonian Road Station	. 170
OIS22: 114 Balls Pond Road and 1 King Henry's Walk	. 172
OIS23: 1 Lowther Road	. 173
	ARCH6: Job Centre, 1 Elthorne Road

OIS24: Pentonville Prison, Caledonian Road	174
OIS25: Charles Simmons House, 3 Margery Street	175
OIS26: Amwell Street Water Pumping Station	176
10 Monitoring	177
11 Appendices	178
Appendix 1: Policies superseded by Local Plan – Site Allocations DPD	178
Appendix 2: Glossary and abbreviations	181
Appendix 3: Change in Site Allocation references from previous drafts	197

1 Introduction

- 1.1. As specified in the Town and Country Planning (Local Planning) (England) Regulations 2012, a site allocation policy is 'a policy which allocates a site for a particular use or development'. Site specific policies are set out for land and buildings on sites which are likely to be subject to development proposals during the lifetime of the plan, to secure specific land uses, meet identified development needs and/or ensure the infrastructure required to support growth is in place.
- 1.2. The Site Allocations Development Plan Document (DPD) is a key document within Islington's Local Plan. The Local Plan, including this document, covers the period 2020/21 to 2035/36 ("the plan period").



Figure 1.1: Islington Planning Framework

- 1.3. This document does not list every potential development site in the borough, but focuses on sites which can contribute to meeting development needs, including larger sites which will deliver significant amounts of development such as housing or employment space. Sites are also included where there is a need to support specific Local Plan objectives, such as the provision of community facilities or open space.
- 1.4. Sites are identified for a variety of uses, including housing, employment, leisure, community facilities and open space, to meet local need, as well as national and regional policy. As well as setting out the most appropriate uses for sites, site allocations also site-specific constraints and development considerations where relevant.

- 1.5. The Local Plan¹ identifies a number of spatial strategies for areas where growth and change is expected to occur over the plan period. These Spatial Strategy areas are:
 - Bunhill and Clerkenwell
 - King's Cross and Pentonville Road
 - Vale Royal/Brewery Road Locally Significant Industrial Site
 - Angel and Upper Street
 - Nag's Head and Holloway
 - Finsbury Park
 - Archway
 - Highbury Corner and Lower Holloway
- 1.6. The sites in this document are organised by these locations, with a further chapter of other important sites which fall outside these areas. Sites in Bunhill and Clerkenwell are identified in the Bunhill and Clerkenwell Area Action Plan (AAP), which provides various policies to manage the amount of growth and change expected in the south of the borough. It is therefore considered the best place to identify site allocations within this area.

Site selection process

- 1.7. The previous iteration of the Site Allocations DPD was adopted in 2013. A number of the sites in this document have already been delivered, therefore they have now been removed. Additional sites have been included in this document, informed by a variety of sources including:
 - 'Call for Sites' exercises undertaken during the plan preparation period, which invited landowners/developers to put forward sites;
 - the Strategic Housing Land Availability Assessment (SHLAA) 2017 carried out in conjunction with the Greater London Authority (GLA);
 - planning briefs and guidance; and
 - planning applications and pre-applications.
- 1.8. Not all of the sites identified or put forward were selected for inclusion in this document. Sites are selected depending on:
 - their ability to help deliver priorities set out in the Spatial Strategy area policies;
 - their size generally only major sites are allocated;
 - their ability to provide uses that will meet local needs or help to implement national, regional or local planning objectives; and/or
 - their potential or appropriateness for development, for example, the extent of planning constraints such as listed buildings or protected views.
- 1.9. Although some sites in the Spatial Strategy areas are relatively insignificant on their own, they have been included due to their potential to deliver cumulative benefits alongside delivery of the other sites in the area.

¹ Policies SP1 to SP8 of the Local Plan – Strategic and Development Management Policies; and policies BC3 to BC8 of the Bunhill and Clerkenwell Area Action Plan set out policies for various areas across the borough.

- 1.10. For each site, a broad timescale has been identified for when development on the site is likely to come forward. This is based on the Council's judgement and has been informed by, inter alia:
 - current or recently expired planning permissions on the site;
 - engagement with landowners/developers during the preparation of this document, or through the planning application process; and/or
 - the size and complexity of the scheme large schemes in fragmented ownership with complex site constraints will normally take longer to bring forward due to the greater number of issues that need to be addressed.
- 1.11. Based on these factors an assumption has been made as to when development is likely to take place, using three five-year categories which cover the plan period: Years 1-5 (2021/22-25/26), Years 6-10 (2026/27-2030/31) and Years 11-15 (2031/32-2035/36).
- 1.12. The Council considers the uses set out in the document to be the most appropriate for each site and in line with existing and emerging planning policies. A site being allocated for certain use(s) within this document does not guarantee planning permission this will be decided by the merits of the application when it is submitted, and will need to be assessed against the full suite of Development Plan policies (including this document).
- 1.13. It should be noted that this document does not seek to repeat policies which are set out elsewhere in the Local Plan. Whilst individual site allocations provide information on the designations relevant to a site such as its location within a conservation area or listed building status applicants should refer to the appropriate chapter of the Local Plan for guidance on how such a designation should be taken into account when developing planning applications, and how it will inform the planning decision making process. The site designations and constraints are not an exhaustive list of all relevant designations and constraints for each site; applicants must determine this on a case-by-case basis. The Council encourages all applicants to engage in pre-application discussions to enable discussion of proposals and applicable policies.
- 1.14. New development can place pressure on local infrastructure such as transport, parks, utilities, health and education services. There may be site specific infrastructure that needs to be assessed and/or addressed through the planning application process before development can go ahead. The Community Infrastructure Levy (CIL) and, where appropriate, planning obligations, will be used to secure additional infrastructure.

The sites

1.15. Figure 1.2 below shows the location of the site allocations included in this document, in relation to the Spatial Strategy areas. For reference, it also shows the location of site allocations included in the Bunhill and Clerkenwell AAP.

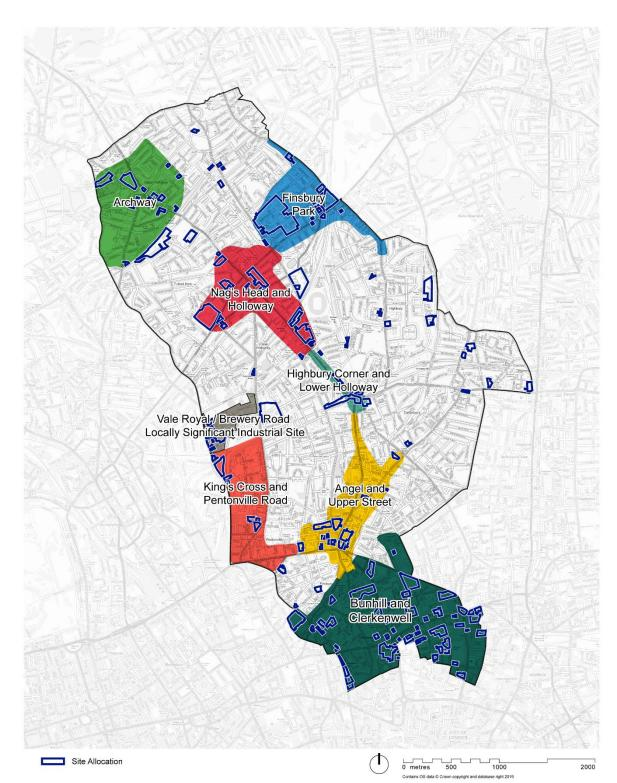


Figure 1.2: Islington Spatial Strategy areas and site allocations

1.16. The following information is provided for each site allocation:

- The site location and address, and an outline of the site boundary (based on available information).
- Information on how the site was identified and any relevant planning history.
- The approximate size of the site.
- Site ownership details.
- Allocated uses for the site.
- Development considerations and key planning designations and constraints which affect the future use and development of the site².
- Estimated future timescales for delivery or development.

Policy SA1: Delivering development priorities

- A. The Local Plan will deliver its objectives and priorities by ensuring that sites allocated for specific uses actually deliver particular types of development in line with the allocations. Proposals comprising uses which are not specified in the allocations will be inconsistent with the allocation and will not be permitted.
- B. Where the site allocations are expressed more broadly in terms of use class, there may be some flexibility regarding a range of acceptable uses, subject to compliance with all relevant Local Plan policies.
- 1.17. In order for the Local Plan to deliver its objectives and priorities, and given the shortage of available land in the borough, it is necessary to ensure that sites allocated for specific uses actually deliver particular types of development in line with the allocations. Therefore, on the majority of sites the allocations explicitly identify which uses are required, e.g. offices, residential. These uses have been established through consideration of priority development needs and the context of each site; proposals comprising uses which are not specified in the allocations will be inconsistent with the allocation and will not be permitted.
- 1.18. In a small number of cases, the site allocations are less specific, e.g. they allocate for "commercial uses", which allows some flexibility regarding acceptable uses, subject to compliance with all relevant Local Plan policies.

Strategic and non-strategic site allocations

1.19. Section 19 (1B-E) of the Planning and Compulsory Purchase Act 2004 requires local planning authorities (LPAs) to identify the strategic priorities for the development and use of land in the authority's area. Policies to address those priorities must be set out in the LPA's development plan documents (taken as a whole). The NPPF elaborates on the legislative requirement, making clear that Local Plans should identify strategic policies, clearly distinguishing from other policies which are considered non-strategic.

² Designations and constraints identified may not be exhaustive.

- 1.20. Table 1.1 sets out the strategic and non-strategic policies and site allocations of the Site Allocations DPD.
- 1.21. Strategic policies should set out an overall strategy for the pattern, scale and quality of development including housing and employment uses. Non-strategic policies should be used to set out more detailed policies for specific areas, neighbourhoods or types of development.
- 1.22. A strategic allocation is one which, by virtue of its scale, nature and/or through its cumulative contribution towards delivering the Local Plan priorities and objectives, is significant in terms of meeting specific development needs.

Table 1.1: List of strategic and non-strategic policies and allocations³

Site allocations					
Strategic policies	Non-strategic policies				
Policy SA1: Delivering development priorities	None				
Strategic allocations	Non-strategic allocations				
VR1: Fayers Site, 202-228 York Way, Former Venus Printers, 22-23 Tileyard Road, 196-200 York Way, N7 9AX	KC1: King's Cross Triangle Site, bounded by York Way, East Coast Main Line & Channel Tunnel Rail Link, N1				
VR2: 230-238 York Way, N7 9AG	KC2: 176-178 York Way, N1 0AZ; 57-65 Randell's Road, N1				
VR3: Tileyard Studios, Tileyard Road, N7 9AH	KC3: Regents Wharf, 10, 12, 14, 16 and 18 All Saints Street, N1				
VR4: 20 Tileyard Road, N7 9AH	KC4: Former York Road Station, 172-174 York Way				
VR5: 4 Brandon Road, N7 9AA					
VR7: 43-53 Brewery Road, N7 9QH	KC5: Belle Isle Frontage, land on the east side of York Way				
VR8: 55-61 Brewery Road, N7 9QH	KC6: 8 All Saints Street, N1 9RJ				
VR9: Rebond House, 98-124 Brewery Road, N7 9BG	KC7: All Saints Triangle, Caledonian Rd, Kings Cross, London N1 9RR				
VR10: 34 Brandon Road, London N7 9AA					
AUS6: Sainsbury's, 31-41 Liverpool Road, N1 0RW	VR6: The Fitzpatrick Building, 188 York Way, N7 9AD				
NH1: Morrison's supermarket and adjacent car park, 10 Hertslet Road, and 8-32 Seven	AUS1: Royal Bank of Scotland, 40-42 Islington High Street, N1 8EQ				
Sisters Road, N7 6AG	AUS2: Pride Court, 80-82 White Lion Street, N1 9PF				

³ There are further strategic and non-strategic sites identified in the Bunhill and Clerkenwell AAP.

NH7: Holloway Prison, Parkhurst Road, N7 0NU	AUS3: Electricity substation, 84-89 White Lion Street, N1 9PF
ARCH4: Whittington Hospital Ancillary Buildings, N19	AUS4: Land at 90-92 White Lion Street, N1 9PF
ARCH5: Archway Campus, Highgate Hill, N19	AUS5: 94 White Lion Street (BSG House), N1 9PF
OIS24: Pentonville Prison, Caledonian Road, N7 8TT	AUS7: 1-7 Torrens Street, EC1V 1NQ
Rudu, IN7 OTT	AUS8: 161-169 Essex Road, N1 2SN
	AUS9: 10-14 White Lion Street, N1 9PD
	AUS10: 1-9 White Lion Street, N1 9PD
	AUS11: Proposed Collins Theatre, 13-17 Islington Green, N1 2XN
	AUS12: Public Carriage Office, 15 Penton Street, N1 9PU
	AUS13: N1 Centre, Parkfield Street, N1
	AUS14: 46-52 Pentonville Road, N1 9HF
	AUS15: Windsor Street Car Park, N1 8QF
	AUS16: Angel Square, EC1V 1NY
	NH2: 368-376 Holloway Road (Argos and adjoining shops), N7 6PN
	NH3: 443-453 Holloway Road, N7 6LJ
	NH4: Territorial Army Centre, 65-69 Parkhurst Road, N7 0LP
	NH5: 392A and 394 Camden Road, N7
	NH6: 11-13 Benwell Road, N7 7BL
	NH8: 457-463 Holloway Road, N7 6LJ
	NH9: Islington Arts Factory, Parkhurst Road, N7 0SF
	NH10: 45 Hornsey Road (including land and railway arches 1-21 to rear), N7 7DD and 252 Holloway Road, N7 6NE
	NH11: Mamma Roma, 377 Holloway Road, N7 0RN

 NH12: 379-391 Camden Road and 341-345 Holloway Road NH13: 166-220 Holloway Road, N7 NH14: 236-250 Holloway Road, N7 6PP and 29 Hornsey Road, N7 7DD FP1: City North Islington Trading Estate, Fonthill Road and 8-10 Goodwin Street, N4 FP2: Morris PlaceWells Terrace (including Clifton House), N4 2AL FP3: Finsbury Park Station and Island, Seven Sisters Road, N4 2DH FP4: 129-131 & 133 Fonthill Road & 13 Goodwin Street, N4 FP5: 1 Prah Road, N4 2RA FP6: Cyma Service Station, 201A Seven Sisters Road, N4 3NG FP7: Holloway Police Station, 284 Hornsey Road, N7 7QY FP8: 113-119 Fonthill Road, N4 3HH FP9: 221-233 Seven Sisters Road, N4 2DA FP10: Former George Robey Public House, 240 Seven Sisters Road, N4 3HF FP12: 179-199 Hornsey Road, N7 9RA FP13: Tesco, 103-115 Stroud Green Road, N4 3PX FP14: Andover Estate bounded by Durham Road, Moray Road, Andover Road, N4 3PX FP14: Andover Sisters Road, N4 3NA FP15: 216-220 Seven Sisters Road, N4 3NX ARCH1: Vorley Road/Archway Bus Station, N19 	
 NH14: 236-250 Holloway Road, N7 6PP and 29 Hornsey Road, N7 7DD FP1: City North Islington Trading Estate, Fonthill Road and 8-10 Goodwin Street, N4 FP2: Morris Place/Wells Terrace (including Clifton House), N4 2AL FP3: Finsbury Park Station and Island, Seven Sisters Road, N4 2DH FP4: 129-131 & 133 Fonthill Road & 13 Goodwin Street, N4 FP5: 1 Prah Road, N4 2RA FP6: Cyma Service Station, 201A Seven Sisters Road, N4 3NG FP7: Holloway Police Station, 284 Hornsey Road, N7 7QY FP8: 113-119 Fonthill Road, N4 3HH FP9: 221-233 Seven Sisters Road, N4 2DA FP10: Former George Robey Public House, 240 Seven Sisters Road, N4 2HX FP11: 139-149 Fonthill Road, N4 3HF FP12: 179-199 Hornsey Road, N7 9RA FP13: Tesco, 103-115 Stroud Green Road, N4 3PX FP14: Andover Estate bounded by Durham Road, Moray Road, Andover Road, Hornsey Road, Newington Barrow Way and Seven Sisters Road, London N7 FP15: 216-220 Seven Sisters Road, N4 3NX ARCH1: Vorley Road/Archway Bus Station, 	
and 29 Hornsey Road, N7 7DD FP1: City North Islington Trading Estate, Fonthill Road and 8-10 Goodwin Street, N4 FP2: Morris Place/Wells Terrace (including Clifton House), N4 2AL FP3: Finsbury Park Station and Island, Seven Sisters Road, N4 2DH FP4: 129-131 & 133 Fonthill Road & 13 Goodwin Street, N4 FP5: 1 Prah Road, N4 2RA FP6: Cyma Service Station, 201A Seven Sisters Road, N4 3NG FP7: Holloway Police Station, 201A Seven Sisters Road, N4 3NG FP7: Holloway Police Station, 284 Hornsey Road, N7 7QY FP8: 113-119 Fonthill Road, N4 3HH FP9: 221-233 Seven Sisters Road, N4 2DA FP10: Former George Robey Public House, 240 Seven Sisters Road, N4 3HF FP11: 139-149 Fonthill Road, N4 3HF FP12: 179-199 Hornsey Road, N7 9RA FP13: Tesco, 103-115 Stroud Green Road, N4 3PX FP14: Andover Estate bounded by Durham Road, Moray Road, Andover Road, Hornsey Road, Andover Road, Hornsey Road, Nardy Road, N4 Seven Sisters Road, Indover Road, Hornsey Road, Moray Road, Andover Road, Hornsey Road, Moray Road, Andover Road, Hornsey Road, Nergy Road, Andover Road, Hornsey Road, Nergy Road, Indover Road, HORSEY ROAD, Revingtion Barrow Way and Seven Sisters Road, London N7	NH13: 166-220 Holloway Road, N7
Fonthill Road and 8-10 Goodwin Street, N4 FP2: Morris Place/Wells Terrace (including Clifton House), N4 2AL FP3: Finsbury Park Station and Island, Seven Sisters Road, N4 2DH FP4: 129-131 & 133 Fonthill Road & 13 Goodwin Street, N4 FP5: 1 Prah Road, N4 2RA FP6: Cyma Service Station, 201A Seven Sisters Road, N4 3NG FP7: Holloway Police Station, 284 Hornsey Road, N7 7QY FP8: 113-119 Fonthill Road, N4 3HH FP9: 221-233 Seven Sisters Road, N4 2DA FP10: Former George Robey Public House, 240 Seven Sisters Road, N4 2HX FP11: 139-149 Fonthill Road, N4 3HF FP12: 179-199 Hornsey Road, N7 9RA FP13: Tesco, 103-115 Stroud Green Road, N4 3PX FP14: Andover Estate bounded by Durham Road, Moray Road, Andover Road, Hornsey Road, Newington Barrow Way and Seven Sisters Road, London N7 FP15: 216-220 Seven Sisters Road, N4 3NX ARCH1: Vorley Road/Archway Bus Station,	
Clifton House), N4 2AL FP3: Finsbury Park Station and Island, Seven Sisters Road, N4 2DH FP4: 129-131 & 133 Fonthill Road & 13 Goodwin Street, N4 FP5: 1 Prah Road, N4 2RA FP6: Cyma Service Station, 201A Seven Sisters Road, N4 3NG FP7: Holloway Police Station, 284 Hornsey Road, N7 7QY FP8: 113-119 Fonthill Road, N4 3HH FP9: 221-233 Seven Sisters Road, N4 2DA FP10: Former George Robey Public House, 240 Seven Sisters Road, N4 2HX FP11: 139-149 Fonthill Road, N4 3HF FP12: 179-199 Hornsey Road, N7 9RA FP13: Tesco, 103-115 Stroud Green Road, N4 3PX FP14: Andover Estate bounded by Durham Road, Moray Road, Andover Road, Hornsey Road, Newington Barrow Way and Seven Sisters Road, London N7 FP15: 216-220 Seven Sisters Road, N4 3NX ARCH1: Vorley Road/Archway Bus Station,	
Seven Sisters Road, N4 2DH FP4: 129-131 & 133 Fonthill Road & 13 Goodwin Street, N4 FP5: 1 Prah Road, N4 2RA FP6: Cyma Service Station, 201A Seven Sisters Road, N4 3NG FP7: Holloway Police Station, 284 Hornsey Road, N7 7QY FP8: 113-119 Fonthill Road, N4 3HH FP9: 221-233 Seven Sisters Road, N4 2DA FP10: Former George Robey Public House, 240 Seven Sisters Road, N4 2HX FP11: 139-149 Fonthill Road, N4 3HF FP12: 179-199 Hornsey Road, N7 9RA FP13: Tesco, 103-115 Stroud Green Road, N4 3PX FP14: Andover Estate bounded by Durham Road, Moray Road, Andover Road, Hornsey Road, Newington Barrow Way and Seven Sisters Road, London N7 FP15: 216-220 Seven Sisters Road, N4 3NX ARCH1: Vorley Road/Archway Bus Station,	· •
Goodwin Street, N4FP5: 1 Prah Road, N4 2RAFP6: Cyma Service Station, 201A Seven Sisters Road, N4 3NGFP7: Holloway Police Station, 284 Hornsey Road, N7 7QYFP8: 113-119 Fonthill Road, N4 3HHFP9: 221-233 Seven Sisters Road, N4 2DAFP10: Former George Robey Public House, 240 Seven Sisters Road, N4 2HXFP11: 139-149 Fonthill Road, N4 3HFFP12: 179-199 Hornsey Road, N7 9RAFP13: Tesco, 103-115 Stroud Green Road, N4 3PXFP14: Andover Estate bounded by Durham Road, Moray Road, Andover Road, Hornsey Road, Newington Barrow Way and Seven Sisters Road, London N7FP15: 216-220 Seven Sisters Road, N4 3NXARCH1: Vorley Road/Archway Bus Station,	
 FP6: Cyma Service Station, 201A Seven Sisters Road, N4 3NG FP7: Holloway Police Station, 284 Hornsey Road, N7 7QY FP8: 113-119 Fonthill Road, N4 3HH FP9: 221-233 Seven Sisters Road, N4 2DA FP10: Former George Robey Public House, 240 Seven Sisters Road, N4 2HX FP11: 139-149 Fonthill Road, N4 3HF FP12: 179-199 Hornsey Road, N7 9RA FP13: Tesco, 103-115 Stroud Green Road, N4 3PX FP14: Andover Estate bounded by Durham Road, Moray Road, Andover Road, Hornsey Road, Newington Barrow Way and Seven Sisters Road, London N7 FP15: 216-220 Seven Sisters Road, N4 3NX ARCH1: Vorley Road/Archway Bus Station, 	
Sisters Road, N4 3NG FP7: Holloway Police Station, 284 Hornsey Road, N7 7QY FP8: 113-119 Fonthill Road, N4 3HH FP9: 221-233 Seven Sisters Road, N4 2DA FP10: Former George Robey Public House, 240 Seven Sisters Road, N4 2HX FP11: 139-149 Fonthill Road, N4 3HF FP12: 179-199 Hornsey Road, N7 9RA FP13: Tesco, 103-115 Stroud Green Road, N4 3PX FP14: Andover Estate bounded by Durham Road, Moray Road, Andover Road, Hornsey Road, Newington Barrow Way and Seven Sisters Road, London N7 FP15: 216-220 Seven Sisters Road, N4 3NX ARCH1: Vorley Road/Archway Bus Station,	FP5: 1 Prah Road, N4 2RA
Road, N7 7QYFP8: 113-119 Fonthill Road, N4 3HHFP9: 221-233 Seven Sisters Road, N4 2DAFP10: Former George Robey Public House, 240 Seven Sisters Road, N4 2HXFP11: 139-149 Fonthill Road, N4 3HFFP12: 179-199 Hornsey Road, N7 9RAFP13: Tesco, 103-115 Stroud Green Road, N4 3PXFP14: Andover Estate bounded by Durham Road, Moray Road, Andover Road, Hornsey Road, Newington Barrow Way and Seven Sisters Road, London N7FP15: 216-220 Seven Sisters Road, N4 3NXARCH1: Vorley Road/Archway Bus Station,	
FP9: 221-233 Seven Sisters Road, N4 2DAFP10: Former George Robey Public House, 240 Seven Sisters Road, N4 2HXFP11: 139-149 Fonthill Road, N4 3HFFP12: 179-199 Hornsey Road, N7 9RAFP13: Tesco, 103-115 Stroud Green Road, N4 3PXFP14: Andover Estate bounded by Durham Road, Moray Road, Andover Road, Hornsey Road, Nadover Road, Seven Sisters Road, London N7FP15: 216-220 Seven Sisters Road, N4 3NXARCH1: Vorley Road/Archway Bus Station,	
FP10: Former George Robey Public House, 240 Seven Sisters Road, N4 2HXFP11: 139-149 Fonthill Road, N4 3HFFP12: 179-199 Hornsey Road, N7 9RAFP13: Tesco, 103-115 Stroud Green Road, N4 3PXFP14: Andover Estate bounded by Durham Road, Moray Road, Andover Road, Hornsey Road, Newington Barrow Way and Seven Sisters Road, London N7FP15: 216-220 Seven Sisters Road, N4 3NXARCH1: Vorley Road/Archway Bus Station,	FP8: 113-119 Fonthill Road, N4 3HH
240 Seven Sisters Road, N4 2HX FP11: 139-149 Fonthill Road, N4 3HF FP12: 179-199 Hornsey Road, N7 9RA FP13: Tesco, 103-115 Stroud Green Road, N4 3PX FP14: Andover Estate bounded by Durham Road, Moray Road, Andover Road, Hornsey Road, Newington Barrow Way and Seven Sisters Road, London N7 FP15: 216-220 Seven Sisters Road, N4 3NX ARCH1: Vorley Road/Archway Bus Station,	FP9: 221-233 Seven Sisters Road, N4 2DA
FP12: 179-199 Hornsey Road, N7 9RAFP13: Tesco, 103-115 Stroud Green Road, N4 3PXFP14: Andover Estate bounded by Durham Road, Moray Road, Andover Road, Hornsey Road, Newington Barrow Way and Seven Sisters Road, London N7FP15: 216-220 Seven Sisters Road, N4 3NXARCH1: Vorley Road/Archway Bus Station,	U J
FP13: Tesco, 103-115 Stroud Green Road, N4 3PX FP14: Andover Estate bounded by Durham Road, Moray Road, Andover Road, Hornsey Road, Newington Barrow Way and Seven Sisters Road, London N7 FP15: 216-220 Seven Sisters Road, N4 3NX ARCH1: Vorley Road/Archway Bus Station,	FP11: 139-149 Fonthill Road, N4 3HF
N4 3PXFP14: Andover Estate bounded by Durham Road, Moray Road, Andover Road, Hornsey Road, Newington Barrow Way and Seven Sisters Road, London N7FP15: 216-220 Seven Sisters Road, N4 3NXARCH1: Vorley Road/Archway Bus Station,	FP12: 179-199 Hornsey Road, N7 9RA
Road, Moray Road, Andover Road, Hornsey Road, Newington Barrow Way and Seven Sisters Road, London N7 FP15: 216-220 Seven Sisters Road, N4 3NX ARCH1: Vorley Road/Archway Bus Station,	
3NX ARCH1: Vorley Road/Archway Bus Station,	Road, Moray Road, Andover Road, Hornsey Road, Newington Barrow Way and

ARCH2: 4-10 Junction Road (buildings adjacent to Archway Underground Station), N19 5RQ ARCH3: Archway Central Methodist Hall, Archway Close, N19 3TD ARCH6: Job Centre, 1 Elthorne Road, N19 4AL ARCH7: 207A Junction Road, N19 5QA ARCH8: Brookstone House, 4-6 Elthorne Road, N19 4AJ ARCH9: 724 Holloway Road, N19 3JD ARCH10: Elthorne Estate, Archway, N19 4AG ARCH11: Dwell House, 619-639 Holloway Road, N19 5SS ARCH12: 798-804 Holloway Road, N19 3JH HC1: 10, 12, 16-18, 20-22 and 24 Highbury Corner, N5 1RA HC2: Spring House, 6-38 Holloway Road, N7 8JL HC3: Highbury and Islington Station, Holloway Road, N5 1RA HC4: Dixon Clark Court, Canonbury Road, N1 2UR HC5: 2 Holloway Road, N7 8JL and 4 Highbury Crescent, London, N5 1RN HC6: Land adjacent to 40-44 Holloway Road, N7 8JL OIS1: Leroy House, 436 Essex Road, N1 3QP OIS2: The Ivories, 6-8 Northampton Street, N1 2HY OIS3: Belgravia Workshops, 157-163 Marlborough Road, N19 4NF OIS4: 1 Kingsland Passage and the BT Telephone Exchange, Kingsland Green

OIS5: Bush Industrial Estate, Station Road, N19 5UN
OIS6: Site of Harvist Under Fives, 100 Hornsey Road, N7 7NG
OIS7: Highbury Delivery Office, 2 Hamilton Lane, N5 1SW
OIS8: Legard Works, 17a Legard Road, N5 1DE
OIS9: Ladbroke House, 62-66 Highbury Grove, N5 2AD
OIS10: 500-502 Hornsey Road and Grenville Works, 2A Grenville Road, N19 4EH
OIS11: Park View Estate, Collins Road, N5
OIS12: 202-210 Fairbridge Road, N19 3HT
OIS13: Highbury Roundhouse Community Centre, 71 Ronald's Road, N5 1XB
OIS14: 17-23 Beaumont Rise, N19 3AA
OIS15: Athenaeum Court, 94 Highbury New Park, N5 2DN
OIS16: Harvist Estate Car Park, N7 7NJ
OIS17: Hathersage and Besant Courts, Newington Green, N1 4RF
OIS18: Wedmore Estate Car Park, N19 4NU
OIS19: 25-27 Horsell Road, N5 1XL
OIS20: Vernon Square, Penton Rise, WC1X 9EW
OIS21: Former railway sidings adjacent to and potentially including Caledonian Road Station
OIS22: 114 Balls Pond Road and 1 King Henry's Walk, N1 4NL
OIS23: 1 Lowther Road, N7 8US
OIS25: Charles Simmons House, 3 Margery Street, WC1X 0HP

OIS26: Amwell Street Water Pumping Station, EC1R	ng
---	----

Site capacity assumptions

- 1.23. To estimate the indicative site capacity for development, each site allocation has been appraised according to site size, allocated uses and site constraints. This provided assumed net additional floorspace figures (in GIA) which could then be translated into broad figures for net additional residential units and office floorspace, which are the two priority development needs identified in the Local Plan.
- 1.24. The number of residential units is derived by calculating the available residential floorspace on a site based on a proportion of the total available GIA floorspace (which reflects the allocated uses), then dividing this by an average unit size informed by minimum space standards set out in the London Plan. Where the site was identified in the SHLAA or is included in the Council's most up-to-date housing trajectory, this figure has been used as a starting point. Where the site has permission the quanta of development in the permission have been used, except where the permission clearly departs from local policy.
- 1.25. The quantum of office floorspace is derived by calculating the available office floorspace on a site based on a proportion of the total available GIA floorspace (which reflects the allocated uses). Where the site has permission the quantum of development in the permission have been used, except where the permission clearly departs from local policy.
- 1.26. The capacity figures are indicative and should not be considered to be the exact quantum sought. However, they are a reasonable approximation of the scale of development of these uses that is expected from the allocated sites. If a proposal for significantly more or less new homes or office floorspace comes forward on a site, this may be considered unacceptable; this is particularly the case where less development is proposed, as given the scarcity of suitable development sites in the borough, significant under delivery against site capacity estimates is not likely to constitute best use of land.
- 1.27. Where site capacity assumptions presume introduction of new uses on a site and/or loss of existing uses, this does not predetermine any future planning determinations against relevant planning policies. The capacity assumptions are not in themselves a justification that a particular use is suitable or that loss of an existing use is justified.
- 1.28. Table 1.2 sets out the assumed net additional delivery of new homes (total number) and office development (in sqm) from the site allocations set out in this document⁴. The assumptions are set out for each Spatial Strategy area and are split across three phases: Years 1-5 (2021/22-2025/26); Years 6-10 (2026/27-3030/31); and Years 11-15 (2031/32-2035/36).

⁴ Total homes are rounded to the nearest 10 homes and total office development is rounded to the nearest 100sqm. These capacity assumptions do not include capacity for sites within the Bunhill and Clerkenwell AAP area.

Table 1.2: Site capacity assumptions

	Years 1-5		Years 6-10		Years 11-15		Total	
	Homes (no.)	Offices (sqm)						
King's Cross and Pentonville Road	120	1,300	70	18,700	0	900	190	20,900
Vale Royal/Brewery Road LSIS	0	4,900	0	0	0	0	0	4,900
Angel and Upper Street	10	9,000	0	13,200	30	5,400	40	27,600
Nag's Head and Holloway	950	15,500	340	8,800	80	6,600	1,370	30,900
Finsbury Park	130	5,700	90	16,500	0	0	220	22,200
Archway	440	6,700	70	1,600	0	0	510	8,300
Highbury Corner and Lower Holloway	50	2,800	0	0	0	1,400	50	4,200
Other important sites	260	10,300	260	4,500	370	2,300	890	17,100
Total	1,960	56,200	830	63,300	480	16,600	3,270	136,100

- 1.29. For sites in the Vale Royal/Brewery Road LSIS, capacity assumptions suggest that a significant amount of industrial floorspace could be delivered over the plan period.
- 1.30. Paragraph 68(a) of the NPPF states that LPAs should identify land to accommodate at least 10% of their housing requirement on sites no larger than one hectare. Over the 15 year period from 2021/22 to 2035/36, Islington's total housing requirement will be 11,625 residential units per annum⁵; this means that 1,163 residential units will need to be identified on sites of one hectare or less, to accord with the NPPF.
- 1.31. Table 1.2 above, and Table 4.2 of the Bunhill and Clerkenwell AAP, identify a total capacity of approximately 1,600 residential units from sites of one hectare or less; this equates to 14% of the overall housing requirement, and is therefore consistent with the NPPF.

⁵ See policy H2 of the Strategic and Development Management Policies DPD.

2 King's Cross and Pentonville Road

- 2.1 Policy SP2 of the Local Plan Strategic and Development Management Policies DPD sets out the spatial strategy for the King's Cross and Pentonville Road area.
- 2.2 The site allocations in this chapter (listed in Table 2.1 below) have been identified as locations within the Spatial Strategy area where development may come forward over the plan period. These sites can contribute towards the Local Plan's priority development needs and provide opportunity to deliver key spatial objectives set out in policy SP2.
- 2.3 The total number of new homes and amount of office floorspace expected to be delivered by the sites within the Spatial Strategy area is identified in Table 1.2.

Site reference	Site name
KC1	King's Cross Triangle Site, bounded by York Way, East Coast Main Line & Channel Tunnel Rail Link, N1
KC2	176-178 York Way, N1 0AZ; 57-65 Randell's Road, N1
KC3	Regents Wharf, 10, 12, 14, 16 and 18 All Saints Street, N1
KC4	Former York Road Station, 172-174 York Way, N1
KC5	Belle Isle Frontage, land on the east side of York Way
KC6	8 All Saints Street, N1 9RJ
KC7	All Saints Triangle, Caledonian Road, N1 9RR

Table 2.1: King's Cross and Pentonville Road Spatial Strategy area site allocations

2.4 Figure 2.1 shows the location of the site allocations within the Spatial Strategy area.

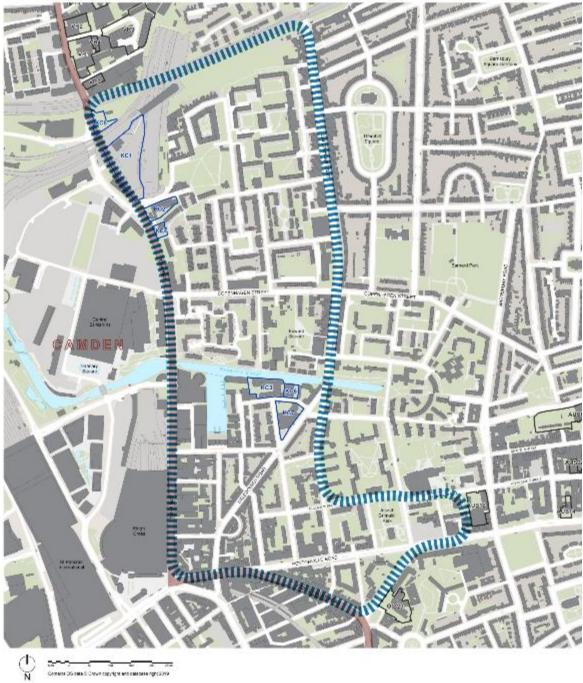


Figure 2.1: Location of King's Cross and Pentonville Road Spatial Strategy area site allocations

-Contains DS case & Crown copyright and cases an approxima

KC1: King's Cross Triangle Site					
53 0	0 0				
Address	King's Cross Triangle Site, bounded by York Way, East Coast Main Line & Channel Tunnel Rail Link, N1				
Ownership	King's Cross Central Limited				
Approximate size of site	11,774sqm				
Current/previous use	Disused former railway lands. Temporary storage (B8) and car parking (Sui Generis).				
How the site was identified and relevant planning history	2013 Site Allocation (KC2) and planning permission P041261				
Allocation and justification	The site has planning permission for a mixed used, residential-led development, including leisure, community and retail uses, and open space. Should the site be subject to further amendments or new applications,				
	uses should include residential (in particular maximising genuinely affordable housing), business, retail (within the A1, A2, A3 and A4 use classes), leisure and community facilities, amenity and open space.				
 Site designations and constraints Central Activities Zone (CAZ) Partially within a protected viewing corridor Partially within a SINC HS1 Safeguarding Direction 					
Development considerations	 Development should adequately address the impact of exposure to noise and vibration generated by the major road and rail infrastructure on all three sides to ensure an acceptable environment for future occupants. Development of this triangle of land formed by York Way, the railway lines should complement that of the main King's Cross Central site on the opposite side of York Way in Camden, making an integral contribution to the regeneration of the area. 				

	• The introduction of active frontages on York Way, an improved public realm, and improvements to promote interaction between the Triangle and the main site in Camden, should be prioritised as part of any proposals.
	• The northern part of this site overlaps with a site which is identified as being suitable for a district landmark building of up to 20 storeys (61m) in the Islington Tall Buildings Study. This site currently functions as operational railway land and it is therefore unlikely that this portion of the site will come forward for development in the foreseeable future. Should this portion of the site be deemed surplus to requirements, the tall building element will need to be set back from the street frontage on a plinth to avoid the creation of a tunnel effect on York Way. The tall building designation on this northern part of the site does not justify the development of tall buildings across any other part of the site.
	• Upgrades to the existing water network infrastructure may be required as a result of demand anticipated from development on this site (including as a result of cumulative impacts). Developers should engage with Thames Water at the earliest opportunity to determine the specific impact on infrastructure.
Estimated timescale	2021/22-2025/26

KC2: 176-178 York Way & 57-65 Randell's Road	
	a rove struct a rove
Address	176-178 York Way, N1 0AZ; 57-65 Randell's Road, N1
Ownership	Private ownership
Approximate size of site	2,300sqm
Current/previous use	Car sales outlet in a former petrol station (Sui Generis), two storey warehouse/ office building (B1); car repair garage (Sui Generis).
How the site was identified and relevant planning history	2013 Site Allocation (KC4)
Allocation and justification	Business-led, mixed use development. The intensification of business uses is the priority on this site. An element of residential development may be acceptable.
Site designations and constraints	 Partially within the Central Activities Zone (CAZ) Grade II listed building (Paget Christian Centre, 18-26 Randell's Road) located nearby Within the Cally Plan Supplementary Planning Document (SPD) area
Development considerations	 The Islington Tall Buildings Study suggests the north-western part of the 176-178 York Way part of the site would be an appropriate location for a local landmark building of up to 12 storeys (37m). This would help to mediate between the tall buildings opposite on York Way and the lower rise residential development further east. Any tall building should be set back from the street frontage on a plinth to avoid the creation of a tunnel effect on York Way. It should provide a significant amount of non-residential and business floorspace with a strong street frontage with active uses along York Way. The prominent corner location opposite the southern tip of the Triangle site warrants a well-designed building to contribute to a

	 high quality street environment that is welcoming to pedestrians and provides active uses along York Way. Development should contribute to improving permeability and opening up the surrounding neighbourhoods to York Way and the wider regeneration of the area. In particular, improvements to routes along Rufford Street/Randell's Road through Bingfield Park; as well as including a new route from Randell's Road southwest toward King's Cross. New/improved routes should increase safety and contribute towards designing out crime. The site is located above railway land and the London Underground; any proposal will need to adequately address the impact of exposure to noise and vibration to ensure an acceptable environment for future occupants. There may be an opportunity for site assembly with adjacent sites to realise greater development opportunities. Site assembly with a site which is not considered suitable for a tall building does not mean that tall buildings would be appropriate across the whole assembled site. Upgrades to the wastewater network may be required as a result development on this site (including as a result of cumulative impacts). Developers should engage with Thames Water at the earliest opportunity to determine whether wastewater capacity exists, including providing information on the phasing of any proposed new housing.
	earliest opportunity to determine whether wastewater capacity exists, including providing information on the phasing of any
	· · · · · · · · · · · · · · · · · · ·
	Upgrades to the existing water network infrastructure may be required as a result of demand anticipated from development on
	required as a result of demand anticipated from development on this site (including as a result of cumulative impacts). Developers
	should engage with Thames Water at the earliest opportunity to
	determine the specific impact on infrastructure.
Estimated timescale	2026/27-2030/31

KC3: Regents Wharf, 10, 12, 14, 16 and 18 All Saints Street	
	AL SAINTS STRIET AL SAI
Address	Regents Wharf, 10, 12, 14, 16 and 18 All Saints Street, N1
Ownership Approximate size of	BNP Paribas Securities Services Trust Company (Jersey) Limited 3,658sqm
site	0,0009(III
Current/previous use	B1 office
How the site was identified and relevant planning history	Planning application P2016/4805/FUL (refused)
Allocation and justification	Retention and re-provision of business floorspace, with potential for limited intensification of business use. Small scale commerical uses at ground floor level.
Site designations and constraints	 King's Cross Priority Employment Location Partially within the Regent's Canal West Conservation Area Archaeological Priority Area: Regents Canal, Basins and Wharves (Tier 2) 10 All Saint's Street, one of the buildings making up the site, is a locally listed building Adjacent to the Regent's Canal (West) SINC
Development considerations	 Development proposals should have regard to surrounding buildings heights. Any development should respect the amenity of neighbouring residential properties, including Ice Wharf which is located immediately to the west of the site. Early engagement with the Canal and River Trust is advised in order to avoid adverse impacts on the canal and its infrastructure, and to maximise positive impacts as a result its close proximity to the canal.
	Any development on this site must be informed by the recommendations of the Thames River Basin Management Plan in

	 order to ensure the protection and improvement of the benefits provided by the water environment. Upgrades to the wastewater network may be required as a result development on this site (including as a result of cumulative impacts). Developers should engage with Thames Water at the earliest opportunity to determine whether wastewater capacity exists. Upgrades to the existing water network infrastructure may be required as a result of demand anticipated from development on this site (including as a result of cumulative impacts). Developers should engage with Thames Water at the earliest opportunity to determine the specific impact on infrastructure.
Estimated timescale	2021/22-2025/26

KC4: Former York Road Station



Address	Former York Road Station, 172-174 York Way, N1
Ownership	London Underground Limited
Approximate size of site	893sqm
Current/previous use	London Underground station (no longer in use)
How the site was identified and relevant planning history	Ongoing discussions to inform development of King's Cross and Pentonville Road Spatial Strategy
Allocation and justification	Business-led development with an element of residential use. There is also potential for this site to support the expansion of the Council's decentralised energy network.
Site designations and constraints	 Locally listed building Grade II listed building (Paget Christian Centre, 18-26 Randell's Road) located nearby Within the Cally Plan Supplementary Planning Document (SPD) area
Development considerations	 There may be an opportunity for site assembly with adjacent sites to realise greater development opportunities. Site assembly with a site which is considered suitable for a tall building does not mean that tall buildings would be appropriate across the whole assembled site. The existing station is of heritage value and should be retained. Any redevelopment of the site should incorporate a new public open space in front of the station. Upgrades to the wastewater network may be required as a result development on this site (including as a result of cumulative impacts). Developers should engage with Thames Water at the earliest opportunity to determine whether wastewater capacity exists, including providing information on the phasing of any proposed new housing.
Estimated timescale	2031/32-2035/36

KC5: Belle Isle Frontage, land on the east side of York Way		
Address	Belle Isle Frontage, land on the east side of York Way	
Ownership	Department for Transport (freehold); High Speed 1 (leasehold)	
Approximate size of	1,785sqm	
site		
Current/previous use	Railway infrastructure/UKPNS Substation	
How the site was identified and relevant planning history	HS1 response to Site Allocations Direction of Travel consultation (2018)	
Allocation and justification	The rear of the site accommodates a UKPNS feeder station providing power to HS1, but the front of the site (on York Way) is under-utilised and does not create a positive street frontage.	
	The front portion of the site should ould business/office-led linking to the office cluster at King's Cross. This would mark the end of the King's Cross office cluster, and signal the start of the Vale Royal/Brewery Road industrial area.	
Site designations and constraints	Central Activities Zone (CAZ) Dertially within Concentration SINC	
Development	 Partially within Copenhagen Junction SINC The Islington Tall Buildings Study suggests this site would be an 	
considerations	 The Isington Fail Building's Study suggests this site would be an appropriate location for a local landmark building of up to 15 storeys (46m). This would help to visually integrate the Maiden Lane tower (opposite the site within the London Borough of Camden) as part of a tall building cluster. Any tall building should be set back from the street frontage on a plinth to avoid the creation of a tunnel effect on York Way. It should provide a significant amount of non-residential and business floorspace with a strong street frontage with active uses along York Way. Access to the rear of the site for UKPNS vehicles and maintenance should be retained. 	

	• Upgrades to the wastewater network may be required as a result development on this site (including as a result of cumulative impacts). Developers should engage with Thames Water at the earliest opportunity to determine whether wastewater capacity exists.
Estimated timescale	2026/27-2030/31

KC6: 8 All Saints Street	
LEANNT: STREET	ALL SANHI 3 STRE-T 0 20 30 40 T
Address	8 All Saints Street, N1 9RJ
Ownership	National Council for Voluntary Organisations
Approximate size of site	702sqm
Current/previous use How the site was identified and relevant planning history	Offices (B1) Response to Islington's Site Allocations Direction of Travel consultation (2018)
Allocation and justification	Retention and re-provision of business floorspace, and potential for limited intensification of business use. Small scale commerical uses at ground floor level.
Site designations and constraints King's Cross Priority Employment Location Regent's Canal West Conservation Area Archaeological Priority Area: Regents Canal, Basins and W (Tier 2) Locally listed buildings at 6 and 10 All Saints Street nearby Partially within a protected viewing corridor Adjacent to the Regent's Canal (West) SINC 	
Development considerations	 Development proposals should have regard to surrounding buildings heights. Proposals should consider the cumulative impact of development alongside any development at the adjacent site at Regent's Wharf and 10-18 All Saints Street. Early engagement with the Canal and River Trust is advised in order to avoid adverse impacts on the canal and its infrastructure, and to maximise positive impacts as a result its close proximity to the canal.

	 Any development on this site must be informed by the recommendations of the Thames River Basin Management Plan in order to ensure the protection and improvement of the benefits provided by the water environment. Upgrades to the wastewater network may be required as a result development on this site (including as a result of cumulative impacts). Developers should engage with Thames Water at the earliest opportunity to determine whether wastewater capacity exists.
Estimated timescale	2021/22-2025/26

KC7: All Saints Triangle, Caledonian Road	
Address	All Saints Triangle, Caledonian Road, N1 9RR
Ownership	H Company 3 Limited (freehold); Vaultex UK Limited (leasehold)
Approximate size of site	3,395sqm
Current/previous use	General industry (B2)
How the site was identified and relevant planning history	Internal consultation
Allocation and justification	Redevelopment for business use(s).
Site designations and constraints	 King's Cross Priority Employment Location Public open space Adjacent to Keystone Crescent and Regent's Canal West Conservation Areas Several Grade II listed buildings located nearby
Development considerations Estimated timescale	 Any development of the site should incorporate improvements to the existing, poor quality, designated open space, located on the southern corner of the site. Upgrades to the wastewater network may be required as a result development on this site (including as a result of cumulative impacts). Developers should engage with Thames Water at the earliest opportunity to determine whether wastewater capacity exists. 2026/27-2030/31

3 Vale Royal/Brewery Road Locally Significant Industrial Site

- 3.1 Policy SP3 of the Local Plan Strategic and Development Management Policies DPD sets out the Spatial Strategy for the Vale Royal/Brewery Road Locally Significant Industrial Site area.
- 3.2 The site allocations in this chapter (listed in Table 3.1 below) have been identified as locations within the Spatial Strategy area where development may come forward over the plan period. These sites can contribute towards the Local Plan's priority development needs and provide opportunity to deliver key spatial objectives set out in policy SP3.
- 3.3 The total number of new homes and amount of office floorspace expected to be delivered by the sites within the Spatial Strategy area is identified in Table 1.2.

Site reference	Site name
VR1	Fayers Site, 202-228 York Way, Former Venus Printers, 22-23 Tileyard Road, 196-200 York Way, N7 9AX
VR2	230-238 York Way, N7 9AG
VR3	Tileyard Studios, Tileyard Road, N7 9AH
VR4	20 Tileyard Road, N7 9AH
VR5	4 Brandon Road, N7 9AA
VR6	The Fitzpatrick Building, 188 York Way, N7 9AD
VR7	43-53 Brewery Road, N7 9QH
VR8	55-61 Brewery Road, N7 9QH
VR9	Rebond House, 98-124 Brewery Road, N7 9BG
VR10	34 Brandon Road, N7 9AA

Table 3.1: Vale Royal/Brewery Road Locally Significant Industrial Site Spatial Strategy area site allocations

3.4 Figure 3.1 shows the location of the site allocations within the Spatial Strategy area.

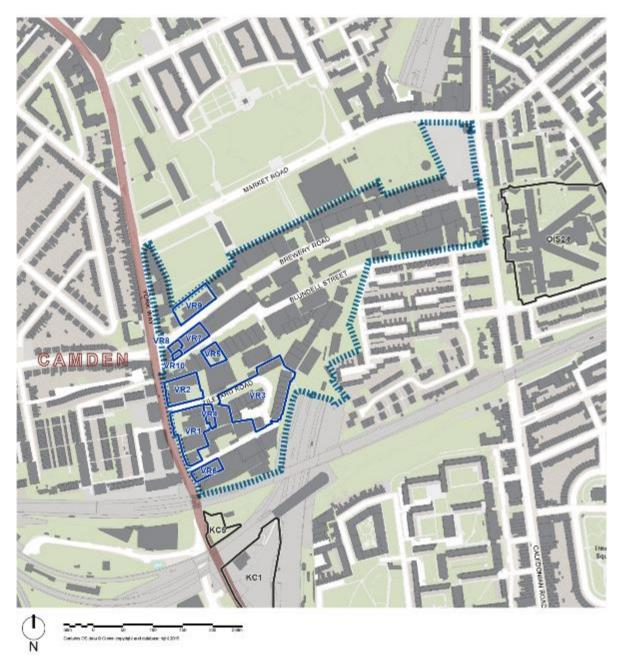


Figure 3.1: Location of Vale Royal/Brewery Road Locally Significant Industrial Site Spatial Strategy area site allocations

VR1: Fayers Site, 202-228 York Way, 22-23 Tileyard Road, 196-200 York Way

Address	Fayers Site, 202-228 York Way, Former Venus Printers, 22-23 Tileyard Road, 196-200 York Way, N7 9AX
Ownership	City & Provincial Properties PLC; Big Yellow Self Storage Company Limited
Approximate size of site	4,251sqm
Current/previous use	B2, B8, Sui Generis
How the site was identified and relevant planning history	Pre-application discussions and planning permission P2015/1204/FUL
Allocation and justification	Retention and intensification for industrial uses (B1(c), B2 and B8) to contribute toward the delivery of the strategic priorities for the Spatial Strategy area. Office floorspace will only be acceptable as part of a hybrid workspace scheme.
Site designations and constraints	 Vale Royal and Brewery Road Locally Significant Industrial Site Partially within a protected viewing corridor
Development considerations	Building height should not exceed five storeys, including lift overruns and plant areas.
	 The prominent corner location of site warrants a high quality, well-designed building. Blank elevations should be avoided. Access for servicing and deliveries is currently provided on-site and any new proposal should be designed to continue off-street
	 servicing. Upgrades to the wastewater network may be required as a result development on this site (including as a result of cumulative impacts). Developers should engage with Thames Water at the

	 earliest opportunity to determine whether wastewater capacity exists. Upgrades to the existing water network infrastructure may be required as a result of demand anticipated from development on this site (including as a result of cumulative impacts). Developers should engage with Thames Water at the earliest opportunity to determine the specific impact on infrastructure.
Estimated timescale	2021/22-2025/26

VR2: 230-238 York Way	
Address	230-238 York Way, N7 9AG
Ownership	Consortia Trustees Limited
Approximate size of site	1,582sqm
Current/previous use	Warehouses (B8), offices and light industrial (B1)
How the site was identified and relevant planning history	Pre-application discussions
Allocation and justification	Retention and intensification for industrial uses (B1(c), B2 and B8) to contribute toward the delivery of the strategic priorities for the Spatial Strategy area. Office floorspace will only be acceptable as part of a hybrid workspace scheme.
Site designations and constraints	 Vale Royal and Brewery Road Locally Significant Industrial Site Partially within a protected viewing corridor
Development considerations	 Building height should not exceed five storeys, including lift overruns and plant areas Blank elevations should be avoided. The prominent corner location of site warrants a high quality, well-designed building. Adequate access and servicing arrangements in relation to business/industrial uses should be incorporated into any proposal. Access for servicing and deliveries should be on-site.
Estimated timescale	2021/22-2025/26

VR3: Tileyard Studios, Tileyard Road	
Address Tileyard Studios, Tileyard Road, N7 9AH	
Ownership Approximate size of	City & Provincial Properties Investments Limited 8,680sqm
site	0,00034111
Current/previous use	Studio, writing rooms and offices serving the music industry as well as
How the site was identified and relevant planning history	event space and co-working space Pre-application discussions
Allocation and justification	Intensification for industrial uses (B1(c), B2 and B8) to contribute toward the delivery of the strategic priorities for the Spatial Strategy area. Further office floorspace on this site will only be acceptable as part of a hybrid workspace scheme.
Site designations	Vale Royal and Brewery Road Locally Significant Industrial Site
and constraints	Partially within a protected viewing corridor Building baight abould not even of five storage, including lift
Development considerations	 Building height should not exceed five storeys, including lift overruns and plant areas.
Estimated timescale	 Adequate access and servicing arrangements in relation to business/industrial uses should be incorporated into any proposal. Access for servicing and deliveries should be on-site. Upgrades to the wastewater network may be required as a result development on this site (including as a result of cumulative impacts). Developers should engage with Thames Water at the earliest opportunity to determine whether wastewater capacity exists. 2026/27-2030/31
	2020/21-2030/31

	NewWith Roll NewWith Roll O </th
Address	20 Tileyard Road, N7 9AH
Ownership Approximate size of site	Tileyard Estates Limited 517sqm
Current/previous use	Food production factory (B2)
How the site was identified and relevant planning history	Pre-application discussions
Allocation and justification	Retention and intensification for industrial uses (B1(c), B2 and B8) to contribute toward the delivery of the strategic priorities for the Spatial Strategy area. Office floorspace will only be acceptable as part of a hybrid workspace scheme.
Site designations and constraints	 Vale Royal and Brewery Road Locally Significant Industrial Site Within a protected viewing corridor
Development considerations Estimated timescale	 Building height should not exceed five storeys, including lift overruns and plant areas. Adequate access and servicing arrangements in relation to business/industrial uses should be incorporated into any proposal. Access for servicing and deliveries should be on-site. Upgrades to the wastewater network may be required as a result development on this site (including as a result of cumulative impacts). Developers should engage with Thames Water at the earliest opportunity to determine whether wastewater capacity exists. 2021/22-2025/26

VR5: 4 Brandon Road	
Address	4 Brandon Road, N7 9AA
Ownership	VDC Properties Limited
Approximate size of	954sqm
site	
Current/previous use	Business (B1)
How the site was identified and relevant planning history	Pre-application discussions
Allocation and justification	Retention and intensification for industrial uses (B1(c), B2 and B8) to contribute toward the delivery of the strategic priorities for the Spatial Strategy area. Office floorspace will only be acceptable as part of a hybrid workspace scheme.
Site designations and constraints	Vale Royal and Brewery Road Locally Significant Industrial Site
Development considerations	 Building height should not exceed five storeys, including lift overruns and plant areas. Adequate access and servicing arrangements in relation to business/industrial uses should be incorporated into any proposal. Access for servicing and deliveries should be on-site. Upgrades to the wastewater network may be required as a result development on this site (including as a result of cumulative impacts). Developers should engage with Thames Water at the earliest opportunity to determine whether wastewater capacity exists.
Estimated timescale	2021/22-2025/26

VR6: The Fitzpatrick Building, 188 York Way	
Non a sould be a sould	
10 0	10 20 30 40 m Earbane 06 data @ Cover segregate are detabase right 2013
Address	The Fitzpatrick Building, 188 York Way, N7 9AD
Ownership	Deepdale Investment Holdings Limited
Approximate size of	975sqm
site	
Current/previous use How the site was identified and relevant planning history	Business (B1) Planning permission P2016/1999/FUL
Allocation and justification	The site has planning permission for a mix of B1(a) and flexible B1 floorspace.
	Should the site be subject to further amendments or new planning applications, any proposal should seek to retain and intensify industrial uses (B1(c), B2 and B8) to contribute toward the delivery of the strategic priorities for the Spatial Strategy area. Office floorspace will only be acceptable as part of a hybrid workspace scheme.
Site designations and constraints	Vale Royal and Brewery Road Locally Significant Industrial Site
Development considerations	 A building of up to 8 storeys may be appropriate. All proposals which would increase existing heights should address criteria in Policy DH3. Blank elevations should be avoided Improvements to the poor quality public realm should also be incorporated. Opportunities for site assembly with adjacent sites should be investigated to realise greater development opportunities. Upgrades to the wastewater network may be required as a result development on this site (including as a result of cumulative impacts). Developers should engage with Thames Water at the

	 earliest opportunity to determine whether wastewater capacity exists. Upgrades to the existing water network infrastructure may be required as a result of demand anticipated from development on this site (including as a result of cumulative impacts). Developers should engage with Thames Water at the earliest opportunity to determine the specific impact on infrastructure.
Estimated timescale	2021/22-2025/26

VR7: 43-53 Brew	very Road
Address	43-53 Brewery Road, N7 9QH
Ownership	Private ownership
Approximate size of site	1,285sqm
Current/previous use	Storage facilities (B8)
How the site was identified and relevant planning history	Planning application P2018/0136/FUL
Allocation and justification	Retention and intensification for industrial uses (B1(c), B2 and B8) to contribute toward the delivery of the strategic priorities for the Spatial Strategy area. Office floorspace will only be acceptable as part of a hybrid workspace scheme.
Site designations and constraints	 Vale Royal and Brewery Road Locally Significant Industrial Site Partially within a protected viewing corridor Locally listed building nearby at 256 York Way
Development considerations	 Building height should not exceed five storeys, including lift overruns and plant areas Adequate access and servicing arrangements in relation to business/industrial uses should be incorporated into any proposal. Access for servicing and deliveries should be on-site. Upgrades to the wastewater network may be required as a result development on this site (including as a result of cumulative impacts). Developers should engage with Thames Water at the earliest opportunity to determine whether wastewater capacity exists.
Estimated timescale	2021/22-2025/26

VR8: 55-61 Brewery Road		
A D		
Address	55-61 Brewery Road, N7 9QH	
Ownership	Private ownership	
Approximate size of	313sqm	
site	Pusinggo (P1)	
Current/previous use How the site was identified and relevant planning history	Business (B1) Planning permission P2018/1637/FUL	
Allocation and justification	The site has planning permission for the provision of additional B1 floorspace, including B1(c).	
	Should the site be subject to further amendments or new applications, any proposal should seek to retain and intensify industrial uses (B1(c), B2 and B8) to contribute toward the delivery of the strategic priorities for the Spatial Strategy area. Office floorspace will only be acceptable as part of a hybrid workspace scheme.	
Site designations and constraints	 Vale Royal and Brewery Road Locally Significant Industrial Site Within a protected viewing corridor Locally listed building nearby at 256 York Way 	
Development considerations Estimated timescale	 Building height should not exceed five storeys. Adequate access and servicing arrangements in relation to business/industrial uses should be incorporated into any proposal. Access for servicing and deliveries should be on-site. Upgrades to the wastewater network may be required as a result development on this site (including as a result of cumulative impacts). Developers should engage with Thames Water at the earliest opportunity to determine whether wastewater capacity exists. 2021/22-2025/26 	

VR9: Rebond House, 98-124 Brewery Road		
Address	Rebond House, 98-124 Brewery Road, N7 9BG	
Ownership	The City of London	
Approximate size of site	2,191sqm	
Current/previous use	Business, general industrial and storage and distribution uses (B1/B2/B8)	
How the site was identified and relevant planning history	Planning permission P2017/1969/FUL	
Allocation and justification Retention and intensification for industrial uses (B1(c), B2 and I contribute toward the delivery of the strategic priorities for the S Strategy area. Office floorspace will only be acceptable as part hybrid workspace scheme.		
Site designations and constraints	 Vale Royal and Brewery Road Locally Significant Industrial Site Locally listed building nearby at 256 York Way 	
Development considerations	 Building height should not exceed five storeys, including lift overruns and plant areas. Adequate access and servicing arrangements in relation to business/industrial uses should be incorporated into any proposal. Access for servicing and deliveries should be on-site. Upgrades to the wastewater network may be required as a result development on this site (including as a result of cumulative impacts). Developers should engage with Thames Water at the earliest opportunity to determine whether wastewater capacity exists. 	
Estimated timescale	2021/22-2025/26	

VR10: 34 Brando	on Road
Ownership	Private ownership
Approximate size of site	158sqm
Current/previous use	Light industrial (B1(c)) and residential (C3)
How the site was identified and relevant planning history	Planning permission P2017/3495/FUL
Allocation and justification	Retention and intensification for industrial uses (B1(c), B2 and B8) to contribute toward the delivery of the strategic priorities for the Spatial Strategy area. Office floorspace will only be acceptable as part of a hybrid workspace scheme.
Site designations and constraints	Vale Royal and Brewery Road Locally Significant Industrial Site
Development considerations Estimated timescale	 Building height should not exceed five storeys, including lift overruns and plant areas Adequate access and servicing arrangements in relation to business/industrial uses should be incorporated into any proposal. Access for servicing and deliveries should be on-site. Upgrades to the wastewater network may be required as a result development on this site (including as a result of cumulative impacts). Developers should engage with Thames Water at the earliest opportunity to determine whether wastewater capacity exists. 2021/22-2025/26

4 Angel and Upper Street

- 4.1 Policy SP4 of the Local Plan Strategic and Development Management Policies DPD sets out the spatial strategy for the Angel and Upper Street area.
- 4.2 The site allocations in this chapter (listed in Table 4.1 below) have been identified as locations within the Spatial Strategy area where development may come forward over the plan period. These sites can contribute towards the Local Plan's priority development needs and provide opportunity to deliver key spatial objectives set out in policy SP4.
- 4.3 The total number of new homes and amount of office floorspace expected to be delivered by the sites within the Spatial Strategy area is identified in Table 1.2.

Site reference	Site name
AUS1	Royal Bank of Scotland, 40-42 Islington High Street, N1 8EQ
AUS2	Pride Court, 80-82 White Lion Street, N1 9PF
AUS3	Electricity substation, 84-89 White Lion Street, N1 9PF
AUS4	Land at 90-92 White Lion Street, N1 9PF
AUS5	94 White Lion Street (BSG House), N1 9PF
AUS6	Sainsbury's, 31-41 Liverpool Road, N1 0RW
AUS7	1-7 Torrens Street, EC1V 1NQ
AUS8	161-169 Essex Road, N1 2SN
AUS9	10-14 White Lion Street, N1 9PD
AUS10	1-9 White Lion Street, N1 9PD
AUS11	Proposed Collins Theatre, 13-17 Islington Green, N1 2XN
AUS12	Public Carriage Office, 15 Penton Street, N1 9PU
AUS13	N1 Centre, Parkfield Street, N1
AUS14	46-52 Pentonville Road, N1 9HF
AUS15	Windsor Street Car Park, N1 8QF
AUS16	Angel Square, EC1V 1NY

Table 4.1: Angel and Upper Street Spatial Strategy area site allocations

4.4 Figure 4.1 shows the location of the site allocations within the Spatial Strategy area.

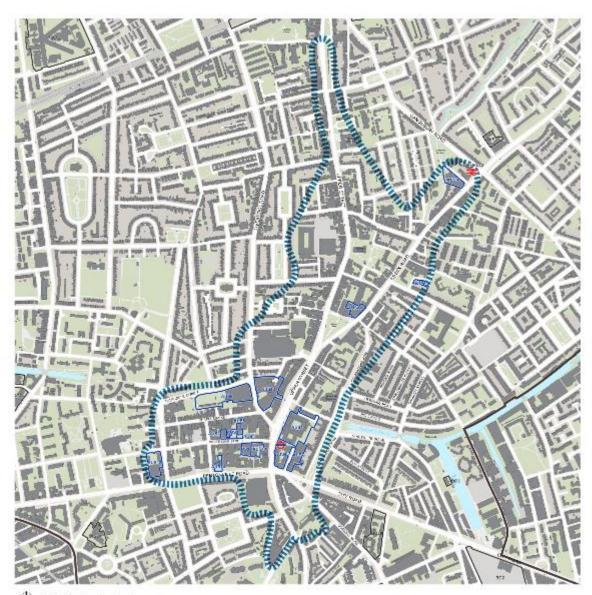


Figure 4.1: Location of Angel and Upper Street Spatial Strategy area site allocations

() Crists Change State (Andrews, 120)

AUS1: Royal Bank of Scotland, Regents House, 40-42 Islington High Street

Address	Royal Bank of Scotland, Regents House, 40-42 Islington High Street, N1 8EQ
Ownership	Prudential Real Estate Investments 1 Limtied (freehold); Various leasehold
Approximate size of site	8,969sqm
Current/previous use	Offices (B1)
How the site was identified and relevant planning history	2013 Site Allocation AUS2
Allocation and justification	Intensification of office use, with active retail uses on the ground floor.
Site designations and constraints	 Angel Town Centre Central Activities Zone (CAZ) Within a protected viewing corridor
	 Archaeological Priority Area: Islington Village (Tier 2) In close proximity to the Angel and Duncan Terrace/Colebrooke Row Conservation Areas In close proximity to Grade II listed buildings on Duncan Terrace and Islington High Street Opposite locally listed buildings at 1, 11-13 Upper Street
Development considerations	 Site is located within a groundwater Source Protection Zone Development should be accompanied by public realm improvements. This could include the public use of the large courtyards if the current building is retained, along with improved pedestrian links through to Torrens Street and City Road away from the traffic at Angel Station.

 Should the re-use of the existing building not take place, any redevelopment should be of high quality. Comprehensive development and master planning of the area to include AUS1, AUS7 and AUS16 is encouraged. This site has been identified by Crossrail 2 as a worksite to construct the potential Angel Crossrail 2 station, and may include the new station entrance. Liaison with Crossrail 2 should take place at an early stage as part of any development proposals for this site. The site crosses or is in close proximity to National Grid's high voltage underground electricity transmission cables. National Grid should be consulted on any development which may affect these cables. The Canal and River Trust should be consulted at an early stage of the development of any proposals for this site in order to avoid any adverse impact on their waterway and associated infrastructure. In particular, development on this site must demonstrate that it will avoid adverse impact of foundations on the
zone of influence around the Islington Tunnel (that runs directly
beneath the site).The site is located in the Angel Cultural Quarter area.
2031/32-2035/36

AUS2: Pride Court, 80-82 White Lion Street	
PARON STREET BANON STRE	10 20 30 40 m
Address	Pride Court, 80-82 White Lion Street, N1 9PF
Ownership	Weldonbrook Limited
Approximate size of	604sqm
site	
Current/previous use	B1 office and C3 residential use
How the site was identified and relevant planning history	Amended allocation (formerly part of AUS4)
Allocation and justification	Intensification of business floorspace.
Site designations	Angel Town Centre
and constraints	Central Activities Zone (CAZ)
	 In close proximity to the Chapel Market/Penton Street Conservation Area
Development considerations	 This site falls within the Crossrail 2 safeguarding limits (March 2015) and was identified in the October 2015 consultation of Crossrail 2 as a worksite to construct Angel Crossrail 2 station. Liaison with Crossrail 2 should take place at an early stage as part of any development proposals for this site. The Canal and River Trust should be consulted at an early stage of the development of any proposals for this site in order to avoid any adverse impact on their waterway. In particular, development of foundations on the zone of influence around the Islington Tunnel (that runs directly beneath the site). Active ground floor frontages are encouraged along White Lion Street. The site is located in the Angel Cultural Quarter area.

	• Upgrades to the wastewater network may be required as a result development on this site (including as a result of cumulative impacts). Developers should engage with Thames Water at the earliest opportunity to determine whether wastewater capacity exists.
Estimated timescale	2021/22-2025/26

AUS3: Electricity substation, 84-89 White Lion Street		
	WHITE LION STREET	
Addross	Electricity substation 94.90 White Lien Street N4.00E	
Address Ownership	Electricity substation, 84-89 White Lion Street, N1 9PF Private ownership	
Approximate size of	653sqm	
site	oooqiii	
Current/previous use	Electricity substation	
How the site was	Amended allocation (formerly part of AUS4)	
identified and		
relevant planning		
history	Development of huginose flagrances	
Allocation and justification	Development of business floorspace.	
Site designations	Angel Town Centre	
and constraints	Central Activities Zone (CAZ)	
	 In close proximity to the Chapel Market/Penton Street 	
	Conservation Area	
Development	Site is located within a groundwater Source Protection Zone	
Development considerations	 This site falls within the Crossrail 2 safeguarding limits (March 2015) and was identified in the October 2015 consultation of Crossrail 2 as a worksite to construct Angel Crossrail 2 station. Liaison with Crossrail 2 should take place at an early stage as part of any development proposals for this site. The Canal and River Trust should be consulted at an early stage of the development of any proposals for this site in order to avoid any adverse impact on their waterway and associated infrastructure. In particular, development on this site must demonstrate that it will avoid adverse impact of foundations on the zone of influence around the Islington Tunnel (that runs directly beneath the site). Active ground floor frontages are encouraged along White Lion Street. 	

	 There is an existing electricity substation on the site. Any development should mitigate impacts on its ongoing operation. The site is located in the Angel Cultural Quarter area. Upgrades to the wastewater network may be required as a result development on this site (including as a result of cumulative impacts). Developers should engage with Thames Water at the earliest opportunity to determine whether wastewater capacity exists.
Estimated timescale	2031/32-2035/36

AUS4: Land at 90-92 White Lion Street		
	WHATE LIGH STREET	
Z 0 3	a 16 34 32 40 m Contains CS data & Crown copyright and database right 2019	
Address	Land at 90-92 White Lion Street, N1 9PF	
Ownership	Schwartz Holdings Limited	
Approximate size of site	240sqm	
Current/previous use	Vacant site	
How the site was identified and relevant planning history	Amended allocation (formerly part of AUS4) and planning permission P2016/0197/FUL	
Allocation and justification	Planning permission P2016/0197/FUL for mixed-use development. Should the site be subject to further amendments or new applications, priority should be for intensification of office uses on upper floors with some active ground floor town centre uses.	
Site designations	Angel Town Centre	
and constraints	Central Activities Zone (CAZ)	
	 In close proximity to the Chapel Market/Penton Street Conservation Area 	
	Site is located within a groundwater Source Protection Zone	
Development considerations	 This site falls within the Crossrail 2 safeguarding limits (March 2015) and was identified in the October 2015 consultation of Crossrail 2 as a worksite to construct Angel Crossrail 2 station. Liaison with Crossrail 2 should take place at an early stage as part of any development proposals for this site. The Canal and River Trust should be consulted at an early stage of the development of any proposals for this site in order to avoid any adverse impact on their waterway and associated infrastructure. In particular, development on this site must demonstrate that it will avoid adverse impact of foundations on the zone of influence around the Islington Tunnel (that runs directly beneath the site). 	

	 Active ground floor frontages are encouraged along White Lion Street. The site is located in the Angel Cultural Quarter area. Upgrades to the wastewater network may be required as a result development on this site (including as a result of cumulative impacts). Developers should engage with Thames Water at the earliest opportunity to determine whether wastewater capacity exists. 	
Estimated timescale	2021/22-2025/26	

AUS5: 94 White Lion Street (BSG House)		
PEL MAYAR		
Address	94 White Lion Street (BSG House), N1 9PF	
Ownership	The Specialist Works Limited	
Approximate size of	643sqm	
site		
Current/previous use	Offices (B1)	
How the site was	Amended allocation (formerly part of AUS4) and planning permission	
identified and	P2015/0704/FUL	
relevant planning history		
Allocation and	Intensification of business use.	
justification		
Site designations	Angel Town Centre	
and constraints	Central Activities Zone (CAZ)	
	 In close proximity to the Chapel Market/Penton Street 	
	Conservation Area	
	Site is located within a groundwater Source Protection Zone	
Development	Part of the site falls within the Crossrail 2 safeguarding limits	
considerations	 (March 2015) and was identified in the October 2015 consultation of Crossrail 2 as a worksite to construct Angel Crossrail 2 station. Liaison with Crossrail 2 should take place at an early stage as part of any development proposals for this site. The Canal and River Trust should be consulted at an early stage of the development of any proposals for this site in order to avoid any adverse impact on their waterway and associated infrastructure. In particular, development on this site must demonstrate that it will avoid adverse impact of foundations on the zone of influence around the Islington Tunnel (that runs directly beneath the site). Active ground floor frontages are encouraged along White Lion 	
	Street.	

	 The site is located in the Angel Cultural Quarter area. Upgrades to the wastewater network may be required as a result development on this site (including as a result of cumulative impacts). Developers should engage with Thames Water at the earliest opportunity to determine whether wastewater capacity exists.
Estimated timescale	2021/22-2025/26

AUS6: Sainsbury's, 31-41 Liverpool Road		
Address	Sainsbury's, 31-41 Liverpool Road, N1 0RW	
Ownership	RBC cees Trustees Limited; London Borough of Islington	
Approximate size of site	8,774sqm	
Current/previous use	Supermarket, car parking and storage units for Chapel Market stallholders	
How the site was identified and relevant planning history	2013 Site Allocation (AUS5) - allocation revised to reflect changing land use requirements of the area	
Allocation and justification	Reproviding/improving retail uses alongside provision of a significant amount of business floorspace which could contribute to meeting strategic office needs. The car park could be utilised for additional development of retail and business floorspace.	
Site designations and constraints	 Angel Town Centre Primary Shopping Area Central Activities Zone (CAZ) Adjacent to the Chapel Market/Penton Street Conservation Area Partially within a protected viewing corridor Partially within Archaeological Priority Area: Islington Village (Tier 2) Site is located within a groundwater Source Protection Zone Opposite to Culpeper Community Garden SINC 	
Development considerations	 Active ground floor frontages are encouraged along Tolpuddle Street and Liverpool Road. Development should maintain/increase permeability between White Conduit St and Tolpuddle Street. Development should reprovide the storage units for Chapel Market stallholders to enable continued effective operation of the market. 	

	• The Canal and River Trust should be consulted at an early stage of the development of any proposals for this site in order to avoid any adverse impact on their waterway and associated infrastructure. In particular, development on this site must demonstrate that it will avoid adverse impact of foundations on the zone of influence around the Islington Tunnel (that runs directly beneath the site).
	 Upgrades to the wastewater network may be required as a result development on this site (including as a result of cumulative impacts). Developers should engage with Thames Water at the earliest opportunity to determine whether wastewater capacity exists.
	• Upgrades to the existing water network infrastructure may be required as a result of demand anticipated from development on this site (including as a result of cumulative impacts). Developers should engage with Thames Water at the earliest opportunity to determine the specific impact on infrastructure.
	The site is located in the Angel Cultural Quarter area.
Estimated timescale	2026/27-2030/31

AUS7: 1-7 Torre	ns Street	
WHITE LIDA S WHITE LIDA S NULLE ROADFENTON 30 0	The first fi	
Address	1-7 Torrens Street, EC1V 1NQ	
Ownership	Tzedokoh Limited; London Underground Limited	
Approximate size of site	2,720sqm	
Current/previous use	Industrial units, old Angel station, arts workshop and café	
How the site was	2013 Site Allocation (AUS6) - allocation revised to reflect changing	
identified and relevant planning history	land use requirements of the area	
Allocation and justification	Refurbishment of the site for town centre uses such as retail, offices, cultural and community uses. The existing arts spaces should be retained.	
Site designations	Angel Town Centre	
and constraints	Central Activities Zone (CAZ)	
	In a close proximity to the Duncan Terrace/Colebrooke Row, Angel	
	and New River Conservation Areas	
	 Adjacent to Grade II listed buildings at 2-14 Duncan Terrace Archaeological Priority Area: Islington Village (Tier 2) 	
	 Within a protected viewing corridor 	
	 Site is located within a groundwater Source Protection Zone 	
Development	 Comprehensive development and master planning of the area to 	
considerations	include AUS1, AUS7 and AUS16 is encouraged.	
	Active ground floor frontages should be provided along Torrens	
	Street.	
	 The site has some residual contamination from the previous use of 7 Terrors Street as a motel plating works, which would need to be 	
	7 Torrens Street as a metal plating works, which would need to be remediated.	
	 The site falls within the Crossrail 2 safeguarding limits and was 	
	identified as an Area of Surface Interest (March 2015). Part of the site was also identified in the October 2015 consultation of	

	Crossrail 2 as a worksite to construct Angel Crossrail 2 station. Liaison with Crossrail 2 should take place at an early stage as part
	 of any development proposals for this site. The Canal and River Trust should be consulted at an early stage of the development of any proposals for this site in order to avoid any adverse impact on their waterway and associated infrastructure. In particular, development on this site must demonstrate that it will avoid adverse impact of foundations on the zone of influence around the Islington Tunnel (that runs directly beneath the site).
	 The old Angel station building contains essential power and other equipment related to the operation of the London Underground. Any development should mitigate impacts on this equipment. Upgrades to the wastewater network may be required as a result
	development on this site (including as a result of cumulative impacts). Developers should engage with Thames Water at the earliest opportunity to determine whether wastewater capacity exists.
Estimated timescale	The site is located in the Angel Cultural Quarter area. 2026/27-2030/31

<section-header></section-header>	
Address	161-169 Essex Road, N1 2SN
Ownership	Resurrection Manifestations
Approximate size of site	2,526sqm
Current/previous use	Former cinema and bingo hall (D2). Temporary permission for use for religious worship purposes (D1) has expired.
How the site was identified and relevant planning history	2013 Site Allocation (AUS7) and planning applicationP2016/3310/FUL
Allocation and justification	A mix of retail, culture and leisures uses are considered suitable on this site. There is an opportunity to develop the car park in the rear of the site; any development on this part of the site should prioritise business floorspace, particularly offices
Site designations and constraints	 Angel Town Centre Grade II* listed building Partially within Canonbury Conservation area Partially within Archaeological Priority Area: New River and New River Head (Tier 2) In close proximity to the Astey's Row playground, Astey's Row Rock Garden and Canonbury Garden public open spaces In close proximity to New River Walk) SINC Site is located within a groundwater Source Protection Zone
Development considerations Estimated timescale	 Upgrades to the wastewater network may be required as a result development on this site (including as a result of cumulative impacts). Developers should engage with Thames Water at the earliest opportunity to determine whether wastewater capacity exists. The site is located in the Angel Cultural Quarter area. 2021/22-2025/26

AUS9: 10-14 Wh	ite Lion Street
Address	10-14 White Lion Street, N1 9PD
Ownership	Powderworth Limited
Approximate size of	1,321sqm
site	
Current/previous use	Temporary D1 use, previously office (B1)
How the site was identified and relevant planning history	Planning application P2017/0297/FUL (granted subject to completion of legal agreement, January 2018)
Allocation and justification	Intensification of business use
Site designations	Angel Town Centre
and constraints	Central Activities Zone (CAZ)
	Adjacent to Archaeological Priority Area: Islington Village (Tier 2) Site is leasted within a groundwater Source Protection Zana
Dovelopment	Site is located within a groundwater Source Protection Zone The site falls within the Crossrall 2 sefectuarding limits (March
Development considerations	 The site falls within the Crossrail 2 safeguarding limits (March 2015). Liaison with Crossrail 2 should take place at an early stage as part of any development proposals for this site. The site crosses or is in close proximity to National Grid's high voltage underground electricity transmission cables. National Grid should be consulted on any development which may affect these
	 cables. The Canal and River Trust should be consulted at an early stage of the development of any proposals for this site in order to avoid any adverse impact on their waterway and associated infrastructure. In particular, development on this site must demonstrate that it will avoid adverse impact of foundations on the zone of influence around the Islington Tunnel (that runs directly beneath the site).

	Active ground floor frontages are encouraged along White Lion Street.
	• Upgrades to the wastewater network may be required as a result development on this site (including as a result of cumulative impacts). Developers should engage with Thames Water at the earliest opportunity to determine whether wastewater capacity exists.
	 The site is located in the Angel Cultural Quarter area.
Estimated timescale	2021/22-2025/26

AUS10: 1-9 Whit	e Lion Street		
	WHITE LION STREET		
	ANGEL MEWS ANGEL MEWS 2 30 40 m Critin 06 die © Criver caprifier and dietawer ref 2014		
Address	1-9 White Lion Street, N1 9PD		
Ownership	Hatton Garden Properties Limited		
Approximate size of site	1,588sqm		
Current/previous use	B1 (a), B1(c), A3		
How the site was identified and relevant planning history	Planning permission P2016/4721/FUL		
Allocation and justification	Intensification of business use		
Site designations and constraints	 Angel Town Centre Central Activities Zone (CAZ) Archaeological Priority Area: Islington Village (Tier 2) Adjacent to the Angel Conservation Area In close proximity to local landmarks on Islington High Street - the Cinema Tower and Angel Corner House Dome Adjacent to Grade II listed building at 13 Islington High Street Adjacent to locally listed buildings at 23 & 9 Islington High Street Within a protected viewing corridor Site is located within a groundwater Source Protection Zone 		
Development considerations	 The site falls within the Crossrail 2 safeguarding limits and was identified as an Area of Surface Interest (March 2015). Liaison with Crossrail 2 should take place at an early stage as part of any development proposals for this site. The site crosses or is in close proximity to National Grid's high voltage underground electricity transmission cables. National Grid should be consulted on any development which may affect these cables. 		

AUS11: Proposed Collins Theatre, 13-17 Islington Green STREET uppen, Address Proposed Collins Theatre, 13-17 Islington Green, N1 2XN Berjava UK Investment and Development Ltd Ownership Approximate size of 2,064sqm site Current/previous use Site developed for residential, retail and theatre use (not yet operational) Planning permission references P000205, P080108 and How the site was P2015/4636/S73 identified and relevant planning history Allocation and Protection of the site's cultural role and bringing the permitted theatre iustification into use Site designations Angel Town Centre • and constraints Archaeological Priority Area: Islington Village (Tier 2) Partially within the Angel Conservation Area In close proximity to the Duncan Terrace/Colebrooke Row and • Upper Street (North) Conservation Areas The site comprises locally listed buildings at 15-17 Islington Green • and adjacent to others at 13 & 14 Islington Green Opposite Grade II listed buildings • In close proximity to Islington Green open space; and Andersons Square Gardens open space and SINC Site is located within a groundwater Source Protection Zone • Development Work with the Council and the Theatres Trust must be carried out • considerations from an early stage of development to help ensure the future viability of the space as a theatre. Future development should activate the street scene and ensure a positive relationship with Essex Road. The site is located in the Angel Cultural Quarter area. 2021/22-2025/26 Estimated timescale

AUS12: Public Carriage Office, 15 Penton Street		
COREGAL STATE COREGAL STATE PENTOWALE 20 0	ATTOMINILE ROAD ROAD ATTOMINILE ROAD ATTOMINILE ROAD ATTOMINICATION A	
Address	Public Carriage Office, 15 Penton Street, N1 9PU	
Ownership	Transport for London	
Approximate size of	3,495sqm	
site		
Current/previous use	Offices (B1)	
How the site was identified and relevant planning history	GLA SHLAA Call for Sites 2017	
Allocation and justification	Mixed-use development for re-provision and intensification of business floorspace with an element of residential uses	
Site designations and constraints	 Angel Town Centre Central Activities Zone (CAZ) Northdown Street Priority Employment Location Adjacent to Chapel Market/Penton Street Conservation Area In close proximity to locally listed buildings at 96, 108, 116 Pentonville Road and 18, 10 Penton Street In close proximity to Claremont Square Reservoir SINC Within a protected viewing corridor 	
Development considerations	 The site falls within the Crossrail 2 safeguarding limits and was identified as an Area of Surface Interest (March 2015). Liaison with Crossrail 2 should take place at an early stage as part of any development proposals for this site. The site is located in the Angel Cultural Quarter area. 	
Estimated timescale	2031/32-2035/36	

AUS13: N1	Centre,	Parkfield	Street
	· · · · · · · ,		

ldress	N1 Centre, Parkfield Street, N1
wnership	Pec Parkfield Limited
proximate size of	7,406sqm
e	
urrent/previous use	Retail, leisure, car parking and public space
ow the site was	Planning application P2017/2964/FUL

Address	N1 Centre, Parkfield Street, N1	
Ownership	Pec Parkfield Limited	
Approximate size of site	7,406sqm	
Current/previous use	Retail, leisure, car parking and public space	
How the site was identified and relevant planning history	Planning application P2017/2964/FUL	
Allocation and justification	Protection and enhancement of the open space with some intensification of retail	
Site designations and constraints	 Angel Town Centre Primary Shopping Area Central Activities Zone (CAZ) Within a protected viewing corridor Archaeological Priority Area: Islington Village (Tier 2) In close proximity to Barnsbury, Angel and Chapel Market/Penton Street Conservation Areas Adjacent to Grade II listed buildings at 15-24 Bromfield Street and locally listed buildings on Upper Street The site contains the N1 Centre Open Space Site is located within a groundwater Source Protection Zone 	
Development considerations	 Development proposals must protect the N1 Centre open space and enhance its functionality. Any change that results in a net loss in the open space will be resisted. The Canal and River Trust should be consulted at an early stage of the development of any proposals for this site in order to avoid any adverse impact on their waterway and associated infrastructure. In particular, development on this site must demonstrate that it will avoid adverse impact of foundations on the 	

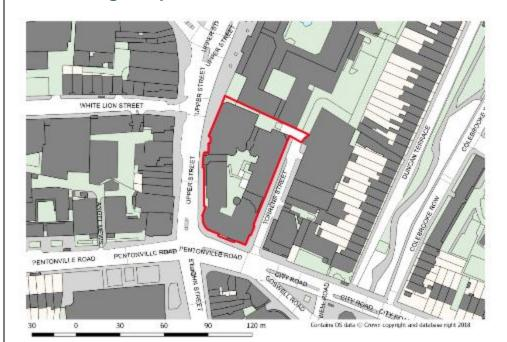
	 zone of influence around the Islington Tunnel (that runs directly beneath the site). The site crosses or is in close proximity to National Grid's high voltage underground electricity transmission cables. National Grid should be consulted on any development which may affect these cables. Upgrades to the wastewater network may be required as a result development on this site (including as a result of cumulative impacts). Developers should engage with Thames Water at the earliest opportunity to determine whether wastewater capacity exists. The site is located in the Angel Cultural Quarter area.
Estimated timescale	2021/22-2025/26

AUS14: 46-52 Pe	entonville Road
ENTORYULLE ROAD	
Address	46-52 Pentonville Road, N1 9HF
Ownership	Private ownership
Approximate size of	1,011sqm
site	
Current/previous use	Offices (B1)
How the site was identified and relevant planning history	Planning application P2017/3100/FUL
Allocation and	The site has planning permission P2017/3100/FUL for intensification
justification	of business and business related education uses.
	Should the site be subject to further amendments or new applications should prioritise business floorspace.
Site designations	Angel Town Centre
and constraints	Central Activities Zone (CAZ)
	Baron Street Priority Employment Location
	New River Conservation Area Dent of the site, 40 Denterville Dead, is lead hy listed
	Part of the site, 46 Pentonville Road, is locally listed Adjacent to Crede II listed buildings at 24 44c Deptenville Road
	 Adjacent to Grade II listed buildings at 34-44a Pentonville Road. Partially within a protocted viewing corridor.
	 Partially within a protected viewing corridor Site is located within a groundwater Source Protection Zone
Development	 The site falls within the Crossrail 2 safeguarding limits (March
considerations	2015). Liaison with Crossrail 2 should take place at an early stage
	as part of any development proposals for this site.
	 The site is located in the Angel Cultural Quarter area.
	Upgrades to the wastewater network may be required as a result
	development on this site (including as a result of cumulative
	impacts). Developers should engage with Thames Water at the

	earliest opportunity to determine whether wastewater capacity exists.
Estimated timescale	2021/22-2025/26

AUS15: Windsor Street Car Park		
Trivoncu Strategy	NYNGSAY STREET Nordense street 20 20 20 40 Totas 15. das 4: Ottas to datases oft 2015	
Address	Windsor Street Car Park, N1 8QF	
Ownership	London Borough of Islington	
Approximate size of site	698sqm	
Current/previous use	Car Park	
How the site was identified and relevant planning history	Planning permission P2017/3493/FUL	
Allocation and justification	Residential development. The site has planning permission for the development of an 11-bedroom supported living scheme for people with learning disabilities.	
Site designations and constraints	 Archaeological Priority Area: Islington Village (Tier 2) Adjacent to the Duncan Terrace/Colebrooke Row Conservation Area Adjacent to locally listed buildings at 8-19 Packington Street Site is located within a groundwater Source Protection Zone 	
Development considerations	 Upgrades to the wastewater network may be required as a result development on this site (including as a result of cumulative impacts). Developers should engage with Thames Water at the earliest opportunity to determine whether wastewater capacity exists, including providing information on the phasing of any proposed new housing. 	
Estimated timescale	2021/22-2025/26	

AUS16: Angel Square



Address	Angel Square, EC1V 1NY
Ownership	Derwent London
Approximate size of	3,661sqm
site	
Current/previous use	Offices (B1)
How the site was	Adjacent to Crossrail 2 proposals for Angel
identified and	
relevant planning	
history	
Allocation and	Intensification of office use
justification	
Site designations	Angel Town Centre
and constraints	Central Activities Zone (CAZ)
	Within a protected viewing corridor
	Archaeological Priority Area: Islington Village (Tier 2)
	 In close proximity to the Angel, Duncan Terrace/Colebrooke Row and New River Conservation Areas
	 In close proximity to two local landmarks on Islington High Street - the Cinema Tower and Angel Corner House Dome
	 Opposite to Grade II listed buildings at 1, 7, 13 Islington High Street and locally listed buildings at 9, 23 Islington High Street
	Site is located within a groundwater Source Protection Zone
Development considerations	 Comprehensive development and master planning of the area to include AUS1, AUS7 and AUS16 is encouraged.
	 Development should seek improvements to the building facade and aim to achieve more positive relationship with Islington High Street.
	 Improvements to permeability between Islington High Street and Torrens Street, taking account of level changes.

	 This site falls within the Crossrail 2 safeguarding limits (March 2015). Liaison with Crossrail 2 should take place at an early stage as part of any development proposals for this site. The Canal and River Trust should be consulted at an early stage of the development of any proposals for this site in order to avoid any adverse impact on their waterway and associated infrastructure. In particular, development on this site must demonstrate that it will avoid adverse impact of foundations on the zone of influence around the Islington Tunnel (that runs directly beneath the site). The site is located in the Angel Cultural Quarter area. Upgrades to the wastewater network may be required as a result development on this site (including as a result of cumulative impacts). Developers should engage with Thames Water at the earliest opportunity to determine whether wastewater capacity exists.
Estimated timescale	2031/32-2035/36

5 Nag's Head and Holloway

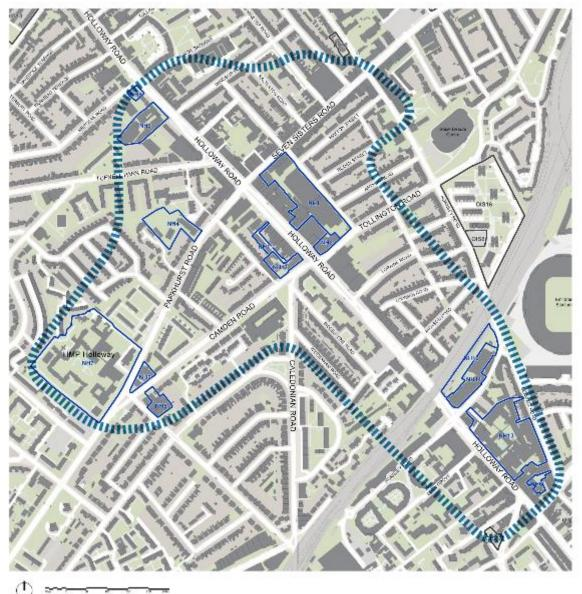
- 5.1 Policy SP5 of the Local Plan Strategic and Development Management Policies DPD sets out the spatial strategy for the Nag's Head and Holloway area.
- 5.2 The site allocations in this chapter (listed in Table 5.1 below) have been identified as locations within the Spatial Strategy area where development may come forward over the plan period. These sites can contribute towards the Local Plan's priority development needs and provide opportunity to deliver key spatial objectives set out in policy SP5.
- 5.3 The total number of new homes and amount of office floorspace expected to be delivered by the sites within the Spatial Strategy area is identified in Table 1.2.

Site reference	Site name
NH1	Morrison's supermarket and adjacent car park, 10 Hertslet Road, and 8-32 Seven Sisters Road, N7 6AG
NH2	368-376 Holloway Road (Argos and adjoining shops), N7 6PN
NH3	443-453 Holloway Road, N7 6LJ
NH4	Territorial Army Centre, 65-69 Parkhurst Road, N7 0LP
NH5	392A Camden Road and 1 Hillmarton Road, N7 and 394 Camden Road, N7
NH6	11-13 Benwell Road, N7 7BL
NH7	Holloway Prison, Parkhurst Road, N7 0NU
NH8	457-463 Holloway Road, N7 6LJ
NH9	Islington Arts Factory, Parkhurst Road, N7 0SF
NH10	45 Hornsey Road (including land and railway arches 1-21 to rear), N7 7DD and 252 Holloway Road, N7 6NE
NH11	Mamma Roma, 377 Holloway Road, N7 0RN
NH12	379-391 Camden Road and 341-345 Holloway Road
NH13	166-220 Holloway Road, N7
NH14	236-250 Holloway Road, N7 6PP and 29 Hornsey Road, N7 7DD

Table 5.1: Nag's Head and Holloway Spatial Strategy area site allocations

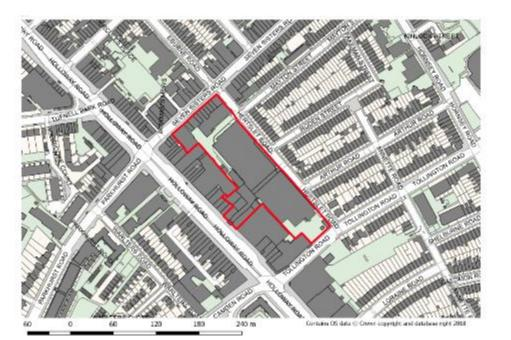
5.4 Figure 5.1 shows the location of the site allocations within the Spatial Strategy area.

Figure 5.1: Location of Nag's Head and Holloway Spatial Strategy area site allocations



N Contains 25 case 2 Crown copy gran are transmering 2016

NH1: Morrison's supermarket and adjacent car park, 10 Hertslet Road, and 8-32 Seven Sisters Road



Address	Morrison's supermarket and adjacent car park, 10 Hertslet Road, and 8-32 Seven Sisters Road, N7 6AG
Ownership	Islington Holdings No. 2 Limited and mixed private ownership
Approximate size of site	16,015sqm
Current/previous use	Retail, car park, snooker club and covered market
How the site was identified and relevant planning history	2013 Site Allocation (NH1)
Allocation and justification	The site has potential for a significant retail-led mixed-use development, with provision of improved retail provision (in terms of quantum and quality) as well as a significant amount of new office floorspace; residential accommodation may be acceptable on the upper floors, subject to amenity issues being addressed. Existing site permeability through to Seven Sisters Road and the maket should be maintained. Retention and enhancement of the covered market will be supported.
Site designations and constraints	 Nag's Head Town Centre Primary Shopping Area Opposite Grade II listed buildings (458 Holloway Road and 1 Seven Sisters Road). In close proximity to a number of locally listed buildings (including 382-400 Holloway Road; 410-434 Holloway Road; 456 Holloway Road; 34 Seven Sisters Road and 84 Mayton Street)
Development considerations	 New development will be expected to mitigate impacts on the transport network. Opportunities exist for related public realm improvements in the town centre, including an active frontage to Hertslet Road (subject)

 open space, and pedestrian routes. Improved permeability is encouraged between Holloway Road, Seven Sisters Road and Hertslet Road. The Islington Tall Buildings Study suggests that the site at 8-32 Seven Sisters Road and backland on Hertslet Road offers an opportunity for the development of a local landmark building of u to 15 storeys (46m) in height. A tall building should provide a 		
 main retail streets, Seven Sisters Road and Holloway Road. It should be set back from the Seven Sisters Road frontage to avo overdominating the street, and respond appropriately to the lister building opposite. Any redevelopment should investigate measures to mitigate impacts on the ongoing operation of existing businesses includin Morrison's. Upgrades to the wastewater network may be required as a resu development on this site (including as a result of cumulative impacts). Developers should engage with Thames Water at the 		 encouraged between Holloway Road, Seven Sisters Road and Hertslet Road. The Islington Tall Buildings Study suggests that the site at 8-32 Seven Sisters Road and backland on Hertslet Road offers an opportunity for the development of a local landmark building of up to 15 storeys (46m) in height. A tall building should provide a notable height accent, marking the intersection between the two main retail streets, Seven Sisters Road and Holloway Road. It should be set back from the Seven Sisters Road frontage to avoid overdominating the street, and respond appropriately to the listed building opposite. Any redevelopment should investigate measures to mitigate impacts on the ongoing operation of existing businesses including Morrison's. Upgrades to the wastewater network may be required as a result development on this site (including as a result of cumulative impacts). Developers should engage with Thames Water at the
earliest opportunity to determine whether wastewater capacity exists, including providing information on the phasing of any proposed new housing.		earliest opportunity to determine whether wastewater capacity exists, including providing information on the phasing of any
Estimated timescale 2021/22-2025/26	Estimated timescale	

NH2: 368-376 Ho	Selloway Road
Ownership	Poppy Investments Limited; K/S Habro-Islington and multiple leasehold interests
Approximate size of site Current/previous use How the site was identified and relevant planning	1,741sqm Retail (A1) 2013 Site Allocation (NH2)
history Allocation and justification	Retail at ground floor level, with business and residential uses above. This is a prominent site located in the heart of the Nag's Head Town Centre
Site designations and constraints	 Nag's Head Town Centre Primary Shopping Area In close proximity to locally listed buildings at 382-400 Holloway Road
Development considerations	 Active frontages should be provided fronting Tollington Road and Holloway Road. Development should contribute to an improved public realm along Holloway Road and at the junction of Tollington Road. The Islington Tall Buildings Study suggests that site offers an opportunity for the development of a local landmark building of up to 15 storeys (46m) in height as part of a comprehensive mixed- use development of the Argos Store and land to the back of Tollington Road up to Hertslet Road. A tall building here should mark the intersection between Tollington Road and Holloway Road and the southern extent of the town centre core. The tall building should be situated on the corner, where it can terminate the vista

	 along Camden Road and Tollington Road as a landmark in town centre. Space for retail servicing should be shared with existing retail uses. Upgrades to the wastewater network may be required as a result development on this site (including as a result of cumulative impacts). Developers should engage with Thames Water at the earliest opportunity to determine whether wastewater capacity exists, including providing information on the phasing of any proposed new housing.
Estimated timescale	2021/22-2025/26

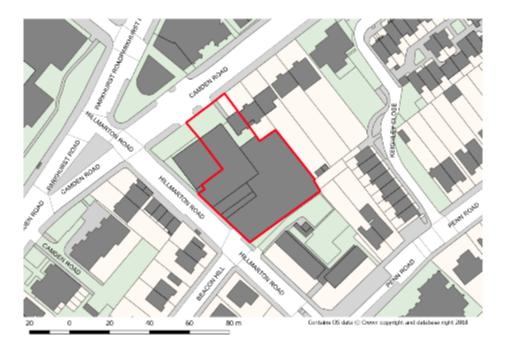
NH3: 443-453 Holloway Road



Address	443-453 Holloway Road, N7 6LJ
Ownership	Skylla Properties Limited; Safestore Properties Limited
Approximate size of	5,861sqm
site	
Current/previous use	Arts/cultural uses (D1), business uses (B1/B8)
How the site was identified and relevant planning history	2013 Site Allocation (NH4) and planning permission P2013/3213/FUL (now lapsed). New planning application P2018/1812/FUL (yet to be determined)
Allocation and justification	Site is considered suitable for intensification of business uses (including office and warehouse use), and commercial uses along Holloway Road. Existing arts/cultural uses.should be retained.
Site designations	 443-445 Holloway Road is a locally listed building.
and constraints	Mercers Road/Tavistock Terrace Conservation Area.
	Holloway Road North Priority Employment Location
	Adjacent to Archaeological Priority Area: Moated Manor House for Barnsbury Manor (Tier 2)
Development considerations	• An active frontage should be provided at ground floor level fronting Holloway Road.
	• The locally listed building (443-445 Holloway Road) should be retained.
	• Public realm improvements on Holloway Road are encouraged.
	• Upgrades to the wastewater network may be required as a result
	development on this site (including as a result of cumulative
	impacts). Developers should engage with Thames Water at the
	earliest opportunity to determine whether wastewater capacity
	exists.
Estimated timescale	2021/22-2025/26

NH4: Territorial Army Centre, 65-69 Parkhurst Road	
Address	Territorial Army Centre, 65-69 Parkhurst Road, N7 0LP
Ownership	Parkhurst Road Limited
Approximate size of site	6,894sqm
Current/previous use	Territorial Army Centre
How the site was identified and relevant planning history	2013 Site Allocation (NH5) and refused planning applications
Allocation and justification	Residential development, subject to the satisfactory resolution of amenity issues to neighbouring residential properties. Any proposal should ensure continued Ministry of Defence use on part of the site (for cadets).
Site designations and constraints	 Adjacent to Hillmarton Conservation Area Adjacent to locally listed building (63 Parkhurst Road) and in close proximity to other locally listed buildings (51-57 Parkhurst Road)
Development considerations Estimated timescale	 Upgrades to the wastewater network may be required as a result development on this site (including as a result of cumulative impacts). Developers should engage with Thames Water at the earliest opportunity to determine whether wastewater capacity exists, including providing information on the phasing of any proposed new housing. 2021/22-2025/26
	2021/22-2020/20

NH5: 392A Camden Road and 1 Hillmarton Road, N7 and 394 Camden Road



Address	392A Camden Road and 1 Hillmarton Road, N7 and 394 Camden Road, N7
Ownership	Renpark Limited; Embankment Building and Development Limited
Approximate size of site	1,722sqm
Current/previous use	Vehicle repair depot (B2) in single storey building, meat packing centre and warehouse (B8)
How the site was identified and relevant planning history	2013 Site Allocation (NH9). Extant planning permission for 392A Camden Road and 1 Hillmarton Road (permission references P121287 and P121288)
Allocation and justification	Redevelopment to provide mixed-use residential and business use. These roughly L-shaped plots of land should be considered as a cohesive scheme to enable the introduction of housing and retain employment at these under-utilised sites.
Site designations and constraints	 Hillmarton Conservation Area In close proximity to Camden Road New Church Tower and Spire, a local landmark Camden Road/Parkhurst Road Priority Employment Location
Development considerations	 There is a need for a consistent design approach between the sites, which together form a shared internal courtyard to provide amenity space for both developments. These sites benefit from frontages on to Camden Road and Hillmarton Road with the opportunity for both to better engage with the street and the surrounding public realm. The site crosses or is in close proximity to National Grid's high water a underground electricity transmission endogs.
	voltage underground electricity transmission cables. National Grid should be consulted on any development which may affect these cables.

	 Upgrades to the wastewater network may be required as a result development on this site (including as a result of cumulative impacts). Developers should engage with Thames Water at the earliest opportunity to determine whether wastewater capacity exists, including providing information on the phasing of any proposed new housing. Upgrades to the existing water network infrastructure may be required as a result of demand anticipated from development on this site (including as a result of cumulative impacts). Developers should engage with Thames Water at the earliest opportunity to determine the specific impact on infrastructure.
Estimated timescale	2021/22-2025/26

NH6: 11-13 Benwell Road		
by the second se		
Address	11-13 Benwell Road, N7 7BL	
Ownership	Clearwell Creek Properties Limited	
Approximate size of site	1,315sqm	
Current/previous use	Vacant warehouse formerly in business (B1) use	
How the site was identified and relevant planning history	2013 Site Allocation (HC4)	
Allocation and	Retention and re-provision of business floorspace; an element of	
justification	residential may be acceptable.	
Site designations	St Mary Magdalene Conservation Area	
and constraints	Locally listed building nearby at 146-152 Holloway Road	
Development considerations	 The site frontage forms a narrow infill to the adjacent buildings facing Benwell Road, while the vast majority is a backland site enclosed by existing neighbouring buildings. Constraints posed by the physical boundaries and the neighbouring uses, plus limited access to the site, mean that significant alteration may be challenging. Site assembly with adjacent industrial sites could ensure better access and the provision of amenity space. Upgrades to the wastewater network may be required as a result development on this site (including as a result of cumulative impacts). Developers should engage with Thames Water at the earliest opportunity to determine whether wastewater capacity exists, including providing information on the phasing of any proposed new housing. 	
Estimated timescale	2021/22-2025/26	

NH7: Holloway Prison, Parkhurst Road

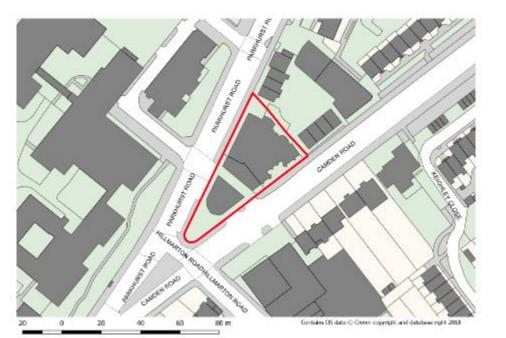


Address	Holloway Prison, Parkhurst Road, N7 0NU
Ownership	Ministry of Justice
Approximate size of	39,791sqm
site	
Current/previous use	Prison (C2A)
How the site was	GLA SHLAA Call for Sites 2017 and discussions with the Ministry of
identified and	Justice
relevant planning	
history	
Allocation and	Residential-led development with community uses (including a
justification	women's centre building), open space and an energy centre.
Site designations	In close proximity to the Hillmarton Conservation Area
and constraints	The western portion of the site falls within protected viewing
	corridors
	The local landmark of the Camden Road New Church Tower and
	Spire is directly opposite the site
Development considerations	 The adopted Holloway Prison Site SPD provides detailed guidance on the development considerations and must be read alongside this allocation. The SPD will be given very significant weight in terms of any future determination on the site.
	 This site is a key site in terms of meeting local need for genuinely affordable housing, particularly in terms of securing social rented housing.
	• The implementation of future development should be phased in a way that minimises disruption to existing and future residents in the area, with essential infrastructure such as open spaces and community facilities completed prior to residential occupation of the site.
	 Upgrades to the wastewater network may be required as a result development on this site (including as a result of cumulative

	 impacts). Developers should engage with Thames Water at the earliest opportunity to determine whether wastewater capacity exists, including providing information on the phasing of any proposed new housing. Upgrades to the existing water network infrastructure may be required as a result of demand anticipated from development on this site (including as a result of cumulative impacts). Developers should engage with Thames Water at the earliest opportunity to determine the specific impact on infrastructure.
Estimated timescale	2026/27-2030/31, with potential to deliver the initial phase in 2023/24.

NH8: 457-463 Ho	olloway Road
	the second secon
Address	457-463 Holloway Road, N7 6LJ
Ownership	Metdist Enterprises Limited
Approximate size of site	808sqm
Current/previous use	Offices (B1)
How the site was identified and relevant planning history	Planning application P2016/3157/FUL (refused)
Allocation and justification	Retention and sensitive refurbishment of this locally listed building to provide employment and residential uses.
Site designations and constraints	 457 and 463 Holloway Road are locally listed buildings. Mercers Road/Tavistock Terrace Conservation Area Prioirity Employment Location
Development considerations	 The building is currently in a state of disrepair, with various inappropriate and unsympathetic additions/actions which affect and detract from the buildings contribution to the conservation area. Proposals should ensure these issues are addressed, respecting the local listing. Upgrades to the wastewater network may be required as a result development on this site (including as a result of cumulative impacts). Developers should engage with Thames Water at the
Estimated timescale	earliest opportunity to determine whether wastewater capacity exists, including providing information on the phasing of any proposed new housing. 2021/22-2025/26

NH9: Islington Arts Factory, 2 and 2a Parkhurst Road



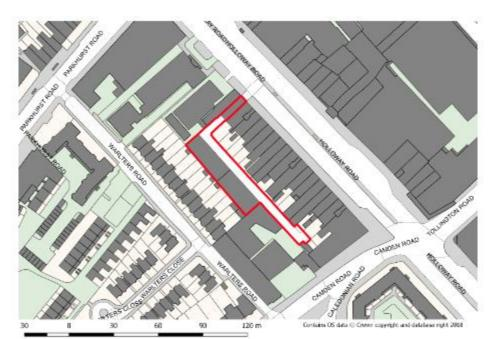
Address	Islington Arts Factory, 2 and 2a Parkhurst Road, N7 0SF	
Ownership	The City of London	
Approximate size of	1,803sqm	
site		
Current/previous use	Community space, storage (D1/B8)	
How the site was	Planning application P2015/0330/FUL	
identified and		
relevant planning		
history		
Allocation and	Provision of replacement community floorspace, residential use and	
justification	an element of office floorspace.	
Site designations	Hillmarton Conservation Area	
and constraints	The site includes Camden Road New Church Tower and Spire, a	
	local landmark	
	Camden Road/Parkhurst Road Priority Employment Location	
	Grade II listed former Verger's Cottage	
Development considerations	 A replacement facility for the Islington Arts Factory should be provided. 	
	 High quality residential accommodation must be provided, which considers the context of the road/traffic junction and provides noise mitigation. 	
	 Upgrades to the wastewater network may be required as a result development on this site (including as a result of cumulative impacts). Developers should engage with Thames Water at the 	
	earliest opportunity to determine whether wastewater capacity exists, including providing information on the phasing of any proposed new housing.	
	 Upgrades to the existing water network infrastructure may be required as a result of demand anticipated from development on this site (including as a result of cumulative impacts). Developers 	

	should engage with Thames Water at the earliest opportunity to
	determine the specific impact on infrastructure.
Estimated timescale	2021/22-2025/26

NH10: 45 Hornsey Road and 252 Holloway Road		
Address	45 Hornsey Road (including land and railway arches 1-21 to rear), N7 7DD and 252 Holloway Road, N7 6NE	
Ownership	Ashburton Trading Limited	
Approximate size of site	5,167sqm	
Current/previous use	Storage and distribution floorspace (B8)	
How the site was identified and relevant planning history	Amended allocation (formerly part of 2013 Site Allocation HC3)	
Allocation and justification	Site suitable for redevelopment for conventional housing; given its location adjacent to London Metropolitan University, 45 Hornsey Road may be also considered as a site suitable for student accommodation. Commercial uses, particularly light industrial uses, should be maintained under the railway arches.	
Site designations and constraints	 Opposite Arsenal Podium designated open space Partially within a protected viewing corridor 	
Development considerations	 The Islington Tall Buildings Study suggests that the northeastern corner of the site (adjacent to the roundabout) offers an opportunity for the development of a local landmark building of up to a height of 12 storeys (37m). Any development would need to find an appropriate response to, and be clearly subordinate to, the adjacent Emirates Stadium, which remains the principal landmark in this location. It would also need to respond sensitively to the residential environment directly to the north of the railway tracks. Previous applications for a tall building on this site (16 storeys and 24/25 storeys) were refused on appeal. A pedestrian through-route from Holloway Road to Hornsey Road/Benwell Road would be desirable, encouraging greater connectivity between the Emirates Stadium and Holloway Road. 	

	• The design should retain clear views of, and be clearly subordinate to, the Emirates Stadium.
	• The proximity of the site to the busy Holloway Road and railway
	tracks mean that the design of conventional residential and/or student accommodation should address and mitigate noise and air quality issues. Any development proposals on or near the railway should involve early consultation with Network Rail and Transport for London to ensure the appropriate reserves adjacent to the railway viaduct, servicing and access arrangements are maintained.
	 Development will be expected to contribute to improving the public realm, particularly the current poor physical environment along Hornsey Road. Active uses should be provided fronting on to Holloway Road/Hornsey Road.
	• Upgrades to the wastewater network may be required as a result development on this site (including as a result of cumulative impacts). Developers should engage with Thames Water at the earliest opportunity to determine whether wastewater capacity exists, including providing information on the phasing of any proposed new housing.
	 Upgrades to the existing water network infrastructure may be required as a result of demand anticipated from development on
	this site (including as a result of cumulative impacts). Developers
	should engage with Thames Water at the earliest opportunity to determine the specific impact on infrastructure.
Estimated timescale	2021/22-2025/26

NH11: Mamma Roma, 377 Holloway Road

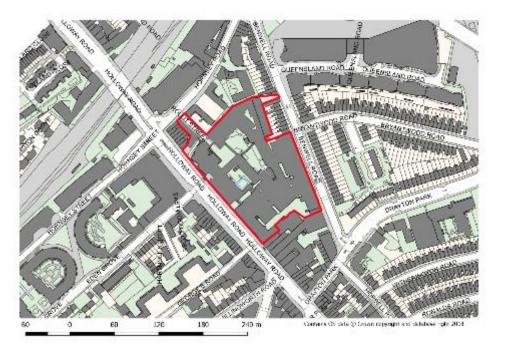


Address	Mamma Roma, 377 Holloway Road, N7 0RN
Ownership	Mamma Roma Limited
Approximate size of	747sqm
site	
Current/previous use	Business/storage (B1/B8)
How the site was	Site identified through discussions with the Nag's Head Town Centre
identified and	Manager
relevant planning	
history	
Allocation and	Intensification for business use. Replacement warehouse space with
justification	opportunity to provide other business uses above.
Site designations	Nags Head Town Centre
and constraints	Primary Shopping Area
	 Adjacent to Hillmarton Conservation Area
	 In close proximity to a locally listed building (Holloway Seventh
	Day Adventist Church, 381 Holloway Road)
Development	Primary Shopping Area designation only relevant in terms of
considerations	access to site from the shopping frontage.
	 Upgrades to the wastewater network may be required as a result
	development on this site (including as a result of cumulative
	impacts). Developers should engage with Thames Water at the
	earliest opportunity to determine whether wastewater capacity
	exists.
Estimated timescale	2021/22-2025/26

NH12: 379-391 Camden Road and 341-345 Holloway Road 20 60 80 m tains OS data 379-391 Camden Road and 341-345 Holloway Road Address Highlands Investments Limited and multiple freehold and leasehold Ownership interests 1,562sqm Approximate size of site Current/previous use Retail (A1), residential (C3), car repairs/garage (B2) How the site was Identified through the Islington Tall Buildings Study identified and relevant planning history Allocation and Re-provision and intensification of commercial and residential uses including no net loss of retail floorspace with some intensification of justification business floorspace. Site designations Nags Head Town Centre • and constraints 341-345 Holloway Road is within the Primary Shopping Area • Adjacent to Hillmarton Conservation Area Adjacent to a locally listed building (377 Camden Road) • Development The Islington Tall Buildings Study suggests that this site offers an • considerations opportunity for the development of a local landmark building of up to 12 storeys (37m) as part of a comprehensive mixed-use development of the industrial and retail units. It would mark the southern extent of the town centre core on the west side of Holloway Road and also provide a landmark for the centre in the vista along Caledonian Road. Any tall building should be situated central to the vista along Caledonian Road and stay behind the street frontage on Holloway Road. Possible opportunity for site assembly to form a larger proposal with site NH11. In particular the opportunity to improve access through this site to the Mama Roma site should be considered.

	 Upgrades to the wastewater network may be required as a result development on this site (including as a result of cumulative impacts). Developers should engage with Thames Water at the earliest opportunity to determine whether wastewater capacity exists, including providing information on the phasing of any proposed new housing.
Estimated timescale	2026/27-2030/31

NH13: 166-220 Holloway Road



Address166-220 Holloway Road, N7OwnershipLondon Metropolitan UniversityApproximate size of site19,621sqmCurrent/previous useTeaching and learning space (D1)How the site was identfied and relevant planning historyAmended allocation (formerly part of 2013 Site Allocation HC3) and planning permission P2017/1383/FULAllocation and justificationImprovements to the internal layout of the site with existing education and related uses to be consolidated and improved. Student accommodation is not considered to be an acceptable use.Site designations and constraints• Partially within the St. Mary Magdalene Conservation AreaDevelopment considerations• The London Metropolitan University tower is a key landmark in the area, prominent in views along Holloway Road, but its brutalist architecture and poorly considered later additions undermine its quality and detract from the image of the area. The Islington Tall Buildings Study suggests that there is an opportunity to increase the height of the building up to 76m (an increase of approximately 20m) and transform it into a district landmark for London Metropolitan University along Benwell Road and Hornsey Road.• Development will be expected to contribute to improving the public residential properties, particularly along Benwell Road and Hornsey Road.• Development will be expected to contribute to improving the public realm, particularly the current poor physical environment along Holloway Road and Hornsey Road.	530 - 149 - 149	
Approximate size of site 19,621 sqm Current/previous use Teaching and learning space (D1) How the site was identified and relevant planning permission P2017/1383/FUL Amended allocation (formerly part of 2013 Site Allocation HC3) and planning permission P2017/1383/FUL Allocation and justification Improvements to the internal layout of the site with existing education and related uses to be consolidated and improved. Student accommodation is not considered to be an acceptable use. Site designations and constraints • Partially within the St. Mary Magdalene Conservation Area Development considerations • The London Metropolitan University tower is a key landmark in the area, prominent in views along Holloway Road, but its brutalist architecture and poorly considered later additions undermine its quality and detract from the image of the area. The Islington Tall Buildings Study suggests that there is an opportunity to increase the height of the building up to 76m (an increase of approximately 20m) and transform it into a district landmark for London Metropolitan University and the wider area. • Active frontages should be provided along Holloway Road. • Any development should respect the amenity of neighbouring residential properties, particularly along Benwell Road and Hornsey Road. • Development will be expected to contribute to improving the public realm, particularly the current poor physical environment along Holloway Road and Hornsey Road.	Address	166-220 Holloway Road, N7
siteCurrent/previous useTeaching and learning space (D1)How the site was identified and relevant planning historyAmended allocation (formerly part of 2013 Site Allocation HC3) and planning permission P2017/1383/FULAllocation and justificationImprovements to the internal layout of the site with existing education and related uses to be consolidated and improved. Student accommodation is not considered to be an acceptable use.Site designations and constraints• Partially within the St. Mary Magdalene Conservation AreaDevelopment considerations• The London Metropolitan University tower is a key landmark in the area, prominent in views along Holloway Road, but its brutalist architecture and poorly considered later additions undermine its quality and detract from the image of the area. The Islington Tall Buildings Study suggests that there is an opportunity to increase the height of the building up to 76m (an increase of approximately 20m) and transform it into a district landmark for London Metropolitan University and the wider area.• Active frontages should be provided along Holloway Road.• Development will be expected to contribute to improving the public realm, particularly the current poor physical environment along Holloway Road and Hornsey Road.	Ownership	London Metropolitan University
Current/previous useTeaching and learning space (D1)How the site was identified and relevant planning historyAmended allocation (formerly part of 2013 Site Allocation HC3) and planning permission P2017/1383/FULAllocation and justificationImprovements to the internal layout of the site with existing education and related uses to be consolidated and improved. Student accommodation is not considered to be an acceptable use.Site designations and constraints• Partially within the St. Mary Magdalene Conservation AreaDevelopment considerations• The London Metropolitan University tower is a key landmark in the area, prominent in views along Holloway Road, but its brutalist architecture and poorly considered later additions undermine its quality and detract from the image of the area. The Islington Tall Buildings Study suggests that there is an opportunity to increase the height of the building up to 76m (an increase of approximately 20m) and transform it into a district landmark for London Metropolitan University and the wider area.• Active frontages should be provided along Holloway Road.• Development should respect the amenity of neighbouring residential properties, particularly along Benwell Road and Hornsey Road.• Development will be expected to contribute to improving the public realm, particularly the current poor physical environment along Holloway Road and Hornsey Road.	Approximate size of	19,621sqm
How the site was identified and relevant planning historyAmended allocation (formerly part of 2013 Site Allocation HC3) and planning permission P2017/1383/FULAllocation and justificationImprovements to the internal layout of the site with existing education and related uses to be consolidated and improved. Student accommodation is not considered to be an acceptable use.Site designations and constraints• Partially within the St. Mary Magdalene Conservation AreaDevelopment considerations• The London Metropolitan University tower is a key landmark in the area, prominent in views along Holloway Road, but its brutalist architecture and poorly considered later additions undermine its quality and detract from the image of the area. The Islington Tall Buildings Study suggests that there is an opportunity to increase the height of the building up to 76m (an increase of approximately 20m) and transform it into a district landmark for London Metropolitan University and the wider area.• Active frontages should be provided along Holloway Road.• Development will be expected to contribute to improving the public residential properties, particularly along Benwell Road and Hornsey Road.• Development will be expected to contribute to improving the public realm, particularly the current poor physical environment along Holloway Road and Hornsey Road.	site	
identified and relevant planning historyplanning permission P2017/1383/FULAllocation and justificationImprovements to the internal layout of the site with existing education and related uses to be consolidated and improved. Student accommodation is not considered to be an acceptable use.Site designations and constraints• Partially within the St. Mary Magdalene Conservation AreaDevelopment considerations• The London Metropolitan University tower is a key landmark in the area, prominent in views along Holloway Road, but its brutalist architecture and poorly considered later additions undermine its quality and detract from the image of the area. The Islington Tall Buildings Study suggests that there is an opportunity to increase the height of the building up to 76m (an increase of approximately 20m) and transform it into a district landmark for London Metropolitan University and the wider area.• Active frontages should be provided along Holloway Road.• Any development should respect the amenity of neighbouring residential properties, particularly along Benwell Road and Hornsey Road.• Development will be expected to contribute to improving the public realm, particularly the current poor physical environment along Holloway Road and Hornsey Road.	Current/previous use	Teaching and learning space (D1)
relevant planning historyImprovements to the internal layout of the site with existing education and related uses to be consolidated and improved. Student accommodation is not considered to be an acceptable use.Site designations and constraints• Partially within the St. Mary Magdalene Conservation AreaDevelopment considerations• The London Metropolitan University tower is a key landmark in the area, prominent in views along Holloway Road, but its brutalist architecture and poorly considered later additions undermine its quality and detract from the image of the area. The Islington Tall Buildings Study suggests that there is an opportunity to increase the height of the building up to 76m (an increase of approximately 20m) and transform it into a district landmark for London Metropolitan University and the wider area.• Active frontages should be provided along Holloway Road.• Any development should respect the amenity of neighbouring residential properties, particularly along Benwell Road and Hornsey Road.• Development will be expected to contribute to improving the public realm, particularly the current poor physical environment along Holloway Road and Hornsey Road.	How the site was	Amended allocation (formerly part of 2013 Site Allocation HC3) and
historyAllocation and justificationImprovements to the internal layout of the site with existing education and related uses to be consolidated and improved. Student accommodation is not considered to be an acceptable use.Site designations and constraints• Partially within the St. Mary Magdalene Conservation AreaDevelopment considerations• The London Metropolitan University tower is a key landmark in the area, prominent in views along Holloway Road, but its brutalist architecture and poorly considered later additions undermine its quality and detract from the image of the area. The Islington Tall Buildings Study suggests that there is an opportunity to increase the height of the building up to 76m (an increase of approximately 20m) and transform it into a district landmark for London Metropolitan University and the wider area.• Active frontages should be provided along Holloway Road.• Any development will be expected to contribute to improving the public realm, particularly the current poor physical environment along Holloway Road and Hornsey Road.	identified and	planning permission P2017/1383/FUL
Allocation and justificationImprovements to the internal layout of the site with existing education and related uses to be consolidated and improved. Student accommodation is not considered to be an acceptable use.Site designations and constraints• Partially within the St. Mary Magdalene Conservation AreaDevelopment considerations• The London Metropolitan University tower is a key landmark in the area, prominent in views along Holloway Road, but its brutalist architecture and poorly considered later additions undermine its quality and detract from the image of the area. The Islington Tall Buildings Study suggests that there is an opportunity to increase the height of the building up to 76m (an increase of approximately 20m) and transform it into a district landmark for London Metropolitan University and the wider area.• Active frontages should be provided along Holloway Road.• Any development should respect the amenity of neighbouring residential properties, particularly along Benwell Road and Hornsey Road.• Development will be expected to contribute to improving the public realm, particularly the current poor physical environment along Holloway Road and Hornsey Road.	relevant planning	
justificationand related uses to be consolidated and improved. Student accommodation is not considered to be an acceptable use.Site designations and constraints• Partially within the St. Mary Magdalene Conservation AreaDevelopment considerations• The London Metropolitan University tower is a key landmark in the area, prominent in views along Holloway Road, but its brutalist architecture and poorly considered later additions undermine its quality and detract from the image of the area. The Islington Tall Buildings Study suggests that there is an opportunity to increase the height of the building up to 76m (an increase of approximately 20m) and transform it into a district landmark for London Metropolitan University and the wider area.• Active frontages should be provided along Holloway Road.• Any development should respect the amenity of neighbouring residential properties, particularly along Benwell Road and Hornsey Road.• Development will be expected to contribute to improving the public realm, particularly the current poor physical environment along Holloway Road and Hornsey Road.		
accommodation is not considered to be an acceptable use.Site designations and constraints• Partially within the St. Mary Magdalene Conservation AreaDevelopment considerations• The London Metropolitan University tower is a key landmark in the area, prominent in views along Holloway Road, but its brutalist architecture and poorly considered later additions undermine its quality and detract from the image of the area. The Islington Tall Buildings Study suggests that there is an opportunity to increase the height of the building up to 76m (an increase of approximately 20m) and transform it into a district landmark for London Metropolitan University and the wider area.• Active frontages should be provided along Holloway Road.• Any development should respect the amenity of neighbouring residential properties, particularly along Benwell Road and Hornsey Road.• Development will be expected to contribute to improving the public realm, particularly the current poor physical environment along Holloway Road and Hornsey Road.		
Site designations and constraints• Partially within the St. Mary Magdalene Conservation AreaDevelopment considerations• The London Metropolitan University tower is a key landmark in the area, prominent in views along Holloway Road, but its brutalist architecture and poorly considered later additions undermine its quality and detract from the image of the area. The Islington Tall Buildings Study suggests that there is an opportunity to increase the height of the building up to 76m (an increase of approximately 20m) and transform it into a district landmark for London Metropolitan University and the wider area.• Active frontages should be provided along Holloway Road.• Any development should respect the amenity of neighbouring residential properties, particularly along Benwell Road and Hornsey Road.• Development will be expected to contribute to improving the public realm, particularly the current poor physical environment along Holloway Road and Hornsey Road.	justification	
 and constraints Development considerations The London Metropolitan University tower is a key landmark in the area, prominent in views along Holloway Road, but its brutalist architecture and poorly considered later additions undermine its quality and detract from the image of the area. The Islington Tall Buildings Study suggests that there is an opportunity to increase the height of the building up to 76m (an increase of approximately 20m) and transform it into a district landmark for London Metropolitan University and the wider area. Active frontages should be provided along Holloway Road. Any development should respect the amenity of neighbouring residential properties, particularly along Benwell Road and Hornsey Road. Development will be expected to contribute to improving the public realm, particularly the current poor physical environment along Holloway Road and Hornsey Road. 		
 considerations area, prominent in views along Holloway Road, but its brutalist architecture and poorly considered later additions undermine its quality and detract from the image of the area. The Islington Tall Buildings Study suggests that there is an opportunity to increase the height of the building up to 76m (an increase of approximately 20m) and transform it into a district landmark for London Metropolitan University and the wider area. Active frontages should be provided along Holloway Road. Any development should respect the amenity of neighbouring residential properties, particularly along Benwell Road and Hornsey Road. Development will be expected to contribute to improving the public realm, particularly the current poor physical environment along Holloway Road and Hornsey Road. 	-	Partially within the St. Mary Magdalene Conservation Area
realm, particularly the current poor physical environment along Holloway Road and Hornsey Road.		 area, prominent in views along Holloway Road, but its brutalist architecture and poorly considered later additions undermine its quality and detract from the image of the area. The Islington Tall Buildings Study suggests that there is an opportunity to increase the height of the building up to 76m (an increase of approximately 20m) and transform it into a district landmark for London Metropolitan University and the wider area. Active frontages should be provided along Holloway Road. Any development should respect the amenity of neighbouring residential properties, particularly along Benwell Road and
		• Development will be expected to contribute to improving the public realm, particularly the current poor physical environment along
	Estimated timescale	

NH14: 236-250 H	Iolloway Road and 29 Hornsey Road
Address	236-250 Holloway Road, N7 6PP and 29 Hornsey Road, N7 7DD
Ownership	London Metropolitan University
Approximate size of site	6,189sqm
Current/previous use	Education space (D1)
How the site was identified and relevant planning history	Amended allocation (formerly part of 2013 Site Allocation HC3)
Allocation and justification	Improvements to the internal layout of the site with existing education and related uses to be consolidated and improved. Student accommodation is not considered to be an acceptable use.
Site designations and constraints	 Partially within a protected viewing corridor In close proximity to St. Mary Magdalene Conservation Area Opposite Grade II listed building - 297 Holloway Road
Development considerations Estimated timescale	 Any development should respect the amenity of neighbouring residential properties, particularly along Hornsey Road, and positively address the important corner of this site at Hornsey Road/Holloway Road. Development should provide active frontages along Holloway Road and will be expected to contribute to improving the public realm, particularly the current poor physical environment along Holloway Road and Hornsey Road. 2026/27-2030/31

6 Finsbury Park

- 6.1 Policy SP6 of the Local Plan Strategic and Development Management Policies DPD sets out the spatial strategy for the Finsbury Park area.
- 6.2 The site allocations in this chapter (listed in Table 6.1 below) have been identified as locations within the Spatial Strategy area where development may come forward over the plan period. These sites can contribute towards the Local Plan's priority development needs and provide opportunity to deliver key spatial objectives set out in policy SP6.
- 6.3 The total number of new homes and amount of office floorspace expected to be delivered by the sites within the Spatial Strategy area is identified in Table 1.1.

Site reference	Site name
FP1	City North Islington Trading Estate, Fonthill Road and 8-10 Goodwin Street, N4
FP2	Morris Place/Wells Terrace (including Clifton House), N4 2AL
FP3	Finsbury Park Station and Island, Seven Sisters Road, N4 2DH
FP4	129-131 & 133 Fonthill Road & 13 Goodwin Street, N4
FP5	1 Prah Road, N4 2RA
FP6	Cyma Service Station, 201A Seven Sisters Road, N4 3NG
FP7	Holloway Police Station, 284 Hornsey Road, N7 7QY
FP8	113-119 Fonthill Road, N4 3HH
FP9	221-233 Seven Sisters Road, N4 2DA
FP10	Former George Robey Public House, 240 Seven Sisters Road, N4 2HX
FP11	139-149 Fonthill Road, N4 3HF
FP12	179-199 Hornsey Road, N7 9RA
FP13	Tesco, 105-119 Stroud Green Road, N4 3PX
FP14	Andover Estate bounded by Durham Road, Moray Road, Andover Road, Hornsey Road, Newington Barrow Way and Seven Sisters Road, London N7
FP15	216-220 Seven Sisters Road, N4 3NX

Table 6.1: Finsbury Park Spatial Strategy area site allocations

6.4 Figure 6.1 shows the location of the site allocations within the Spatial Strategy area.



Figure 6.1: Location of Finsbury Park Spatial Strategy area site allocations

Constant CS case & Constant constant case (gm 2017)

FP1: City North Islington Trading Estate, Fonthill Road and 8-10 Goodwin Street



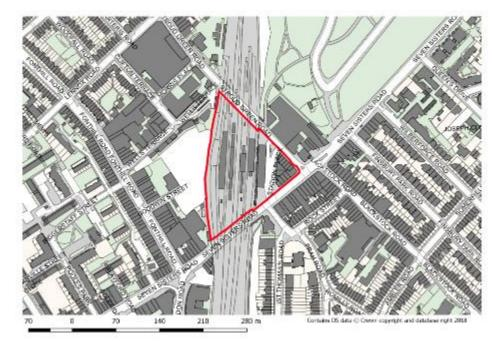
Address	City North Islington Trading Estate, Fonthill Road and 8-10 Goodwin Street, N4
Ownership	City North Finsbury Park Limited
Approximate size of site	8,662sqm
Current/previous use	Formerly offices, industrial, storage and retail space (B1/B2/B8/A1). Planning permission implemented, development ongoing
How the site was identified and relevant planning history	Amended allocation (formerly part of 2013 Site Allocation FP1) and planning permissions P092492 and P2014/0782/S73
Allocation and justification	The site has permission for a large mixed use development including two 21 storey towers and 3-10 storey buildings providing 355 residential dwellings, 2,172sqm of office (B1) floorspace, 436sqm of restaurant and cafe floorspace and 9,665sqm of flexible floorspace for use within classes A1-A4 and/or a gym (D2) and/or up to 2,000sqm of office (B1) floorspace. The permission includes creation of a new western station entrance to Finsbury Park station and step-free access to station platforms. Should the site be subject to further amendments or new applications, suitable uses should be provided aligning with the adjacent Fonthill Road Specialist Shopping Area and Finsbury Park Spatial Strategy and should seek to protect and enhance the public realm.
Site designations and constraints	 Finsbury Park Town Centre Primary Shopping Area Close proximity to locally listed buildings (4 Goodwin Street; 149 Fonthill Road)

Development considerations	 Development should be of a high quality of design appropriate to the overall streetscape and respect the scale, form and character of the surroundings. The development should also contribute to safe, direct, active and overlooked routes to and from the station Development should ensure the effective operation of the bus station is not compromised. Upgrades to the wastewater network may be required as a result development on this site (including as a result of cumulative impacts). Developers should engage with Thames Water at the earliest opportunity to determine whether wastewater capacity exists, including providing information on the phasing of any proposed new housing. Upgrades to the existing water network infrastructure may be required as a result of demand anticipated from development on this site (including as a result of cumulative impacts). Developers should engage with Thames Water at the earliest opportunity to determine the earliest opportunity to determine the earliest from development on this site (including as a result of cumulative impacts). Developers should engage with Thames Water at the earliest opportunity to determine the specific impact on infrastructure.
Estimated timescale	2021/22-2025/26

FP2: Morris Place/Wells Terrace (including Clifton House) 120 m Address Morris Place/Wells Terrace (including Clifton House), N4 2AL London Borough of Islington and mixed private ownership Ownership Approximate size of 3,818sqm site Current/previous use Residential, A1/A3, yoga studio (D2), and B1 (offices and car wash) How the site was Amended allocation (formerly part of 2013 Site Allocation FP1) and identified and planning permission P2018/0375/FUL relevant planning history Allocation and Mixed use redevelopment of the site to include retail floorspace at iustification around floor level, residential uses and business floorspace (including affordable workspace and SME space) on upper floors. Site designations **Finsbury Park Town Centre** • and constraints Primary Shopping Area Development The Islington Tall Buildings Study notes that site offers an • considerations opportunity for the development of a local landmark building of up to 15 storeys (46m) to form part of a Finsbury Park cluster. The building should help to visually mediate between the height of the City North buildings immediately adjacent to the south and the lower surrounding height context. It would be an important landmark for people arriving at the north side of the station as well as from Seven Sisters Road, guiding people towards Stroud Green. The tall building should be linked to the comprehensive development of the entire site and should provide a significant amount of business floorspace. Development should ensure the effective operation of the bus • station is not compromised. Upgrades to the wastewater network may be required as a result development on this site (including as a result of cumulative impacts). Developers should engage with Thames Water at the earliest opportunity to determine whether wastewater capacity

	exists, including providing information on the phasing of any proposed new housing.
Estimated timescale	2026/27-2030/31

FP3: Finsbury Park Station and Island, Seven Sisters Road



Finsbury Park Station and Island, Seven Sisters Road, N4 2DH
Network Rail, London Underground Limited and mixed private
ownership
4,783sqm
Finsbury Park Station, retail, restaurants, possibly offices and
residential (A1/A3/B1/C3)
Amended allocation (formerly part of FP1)
Improvements to the existing underground and railway station and
related infrastructure and public realm improvements. Provision of a
high quality public space adjacent to the station is required, with
retention and potential expansion of ground floor retail. Retail units
should be retained on the Island part of the site, with a mix of
commercial and residential uses provided above ground floor.
Development above the railway station is a long term ambition.If
overstation development comes forward, the Council would expect a
mixed use, commercial led scheme with significant amounts of office
floorpspace, potentially with an element of residential floorspace.
Finsbury Park Town Centre
Primary Shopping Area
Adjacent to Locally Listed Building (254 Seven Sisters Road)
Finsbury Park is a major strategic transport interchange and
convergence point for bus, rail and underground services.
Improvement of the public realm, including routes to the station,
and the environment underneath the railway bridges, is a high
priority.

	 The Islington Tall Buildings Study suggests that Finsbury Park station has potential to host a district landmark building of up to 25 storeys (76m). This would be in line with tall over-station developments evident at other stations in London, creating intensification of office and residential space at busy transport nodes. A tall building in this location should form the centre of the Finsbury Park cluster, which includes permitted tall buildings at the City North site. Development should ensure the effective operation of the bus station is not compromised.
Estimated timescale	2031/32-2035/36

<section-header></section-header>	
Address	129-131 & 133 Fonthill Road & 13 Goodwin Street, N4
Ownership	Dawnelia Properties Limited
Approximate size of site	601sqm
Current/previous use	Retail, restaurant (A1/A3)
How the site was identified and	2013 Site Allocation (FP2)
relevant planning	
history	
Allocation and	Retail-led mixed use development to complement the specialist
justification	shopping function of Fonthill Road (as a fashion corridor) and
	contribute to the vitality of Finsbury Park Town Centre. Active retail should be provided on the ground floor. Upper floors should provide
	office floorspace and, where appropriate, workshop space related to
	ground floor specialist retail functions, including appropriate well
	designed SME workspace.
Site designations and constraints	Finsbury Park Town Centre
	Primary Shopping Area Eonthill Road Specialist Shopping Area
Development	 Fonthill Road Specialist Shopping Area Development should contribute to an improved public realm,
considerations	transport and pedestrian links.
	Upgrades to the wastewater network may be required as a result
	development on this site (including as a result of cumulative
	impacts). Developers should engage with Thames Water at the
	earliest opportunity to determine whether wastewater capacity exists.
	 Upgrades to the existing water network infrastructure may be
	required as a result of demand anticipated from development on
	this site (including as a result of cumulative impacts). Developers

	should engage with Thames Water at the earliest opportunity to
	determine the specific impact on infrastructure.
Estimated timescale	2021/22-2025/26

FP5: 1 Prah Road		
Address	1 Prah Road, N4 2RA	
Ownership	London Centric Limited	
Approximate size of site	476sqm	
Current/previous use	Sui Generis main town centre use (private members club)	
How the site was identified and relevant planning history	Site identified through discussions with the Finsbury Park Town Centre manager	
Allocation and justification	Business floorspace, particularly workspace suitable for SMEs.	
Site designations and constraints	 Finsbury Park Town Centre Site in close proximity to locally listed City and Islington College building (3 Prah Road) 	
Development considerations Estimated timescale	 Development should have consideration to surrounding residential amenity. Opportunities to improve connectivity and permeability to other parts of the town centre should be investigated. There may be an opportunity for site assembly with adjacent sites to realise greater development opportunities. Upgrades to the wastewater network may be required as a result development on this site (including as a result of cumulative impacts). Developers should engage with Thames Water at the earliest opportunity to determine whether wastewater capacity exists. 2021/22-2025/26 	

	<image/>
Address	Cyma Service Station, 201A Seven Sisters Road, N4 3NG
Ownership	Folgate Estates Limited
Approximate size of site	375sqm
Current/previous use	Vacant former petrol station (Sui Generis)
How the site was identified and relevant planning history	2013 Site Allocation (FP6)
Allocation and justification	Redevelopment of the site to provide office floorspace across the whole site.
Site designations and constraints	 Finsbury Park Town Centre Primary Shopping Area In close proximity to Grade II* listed Rainbow Theatre, 232-238 Seven Sisters Road
Development considerations Estimated timescale	 Development should contribute to a coherent street frontage and be of high quality design to enhance the Seven Sisters Road street scene. An active frontage should be provided at ground floor level fronting Seven Sisters Road. Upgrades to the wastewater network may be required as a result development on this site (including as a result of cumulative impacts). Developers should engage with Thames Water at the earliest opportunity to determine whether wastewater capacity exists. 2021/22-2025/26

FP7: Holloway Police Station, 284 Hornsey Road		
1 1		
Address	Holloway Police Station, 284 Hornsey Road, N7 7QY	
Ownership	The Mayor's Office for Policing and Crime	
Approximate size of site	1,297sqm	
Current/previous use	Police Station (Sui Generis)	
How the site was	2013 Site Allocation (FP9)	
identified and		
relevant planning		
history Allocation and	Subject to justifying the loss of social infrastructure, redevelopment of	
justification	the police station for residential-led mixed use development, with	
	office/workspace uses on the ground floor.	
Site designations	Within a protected viewing corridor	
and constraints		
Development	An enhanced streetscene along Hornsey Road is encouraged with	
considerations	an active frontage provided at ground floor level.	
	Upgrades to the wastewater network may be required as a result	
	development on this site (including as a result of cumulative	
	impacts). Developers should engage with Thames Water at the	
	earliest opportunity to determine whether wastewater capacity exists, including providing information on the phasing of any	
	proposed new housing.	
Estimated timescale	2021/22-2025/26	
	2021/22-2023/20	

FP8: 113-119 Fonthill Road		
Address	113-119 Fonthill Road, N4 3HH	
Ownership	Mixed private ownership	
Approximate size of site	737sqm	
Current/previous use	Retail and office (A1/B1)	
How the site was identified and relevant planning history	Identified through the Islington Tall Buildings Study	
Allocation and justification	Retention of retail floorspace and provision of a significant amount of business floorspace on upper floors. The site forms part of the Fonthill Road specialist shopping area, and any development should provide continuity of business for its current occupants during and after the development.	
Site designations	Finsbury Park Town Centre	
and constraints	 Primary Shopping Area Proximity to locally listed building at 4-5 Goodwin Street Fonthill Road Specialist Shopping Area 	
Development considerations	 The Islington Tall Buildings Study suggests this site offers an opportunity for the development of a local landmark building of up to a height of 12 storeys (37m), forming part of a Finsbury Park cluster. The building would help to visually mediate between the heights of the City North buildings to the east and the lower surrounding context height. It should be positioned so as to terminate the view along Lennox Road to provide a landmark to the centre. Upgrades to the wastewater network may be required as a result development on this site (including as a result of cumulative impacts). Developers should engage with Thames Water at the earliest opportunity to determine whether wastewater capacity exists. 	
Estimated timescale	2031/32-2035/36	

FP9: 221-233 Seven Sisters Road		
Address	221-233 Seven Sisters Road, N4 2DA	
Ownership	Muslim Welfare House; Finsbury Park Trust and mixed private ownership	
Approximate size of site	1,840sqm	
Current/previous use How the site was identified and relevant planning	Community use (D1), retail (A1), offices (B1) Pre-application discussions and the Islington Tall Buildings Study	
history Allocation and justification	Re-provision of community use with intensification of main town centre uses and delivery of a significant amount of business floorspace alongside an element of residential use.	
Site designations and constraints	 Finsbury Park Town Centre. Primary Shopping Area Adjacent to locally listed building (141-149 Fonthill Road). 	
Development considerations	 The Islington Tall Buildings Study suggests that the land at 233 Seven Sisters Road (the Muslim Welfare Centre site), offers an opportunity for the development of a local landmark building of up to 15 storeys (46m) in height. In relation to local views the building should help to visually mediate between the height of the City North buildings to the rear of the site and the lower surrounding height context. The design of any tall building would need to respond appropriately to the Grade II* listed Rainbow Theatre opposite. The building should be linked to the comprehensive development of the entire site and deliver significant amounts of business floorspace. Given the close proximity of the site to the railway line consideration should be given to the positioning of any residential 	

	 units and design of the building so as to minimise the negative impact on residential amenity of residents. There is potential to increase the permeability of the site by creating a pedestrian route from Seven Sisters Road to Goodwin Street. Upgrades to the wastewater network may be required as a result development on this site (including as a result of cumulative impacts). Developers should engage with Thames Water at the earliest opportunity to determine whether wastewater capacity exists, including providing information on the phasing of any proposed new housing.
Estimated timescale	2026/27-2030/31

FP10: Former George Robey Public House, 240 Seven Sisters Road	
Address	Former George Robey Public House, 240 Seven Sisters Road, N4 2HX
Ownership	S.H. Developments (SS) Limited
Approximate size of site	1,311sqm
Current/previous use	Former public house (A4), site now vacant
How the site was identified and relevant planning history	Planning application P2017/3429/FUL
Allocation and justification	Hotel, with some business floorspace including affordable workspace.
Site designations and constraints	 Finsbury Park Town Centre Primary Shopping Area Opposite Grade II* listed Rainbow Theatre, 232-238 Seven Sisters Road
Development considerations	 Development should mitigate adverse impacts relating primarily to noise from the adjacent railway line. Improvements to the public realm should be sought to create an attractive and safe pedestrian environment fronting Seven Sisters Road. Design of the building should seek to increase levels of natural light in the basement to allow for a wider range of potential future uses. Upgrades to the wastewater network may be required as a result development on this site (including as a result of cumulative impacts). Developers should engage with Thames Water at the earliest opportunity to determine whether wastewater capacity exists.

	 Upgrades to the existing water network infrastructure may be required as a result of demand anticipated from development on this site (including as a result of cumulative impacts). Developers should engage with Thames Water at the earliest opportunity to determine the specific impact on infrastructure.
Estimated timescale	2021/22-2025/26

FP11: 139-149 Fonthill Road	
3 0	
Address	139-149 Fonthill Road, N4 3HF
Ownership	Polar Romax Limited
Approximate size of site	1,261sqm
Current/previous use	A1/A2/B1
How the site was identified and relevant planning history	Planning application P2017/0333/FUL (refused; dismissed on appeal)
Allocation and justification	Commercial led mixed-use development, to include retail and office floorspace with an element of residential.
Site designations and constraints	 Finsbury Park Town Centre Primary Shopping Area 141-149 Fonthill Road is a locally listed building Fonthill Road Specialist Shopping Area
Development considerations	 Upgrades to the wastewater network may be required as a result development on this site (including as a result of cumulative impacts). Developers should engage with Thames Water at the earliest opportunity to determine whether wastewater capacity exists, including providing information on the phasing of any proposed new housing.
Estimated timescale	2021/22-2025/26

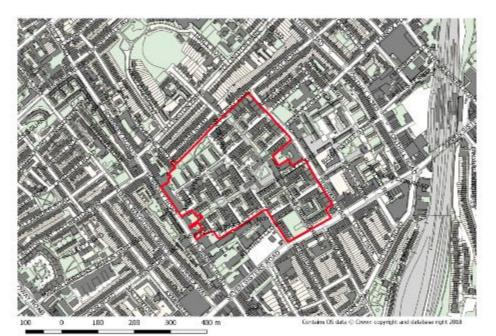
FP12: 179-199 Hornsey Road



Address	179-199 Hornsey Road, N7 6RA
Ownership	Volunteering Matters
Approximate size of site	1,130sqm
Current/previous use	D1 (vacant but most recently used for construction skills training)
How the site was identified and relevant planning history	Planning application P2017/2175/FUL
Allocation and justification	Mixed use development including provision of residential use, subject to justifying the loss of social infrastructure. Retention of some D1 community use floorspace may be necessary.
Site designations	Within a protected viewing corridor
and constraints	 179-199 Hornsey Road is a locally listed building
	 Opposite Grade II listed buildings (254, 256 and 260 Hornsey Road)
Development considerations	 Development proposals should respect and retain the particular character and interest of the building. Workspace on lower storeys should be well integrated with residential use above and demonstrate an adequate standard of amenity for occupants including in terms of access and noise. Upgrades to the wastewater network may be required as a result development on this site (including as a result of cumulative impacts). Developers should engage with Thames Water at the earliest opportunity to determine whether wastewater capacity exists, including providing information on the phasing of any proposed new housing.
Estimated timescale	2021/22-2025/26

Address	Tesco, 103-115 Stroud Green Road, N4 3PX
Ownership	Tesco Stores Limited
Approximate size of site	3,770sqm
Current/previous use	Retail (A1)
How the site was identified and relevant planning history	GLA SHLAA Call for Sites 2017
Allocation and justification	Re-provision of retail floorspace and D1 uses with scope for residential development above.
Site designations	Finsbury Park Town Centre
and constraints	Adjacent to Stroud Green Road Conservation Area.
Development	119 Stroud Green Road is a locally listed building
Development considerations	 Development should mitigate any amenity impacts on the surrounding residential use
	surrounding residential use.Development must maintain an active frontage on Stroud Green
	Road.
Estimated timescale	 Upgrades to the wastewater network may be required as a result development on this site (including as a result of cumulative impacts). Developers should engage with Thames Water at the earliest opportunity to determine whether wastewater capacity exists, including providing information on the phasing of any proposed new housing. 2021/22-2025/26

FP14: Andover Estate



Address	Andover Estate bounded by Durham Road, Moray Road, Andover Road, Hornsey Road, Newington Barrow Way and Seven Sisters Road, London N7
Ownership	London Borough of Islington
Approximate size of site	104,973sqm
Current/previous use	Residential, garages, estate parking and amenity spaces
How the site was identified and relevant planning history	Planning permission P2017/2065/FUL
Allocation and justification	Redevelopment for residential uses (including family housing), retail, business and community floorspace including affordable workspace. Public realm improvements should also be provided. The site currently has planning permission for a total of 199 new dwellings, 5,159 sqm affordable workspace, 87 sqm of flexible use space (A1/A3/B1/D1) and estate-wide public realm and landscape improvements, including new children's play space. This will involve the reconfiguration of existing estate-wide car parking, the conversion of some garages and the redevelopment of 8 existing 1-bedroom dwellings into larger homes.
Site designations and constraints	 Within a protected viewing corridor Adjacent to the Tollington Park Conservation Area Adjacent to a Grade II listed building (260 Hornsey Road)
Development considerations	 Redevelopment of the estate should increase the permeability of the site and enhance usability to create inclusive spaces. Upgrades to the wastewater network may be required as a result development on this site (including as a result of cumulative impacts). Developers should engage with Thames Water at the

	 earliest opportunity to determine whether wastewater capacity exists, including providing information on the phasing of any proposed new housing. Upgrades to the existing water network infrastructure may be required as a result of demand anticipated from development on this site (including as a result of cumulative impacts). Developers should engage with Thames Water at the earliest opportunity to determine the specific impact on infrastructure.
Estimated timescale	2021/22-2025/26

FP15: 216-220 Seven Sisters Road		
Address	216-220 Seven Sisters Road, N4 3NX	
Ownership	The Incorporated Trustees of the Universal Kingdom of God	
Approximate size of site	499sqm	
Current/previous use	Temporary Storage (B8)	
How the site was identified and relevant planning history	Site identified through discussions with the Finsbury Park Town Centre manager	
Allocation and justification	Office/business-led development with retail at ground floor level.	
Site designations and constraints	 Finsbury Park Town Centre Primary Shopping Area Adjacent to Grade II* listed Rainbow Theatre, 232-238 Seven Sisters Road 	
Development considerations Estimated timescale	 Development should provide an active frontage Upgrades to the wastewater network may be required as a result development on this site (including as a result of cumulative impacts). Developers should engage with Thames Water at the earliest opportunity to determine whether wastewater capacity exists. 2021/22-2025/26 	
	2021/22-2023/20	

7 Archway

- 7.1 Policy SP7 of the Local Plan Strategic and Development Management Policies DPD sets out the spatial strategy for the Archway area.
- 7.2 The site allocations in this chapter (listed in Table 7.1 below) have been identified as locations within the Spatial Strategy area where development may come forward over the plan period. These sites can contribute towards the Local Plan's priority development needs and provide opportunity to deliver key spatial objectives set out in policy SP7.
- 7.3 The total number of new homes and amount of office floorspace expected to be delivered by the sites within the Spatial Strategy area is identified in Table 1.2.

Site reference	Site name
ARCH1	Vorley Road/Archway Bus Station, N19
ARCH2	4-10 Junction Road (buildings adjacent to Archway Underground Station), N19 5RQ
ARCH3	Archway Central Methodist Hall, Archway Close, N19 3TD
ARCH4	Whittington Hospital Ancillary Buildings, N19
ARCH5	Archway Campus, Highgate Hill, N19
ARCH6	Job Centre, 1 Elthorne Road, N19 4AL
ARCH7	207A Junction Road, N19 5QA
ARCH8	Brookstone House, 4-6 Elthorne Road, N19 4AJ
ARCH9	724 Holloway Road, N19 3JD
ARCH10	Elthorne Estate, Archway, N19 4AG
ARCH11	Dwell House, 619-639 Holloway Road, N19 5SS
ARCH12	798-804 Holloway Road, N19 3JH

Table 7.1: Archway Spatial Strategy area site allocations

7.4 Figure 7.1 shows the location of the site allocations within the Spatial Strategy area.



Figure 7.1: Location of Archway Spatial Strategy area site allocations

<section-header></section-header>	
20 0	20 40 50 80 m Contains OS data © Crown copyright, and database right 2018
Address	Vorley Road/Archway Bus Station, N19
Ownership	London Borough of Islington
Approximate size of site	2,633sqm
Current/previous use	Bus station (Sui Generis)
How the site was	Amended allocation (formerly part of ARCH1 - Archway Core Site)
identified and	
relevant planning	
history Allocation and	Residential led development with an element of business floorspace
justification	including affordable workspace and space suitable for SMEs.
Site designations	Archway Town Centre
and constraints	Primary Shopping Area
	Adjacent to St. John's Grove Conservation Area.
	Adjacent to locally listed building at 32 Junction Road
Development	Opposite to Girdlestone Park public open space
Development considerations	 Archway Community Care Centre is located within the site at 4 Vorley Road. This use should be retained in line with policy SC1, or, where loss of the facility is proposed, justification must be provided in line with the policy. The Islington Tall Buildings Study suggests that the northern part
	• The Isington Fair Buildings Study suggests that the northern part of this site has the potential to accommodate a local landmark building of up to 15 storeys (46m), forming part of an Archway cluster of tall buildings alongside Hamlyn House, Hill House and Archway Tower. The building should assist overlooking of and wayfinding from the adjacent open space, and mark a new entrance and internal route through the Archway Centre complex to connect with Junction Road. An appropriate design response to the Girdlestone Estate should be found that limits and mitigates the impact of any proposal on existing residential development.

	The site is located in the Archway Cultural Quarter area.
Estimated timescale	2021/22-2025/26

<section-header></section-header>	
Address	4-10 Junction Road (buildings adjacent to Archway Underground Station), N19 5RQ
Ownership	London Underground Limited
Approximate size of site	663sqm
Current/previous use	Retail and office (A1/B1)
How the site was identified and relevant planning history	Amended allocation (formerly part of 2013 Site Allocation ARCH1); London Borough of Islington's Call for Sites
Allocation and justification	Intensification of business use with retail on the ground floor.
Site designations and constraints	 Archway Town Centre Primary Shopping Area Within a protected viewing corridor In close proximity to St. John's Grove Conservation Area Locally listed building at 9 Junction Road
Development considerations Estimated timescale	 Active ground floor retail frontage should be maintained with improved shopfront design which takes advantage of adjacent public space. The site is located in the Archway Cultural Quarter area. Upgrades to the wastewater network may be required as a result development on this site (including as a result of cumulative impacts). Developers should engage with Thames Water at the earliest opportunity to determine whether wastewater capacity exists. 2021/22-2025/26

ARCH3: Archway Central Methodist Hall, Archway Close		
A CONCERNING OF CONCERNING		
Address	Archway Central Methodist Hall, Archway Close, N19 3TD	
Ownership	Trustees for Methodist Church; Flowervale Properties Limited; London Underground Limited	
Approximate size of site	785sqm	
Current/previous use	Vacant community space (D1/D2)	
How the site was identified and relevant planning history	Amended allocation (formerly part of 2013 Site Allocation ARCH1)	
Allocation and justification	Refurbishment/redevelopment to create a cultural hub in Archway Town Centre. Retail uses might be acceptable on the ground floor.	
Site designations	Archway Town Centre	
and constraints	Primary Shopping Area	
	Locally listed building	
	St. John's Grove Conservation Area	
	 In close proximity to the Holborn Union Infirmary Conservation Area 	
	 Opposite Archway Park public open space Within a protected viewing corridor 	
Development	The site is prominent in townscape terms and development	
considerations	proposals should seek to retain and sensitively restore the existing locally listed building.	
	• There is a growing reputation for culture in Archway. The site is the most significant development opportunity in the town centre which could enhance this offer, and operate as a hub of cultural activities.	
	 Active ground floor frontages are encouraged along St John's Way. 	

	 The site is located in the Archway Cultural Quarter area. Upgrades to the wastewater network may be required as a result development on this site (including as a result of cumulative impacts). Developers should engage with Thames Water at the earliest opportunity to determine whether wastewater capacity exists.
Estimated timescale	2021/22-2025/26

ARCH4: Whittington Hospital Ancillary Buildings	
Address	Whittington Hospital Ancillary Buildings, N19
Ownership	Whittington Hospital NHS Trust
Approximate size of site	11,629sqm
Current/previous use	Hospital ancillary buildings plus staff accommodation
How the site was identified and relevant planning history	2013 Site Allocation (ARCH2)
Allocation and justification	Provision of health uses with an element of residential development.
Site designations and constraints	 In close proximity to the Highgate Hill/Hornsey Lane and Holborn Union Infirmary Conservation Areas The F block, St. Mary's Wing, Whittington Hospital is Grade II listed
Development considerations Estimated timescale	 It is anticipated that St. Pancras Mental Health Hospital (which is currently located in King's Cross) will be moving to part of the site. This will be a significant social infrastructure use for the borough. Redevelopment of any buildings is subject to ensuring future health care needs are met. Upgrades to the wastewater network may be required as a result development on this site (including as a result of cumulative impacts). Developers should engage with Thames Water at the earliest opportunity to determine whether wastewater capacity exists, including providing information on the phasing of any proposed new housing.

ARCH5: Archway Campus, Highgate Hill



Address	Archway Campus, Highgate Hill, N19
Ownership	Peabody Enterprises Limited
Approximate size of	14,702sqm
site	
Current/previous use	Education, clinical and health services research (D1)
How the site was	2013 Site Allocation (ARCH3) - allocation revised following the
identified and	disposal of the site by its previous owner (University College London
relevant planning	and Middlesex University)
history	
Allocation and	Residential-led mixed use development with community and social
justification	infrastructure uses.
Site designations	Holborn Union Infirmary Conservation Area
and constraints	In close proximity to the St. John's Grove and Whitehall Park
	Conservation Areas
	The Victorian infirmary buildings at the site are locally listed
	Opposite Archway Park public open space
	Partially within a protected viewing corridor
Development	• The site has potential to deliver a significant amount of genuinely
considerations	affordable housing to meet identified housing needs.
	Development proposals should contribute to an improved public
	realm and provide linkages to Archway town centre.
	• Any net loss of existing social infrastructure must be justified in line
	with policy SC1.
	• There are significant level changes across the site which should
	be factored into the design of the scheme.
Estimated timescale	2021/22-2025/26

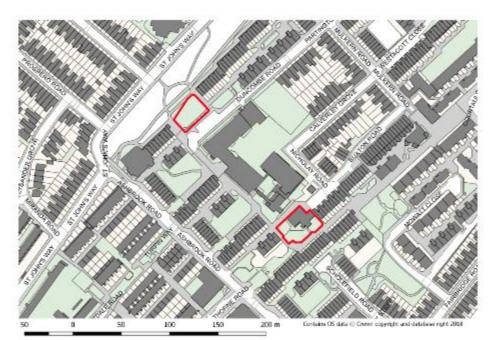
ARCH6: Job Cei	ntre, 1 Elthorne Road
and a start of the	20 40 40 40 40 40 40 40 40 40 40 40 40 40
20	20 40 50 80 m Contains OS data © Croner copyright and databases right 2018
Address	
Address Ownership	Job Centre, 1 Elthorne Road, N19 4AL Department for Environment, Food and Rural Affairs
Ownership Approximate size of	Job Centre, 1 Elthorne Road, N19 4AL
Ownership Approximate size of site	Job Centre, 1 Elthorne Road, N19 4AL Department for Environment, Food and Rural Affairs 3,341sqm
Ownership Approximate size of site Current/previous use	Job Centre, 1 Elthorne Road, N19 4AL Department for Environment, Food and Rural Affairs 3,341sqm Job Centre (A2)
Ownership Approximate size of site Current/previous use How the site was	Job Centre, 1 Elthorne Road, N19 4AL Department for Environment, Food and Rural Affairs 3,341sqm
Ownership Approximate size of site Current/previous use How the site was identified and	Job Centre, 1 Elthorne Road, N19 4AL Department for Environment, Food and Rural Affairs 3,341sqm Job Centre (A2)
Ownership Approximate size of site Current/previous use How the site was identified and relevant planning	Job Centre, 1 Elthorne Road, N19 4AL Department for Environment, Food and Rural Affairs 3,341sqm Job Centre (A2)
Ownership Approximate size of site Current/previous use How the site was identified and relevant planning history	Job Centre, 1 Elthorne Road, N19 4AL Department for Environment, Food and Rural Affairs 3,341sqm Job Centre (A2) GLA SHLAA Call for Sites 2017
Ownership Approximate size of site Current/previous use How the site was identified and relevant planning history Allocation and	Job Centre, 1 Elthorne Road, N19 4AL Department for Environment, Food and Rural Affairs 3,341sqm Job Centre (A2) GLA SHLAA Call for Sites 2017 Business led mixed-use development, including provision of SME
Ownership Approximate size of site Current/previous use How the site was identified and relevant planning history Allocation and justification	Job Centre, 1 Elthorne Road, N19 4AL Department for Environment, Food and Rural Affairs 3,341sqm Job Centre (A2) GLA SHLAA Call for Sites 2017 Business led mixed-use development, including provision of SME workspace ,and with an element of residential use.
Ownership Approximate size of site Current/previous use How the site was identified and relevant planning history Allocation and justification Site designations	Job Centre, 1 Elthorne Road, N19 4AL Department for Environment, Food and Rural Affairs 3,341sqm Job Centre (A2) GLA SHLAA Call for Sites 2017 Business led mixed-use development, including provision of SME workspace ,and with an element of residential use. • Archway Town Centre
Ownership Approximate size of site Current/previous use How the site was identified and relevant planning history Allocation and justification Site designations and constraints	Job Centre, 1 Elthorne Road, N19 4AL Department for Environment, Food and Rural Affairs 3,341sqm Job Centre (A2) GLA SHLAA Call for Sites 2017 Business led mixed-use development, including provision of SME workspace ,and with an element of residential use. • Archway Town Centre • Opposite to a locally listed building at 4 Elthorne Road
Ownership Approximate size of site Current/previous use How the site was identified and relevant planning history Allocation and justification Site designations and constraints Development	Job Centre, 1 Elthorne Road, N19 4AL Department for Environment, Food and Rural Affairs 3,341sqm Job Centre (A2) GLA SHLAA Call for Sites 2017 Business led mixed-use development, including provision of SME workspace ,and with an element of residential use. • Archway Town Centre • Opposite to a locally listed building at 4 Elthorne Road • The site is located in the Archway Cultural Quarter area.
Ownership Approximate size of site Current/previous use How the site was identified and relevant planning history Allocation and justification Site designations and constraints	Job Centre, 1 Elthorne Road, N19 4AL Department for Environment, Food and Rural Affairs 3,341sqm Job Centre (A2) GLA SHLAA Call for Sites 2017 Business led mixed-use development, including provision of SME workspace ,and with an element of residential use. • Archway Town Centre • Opposite to a locally listed building at 4 Elthorne Road • The site is located in the Archway Cultural Quarter area. • Upgrades to the wastewater network may be required as a result
Ownership Approximate size of site Current/previous use How the site was identified and relevant planning history Allocation and justification Site designations and constraints Development	Job Centre, 1 Elthorne Road, N19 4AL Department for Environment, Food and Rural Affairs 3,341sqm Job Centre (A2) GLA SHLAA Call for Sites 2017 Business led mixed-use development, including provision of SME workspace ,and with an element of residential use. • Archway Town Centre • Opposite to a locally listed building at 4 Elthorne Road • The site is located in the Archway Cultural Quarter area. • Upgrades to the wastewater network may be required as a result development on this site (including as a result of cumulative
Ownership Approximate size of site Current/previous use How the site was identified and relevant planning history Allocation and justification Site designations and constraints Development	Job Centre, 1 Elthorne Road, N19 4AL Department for Environment, Food and Rural Affairs 3,341sqm Job Centre (A2) GLA SHLAA Call for Sites 2017 Business led mixed-use development, including provision of SME workspace ,and with an element of residential use. • Archway Town Centre • Opposite to a locally listed building at 4 Elthorne Road • The site is located in the Archway Cultural Quarter area. • Upgrades to the wastewater network may be required as a result
Ownership Approximate size of site Current/previous use How the site was identified and relevant planning history Allocation and justification Site designations and constraints Development	Job Centre, 1 Elthorne Road, N19 4AL Department for Environment, Food and Rural Affairs 3,341sqm Job Centre (A2) GLA SHLAA Call for Sites 2017 Business led mixed-use development, including provision of SME workspace ,and with an element of residential use. • Archway Town Centre • Opposite to a locally listed building at 4 Elthorne Road • The site is located in the Archway Cultural Quarter area. • Upgrades to the wastewater network may be required as a result development on this site (including as a result of cumulative impacts). Developers should engage with Thames Water at the
Ownership Approximate size of site Current/previous use How the site was identified and relevant planning history Allocation and justification Site designations and constraints Development	Job Centre, 1 Elthorne Road, N19 4AL Department for Environment, Food and Rural Affairs 3,341sqm Job Centre (A2) GLA SHLAA Call for Sites 2017 Business led mixed-use development, including provision of SME workspace ,and with an element of residential use. • Archway Town Centre • Opposite to a locally listed building at 4 Elthorne Road • The site is located in the Archway Cultural Quarter area. • Upgrades to the wastewater network may be required as a result development on this site (including as a result of cumulative impacts). Developers should engage with Thames Water at the earliest opportunity to determine whether wastewater capacity

ARCH7: 207A Junction Road	
	the bill of the Correct counting and delever of the field of the counting of the bill of the bill of the counting of the bill of t
Address	207A Junction Road, N19 5QA
Ownership	Transport for London
Approximate size of	1,029sqm
site	
Current/previous use	Martial arts centre (D2)
How the site was identified and	GLA SHLAA Call for Sites 2017
relevant planning	
history	
Allocation and	Residential development with potential to reprovide the existing D2
justification	use.
Site designations	In close proximity to Junction Road Cutting SINC
and constraints	Opposite to locally listed buildings at 142-150 Junction Road
Development considerations	 This backland site is constrained by proximity to existing residential uses and the railway line. Development must have regard to the potential impact on the nearby residential properties, and impacts on future residential occupiers in terms of noise and vibration.
Estimated timescale	 Upgrades to the wastewater network may be required as a result development on this site (including as a result of cumulative impacts). Developers should engage with Thames Water at the earliest opportunity to determine whether wastewater capacity exists, including providing information on the phasing of any proposed new housing. 2021/22-2025/26

ARCH8: Brookstone House, 4-6 Elthorne Road	
	the second secon
Address	Brookstone House, 4-6 Elthorne Road, N19 4AJ
Ownership	Mixed private ownership
Approximate size of site	2,520sqm
Current/previous use	Office and warehouse (B1)
How the site was identified and relevant planning history	London Borough of Islington's Call for Sites
Allocation and justification	Provision/intensification of business floorspace through the re- configuration of existing buildings and/or the construction of new buildings/extensions to accommodate additional business floorspace.
Site designations and constraints	 Archway Town Centre. 4 Elthorne Road is locally listed. Adjacent to a locally listed building at 8 Elthorne Road.
Development considerations Estimated timescale	 Use of the car park for development of business uses is strongly encouraged. The site is located in the Archway Cultural Quarter area. Upgrades to the wastewater network may be required as a result development on this site (including as a result of cumulative impacts). Developers should engage with Thames Water at the earliest opportunity to determine whether wastewater capacity exists. 2026/27-2030/31

ARCH9: 724 Hol	Ioway Road
POLIDIKAY ROAD	a de la correctorente ant detererent and
10 0 10	
Address	724 Holloway Road, N19 3JD
Ownership	724 Holloway Road Limited
Approximate size of site	775sqm
Current/previous use	Offices and warehousing (B1/B8)
How the site was identified and relevant planning history	Planning applications: P2016/4533/FUL and P2015/4816/FUL
Allocation and justification	Office led development with main town centre uses at ground floor level.
Site designations and constraints	 Archway Town Centre In close proximity to St. John's Grove Conservation Area Opposite the Grade II* listed St. John's Church Opposite to Upper Holloway Railway Cutting SINC
Development considerations	 Upgrades to the wastewater network may be required as a result development on this site (including as a result of cumulative impacts). Developers should engage with Thames Water at the earliest opportunity to determine whether wastewater capacity exists. The site is located in the Archway Cultural Quarter area.
Estimated timescale	2021/22-2025/26

ARCH10: Elthorne Estate, Archway



Address	Elthorne Estate, Archway, N19 4AG
Ownership	London Borough of Islington
Approximate size of	1,764sqm
site	
Current/previous use	Sports pitch, community facility (D1/D2)
How the site was identified and relevant planning history	London Borough of Islington Housing Service proposals
Allocation and justification	Residential development with associated public realm improvements.
Site designations	 In close proximity to Whitehall Park Conservation Area
and constraints	 Opposite to St. John's Way Verge open space
Development considerations	 Any development should respect the integrity of the existing estate and ensure high quality design. Upgrades to the wastewater network may be required as a result development on this site (including as a result of cumulative impacts). Developers should engage with Thames Water at the earliest opportunity to determine whether wastewater capacity exists, including providing information on the phasing of any proposed new housing.
Estimated timescale	2021/22-2025/26

ARCH11: Dwell House, 619-639 Holloway Road Dwell House, 619-639 Holloway Road, N19 5SS Address Ownership Lordsgrove Limited Approximate size of 2,579sqm site Current/previous use Retail, residential, education (vacant language school), car parking How the site was Pre-application discussions identified and relevant planning history Allocation and Mixed-use residential/business/retail uses. justification Site designations Archway Town Centre • and constraints Adjacent to St. John's Grove Conservation Area • Opposite to the Grade II* listed St. John's Church • Opposite the locally listed St. Gabriel's church at 762 Holloway • Road Development The site is located in Archway Town Centre and should maintain • considerations an active frontage fronting Holloway Road, with retail uses on the ground floor. The site is located in the Archway Cultural Quarter area. Upgrades to the wastewater network may be required as a result • development on this site (including as a result of cumulative impacts). Developers should engage with Thames Water at the earliest opportunity to determine whether wastewater capacity exists, including providing information on the phasing of any proposed new housing. 2021/22-2025/26 Estimated timescale

ARCH12: 798-804 Holloway Road	
	h h h h h h h h h h h h h h h h h h h
Address	798-804 Holloway Road, N19 3JH
Ownership	TPS Abbeydale Archway Limited
Approximate size of site	451sqm
Current/previous use	Retail (A1)
How the site was identified and relevant planning history	Planning permission P2016/4529/FUL
Allocation and justification	Mixed-use development. Retail uses should be provided at ground floor. Business uses are considered suitable on upper floors alongside an element of residential use.
Site designations and constraints	Archway Town CentrePrimary Shopping Area
Development considerations Estimated timescale	 Development should maintain active frontages on Holloway Road. The site is located in the Archway Cultural Quarter area. Upgrades to the wastewater network may be required as a result development on this site (including as a result of cumulative impacts). Developers should engage with Thames Water at the earliest opportunity to determine whether wastewater capacity exists, including providing information on the phasing of any proposed new housing. 2021/22-2025/26

8 Highbury Corner and Lower Holloway

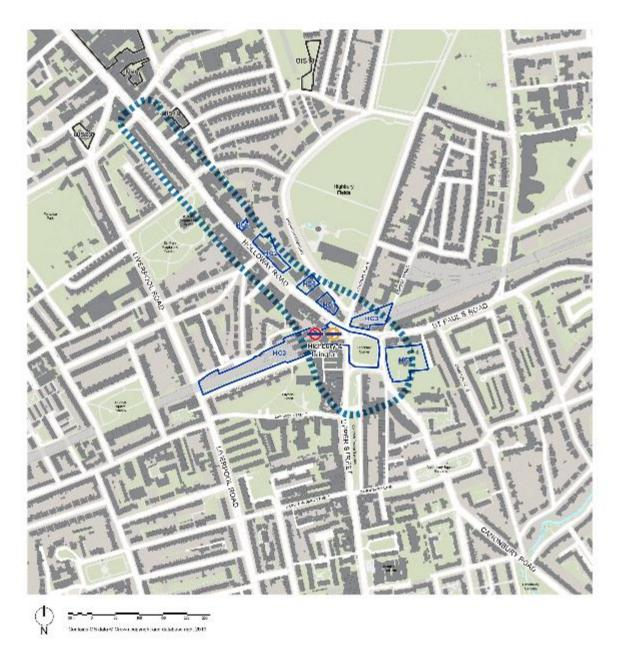
- 8.1 Policy SP8 of the Local Plan Strategic and Development Management Policies DPD sets out the spatial strategy for the Highbury Corner and Lower Holloway area.
- 8.2 The site allocations in this chapter (listed in Table 8.1 below) have been identified as locations within the Spatial Strategy area where development may come forward over the plan period. These sites can contribute towards the Local Plan's priority development needs and provide opportunity to deliver key spatial objectives set out in policy SP8.
- 8.3 The total number of new homes and amount of office floorspace expected to be delivered by the sites within the Spatial Strategy area is identified in Table 1.2.

anocations	
Site reference	Site name
HC1	10, 12, 16-18, 20-22 and 24 Highbury Corner, N5 1RA
HC2	Spring House, 6-38 Holloway Road, N7 8JL
HC3	Highbury and Islington Station, Holloway Road, N5 1RA
HC4	Dixon Clark Court, Canonbury Road, N1 2UR
HC5	2 Holloway Road, N7 8JL and 4 Highbury Crescent, London, N5 1RN
HC6	Land adjacent to 40-44 Holloway Road, N7 8JL

Table 8.1: Highbury Corner and Lower Holloway Spatial Strategy area site allocations

8.4 Figure 8.1 shows the location of the site allocations within the Spatial Strategy area.

Figure 8.1: Location of Highbury Corner and Lower Holloway Spatial Strategy area site allocations

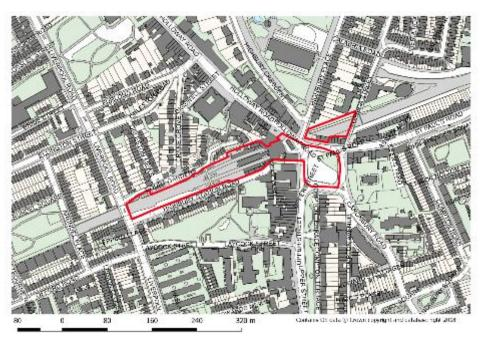


HC1: 10, 12, 16-18, 20-22 and 24 Highbury Corner	
	a 2 2 2 2 2 2 2 2 2 2 2 2 2 2 2 2 2 2 2
Address	10, 12, 16-18, 20-22 and 24 Highbury Corner, N5 1RA
Ownership	London Underground Limited; Folgate Estates Limited
Approximate size of site	714sqm
Current/previous use	Restaurant (A3), the Garage music venue (D2) and disused Highbury & Islington Station entrance
How the site was identified and relevant planning history	Amended allocation (formerly part of 2013 Site Allocation HC2)
Allocation and justification	Commercial-led development with re-provision of a music venue; the reprovided venue should be operational before the existing venue ceases occupation on the current site. Possible new ticket hall with fully step-free access to Victoria Line.
Site designations and constraints	 Highbury Fields Conservation Area Adjacent to Grade II listed buildings at 3 Highbury Crescent Highbury Corner Priority Empoyment Location Lower Holloway Local Shopping Area Adjacent to Highbury Fields Metropolitan Open Land
Development considerations	 The development of a new ticket hall should have fully step-free access. Associated public realm improvements must be provided and the ticket hall (once operational) must not affect the ongoing operation of surrounding businesses. Comprehensive development including this site and adjacent sites could give greater scope for development in order to deliver Local Plan objectives. Upgrades to the wastewater network may be required as a result development on this site (including as a result of cumulative impacts). Developers should engage with Thames Water at the

	earliest opportunity to determine whether wastewater capacity exists.
Estimated timescale	2021/22-2025/26

HC2: Spring House, 6-38 Holloway Road		
Address	Spring House, 6-38 Holloway Road, N7 8JL	
Ownership	Modern Motors (Shoreditch) Limited	
Approximate size of	2,258sqm	
site	Education (D4)	
Current/previous use How the site was	Education (D1)	
identified and relevant planning history	Amended allocation (formerly part of 2013 Site Allocation HC2)	
Allocation and justification	Intensification for commercial/higher education uses.	
Site designations and constraints	 Highbury Corner Priority Employment Location In close proximity to Highbury Fields and St Mary Magdalene Conservation Areas Grade II and locally listed buildings nearby on Highbury Crescent 	
Development	Upgrades to the wastewater network may be required as a result	
considerations	development on this site (including as a result of cumulative impacts). Developers should engage with Thames Water at the earliest opportunity to determine whether wastewater capacity	
	exists.	

HC3: Highbury and Islington Station, Holloway Road



Address	Highbury and Islington Station, Holloway Road, N5 1RA
Ownership	London Underground Limited
Approximate size of site	18,793sqm
Current/previous use	Predominantly vacant land adjacent to and over the railway. Highbury and Islington station, retail and leisure uses including public house (A4).
How the site was identified and relevant planning history	2013 Site Allocation (HC6) - site boundary has been extended to include Highbury Corner roundabout, which should benefit from any public realm improvements.
Allocation and justification	Redevelopment of existing buildings, with potential to deck over the existing railway lines and build above the tracks. There should be a significant element of open space, public realm and station forecourt improvements. The station will be retained. Mixed use development is appropriate with active ground floor retail, leisure and cultural uses encouraged on those parts of the site fronting on to the station forecourt, Highbury Corner and Holloway Road. B1(a) office uses should be prioritised above the station.
Site designations and constraints	 Partially within Highbury Corner Priority Employment Location Partially within Lower Holloway Local Shopping Area Highbury Island public open space North London Line – East and West SINCs Site is located within a groundwater Source Protection Zone There are a number of Grade II listed buildings in close proximity to the site.
Development considerations	Development should be sensitively designed with regard to overlooking, overshadowing and train noise. Development of this site may entail decking over the railway line. The impact of any

	 proposed scheme on adjoining and surrounding residential properties will be a key consideration. HS1 tunnels pass beneath the site. Upgrades to the wastewater network may be required as a result development on this site (including as a result of cumulative impacts). Developers should engage with Thames Water at the earliest opportunity to determine whether wastewater capacity exists.
Estimated timescale	2031/32-2035/36

.

HC4: Dixon Clark Court, Canonbury Road		
20 CONF ON LERACE		
Address	Dixon Clark Court, Canonbury Road, N1 2UR	
Ownership	London Borough of Islington	
Approximate size of site	5,076sqm	
Current/previous use	Residential, with associated amenity and car parking space	
How the site was identified and relevant planning history	Planning application P2017/2936/FUL (granted subject to completion of legal agreement, March 2018)	
Allocation and justification	Additional housing, community space and public realm improvements.	
Site designations and constraints	 Adjacent to Canonbury Conservation Area Several Grade II listed buildings in the vicinity of the site, on Compton Terrace and Compton Road Several locally listed buildings on St. Paul's Road Highbury Island open space nearby Site is located within a groundwater Source Protection Zone 	
Development considerations	 Upgrades to the wastewater network may be required as a result development on this site (including as a result of cumulative impacts). Developers should engage with Thames Water at the earliest opportunity to determine whether wastewater capacity exists, including providing information on the phasing of any proposed new housing. 	
Estimated timescale	2021/22-2025/26	

HC5: 2 Holloway Road and 4 Highbury Crescent		
Address	2 Holloway Road, N7 8JL and 4 Highbury Crescent, London, N5 1RN	
Ownership Approximate size of site	Folgate Estates Limited 986sqm	
Current/previous use	Retail (A1) and residential (C3)	
How the site was identified and relevant planning history	Pre-application discussions	
Allocation and justification	Mixed use commerical and residential redevelopment. Retail frontage onto Holloway to be retained. Any proposal should include business floorspace.	
Site designations and constraints	 Highbury Corner Priority Employment Location Highbury Fields Conservation Area Adjacent to Highbury Fields Metropolitan Open Land Adjacent to Grade II listed buildings at 3 Highbury Crescent Partially within Lower Holloway Local Shopping Area 	
Development considerations	 Development should be sensitively designed with regard to the Grade II listed building that adjoins the site. There is an opportunity to remove the car park and build out to the existing building line, to create a continuous, active frontage along Holloway Road. 	
	 Comprehensive development including this site and adjacent sites could give greater scope for development in order to deliver Local Plan objectives. Upgrades to the wastewater network may be required as a result development on this site (including as a result of cumulative impacts). Developers should engage with Thames Water at the earliest opportunity to determine whether wastewater capacity 	

	exists, including providing information on the phasing of any proposed new housing.
Estimated timescale	2021/22-2025/26

HC6: Land adjacent to 40-44 Holloway Road		
Address	Land adjacent to 40-44 Holloway Road, N7 8JL	
Ownership	Folgate Estates Limited	
Approximate size of site	250sqm	
Current/previous use	Vacant land	
How the site was identified and relevant planning history	Pre-application discussions	
Allocation and	Business-led development in line with Priority Employment	
justification	Location designation.	
Site designations and constraints	 Highbury Corner Priority Employment Location Grade II listed buildings to rear of the site, at 11-12 Highbury Crescent 	
Development considerations	 An active frontage should be provided at ground floor level. Upgrades to the wastewater network may be required as a result development on this site (including as a result of cumulative impacts). Developers should engage with Thames Water at the earliest opportunity to determine whether wastewater capacity exists. 	

9 Other important sites

- 9.1 The site allocations in this chapter (listed in Table 9.1 below) have been identified as locations where development may come forward over the plan period. The sites are not within a Spatial Strategy area but they will still contribute towards the Local Plan's priority development needs.
- 9.2 The total number of new homes and amount of office floorspace expected to be delivered by these other important sites is identified in Table 1.2.

Site reference	Site name
OIS1	Leroy House, 436 Essex Road, N1 3QP
OIS2	The Ivories, 6-8 Northampton Street, N1 2HY
OIS3	Belgravia Workshops, 157-163 Marlborough Road, N19 4NF
OIS4	1 Kingsland Passage and the BT Telephone Exchange, Kingsland Green, Dalston, E8 2BB
OIS5	Bush Industrial Estate, Station Road, N19 5UN
OIS6	Site of Harvist Under Fives, 100 Hornsey Road, N7 7NG
OIS7	Highbury Delivery Office, 2 Hamilton Lane, N5 1SW
OIS8	Legard Works, 17a Legard Road, N5 1DE
OIS9	Ladbroke House, 62-66 Highbury Grove, N5 2AD
OIS10	500-502 Hornsey Road and Grenville Works, 2A Grenville Road, N19 4EH
OIS11	Park View Estate, Collins Road, N5
OIS12	202-210 Fairbridge Road, N19 3HT
OIS13	Highbury Roundhouse Community Centre, 71 Ronald's Road, N5 1XB
OIS14	17-23 Beaumont Rise, N19 3AA
OIS15	Athenaeum Court, 94 Highbury New Park, N5 2DN
OIS16	Harvist Estate Car Park, N7 7NJ
OIS17	Hathersage and Besant Courts, Newington Green, N1 4RF
OIS18	Wedmore Estate Car Park, N19 4NU
OIS19	25-27 Horsell Road, N5 1XL
OIS20	Vernon Square, Penton Rise, WC1X 9EW
OIS21	Former railway sidings adjacent to and potentially including Caledonian Road Station

Table 9.1: Other important site allocations

OIS22	114 Balls Pond Road and land on the west side of King Henry's Walk
OIS23	1 Lowther Road, N7 8US
OIS24	Pentonville Prison
OIS25	Charles Simmons House, 3 Margery Street, WC1X 0HP
OIS26	Amwell Street Water Pumping Station, EC1R

9.3 Figure 9.1 shows the location of the site allocations outside identified Spatial Strategy areas.

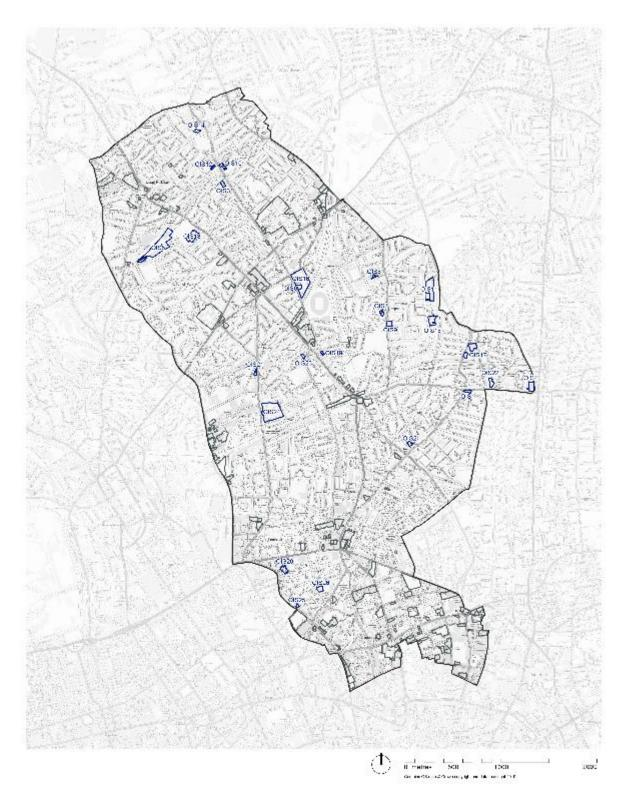
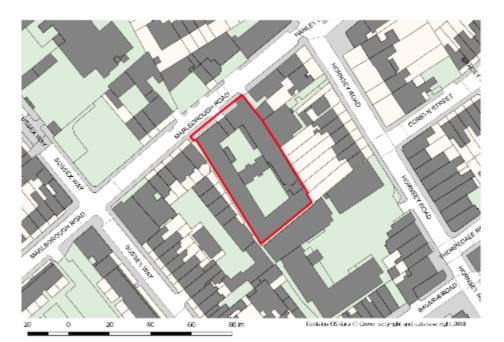


Figure 9.1: Location of site allocations outside Spatial Strategy areas

OIS1: Leroy House, 436 Essex Road		
Address	Leroy House, 436 Essex Road, N1 3QP	
Ownership	Workspace 14 Limited	
Approximate size of site	1,768sqm	
Current/previous use	Offices, studios, workshops, meeting/event space (B1 use)	
How the site was identified and relevant planning history	2013 Site Allocation (OIS3); planning application P2017/3081/FUL (registered)	
Allocation and	Refurbishment of employment space for small/medium sized	
justification	enterprises. There may be some scope for intensification of business	
	space, to provide improved quality and quantity of spaces for	
	small/medium sized enterprises.	
Site designations	Balls Pond Road West Priority Employment Location	
and constraints	 Adjacent to the Canonbury Conservation Area Grade II* listed building nearby on Essex Road (the former St. Paul's Church) and Grade II listed buildings at 178-190 Ball's Pond Road 	
Development	Development should be of high quality design given the site's	
considerations	prominent location at the junction of the busy Essex Road and Balls Pond Road	
	Public realm and pedestrian improvements are encouraged.	
	An active frontage should be provided at ground floor level.	
	 Upgrades to the wastewater network may be required as a result development on this site (including as a result of cumulative impacts). Developers should engage with Thames Water at the earliest opportunity to determine whether wastewater capacity exists. 	
Estimated timescale	2021/22-2025/26	

OIS2: The Ivories, 6-8 Northampton Street		
Address	The Ivories, 6-8 Northampton Street, N1 2HY	
Ownership	Workspace 14 Limited	
Approximate size of site	1,556sqm	
Current/previous use	Offices/studios (B1)	
How the site was identified and relevant planning history	2013 Site Allocation (OIS5)	
Allocation and justification	Refurbishment of business space for small/medium sized enterprises. There may be some scope for intensification of business space, to provide improved quality and quantity of spaces for small/medium sized enterprises.	
Site designations and constraints	 Northampton Street Priority Employment Location In close proximity to East Canonbury and Canonbury Conservation Areas 	
Development considerations	 Proposals should respect the amenity of neighbouring residential properties. This site plays a valuable role in supporting a variety of small business, arts, cultural and educational organisations in the borough, therefore its retention and possible improvements to strengthen this role is supported. Upgrades to the wastewater network may be required as a result development on this site (including as a result of cumulative impacts). Developers should engage with Thames Water at the earliest opportunity to determine whether wastewater capacity exists. 	
Estimated timescale	2026/27-2030/31	

OIS3: Belgravia Workshops, 157-163 Marlborough Road



Address	Belgravia Workshops, 157-163 Marlborough Road, N19 4NF
Ownership	Workspace 14 Limited
Approximate size of site	1943sqm
Current/previous use	Studios/workshops
How the site was identified and relevant planning history	2013 Site Allocation (OIS6)
Allocation and justification	Refurbishment of business space for small/medium sized enterprises. There may be some scope for intensification of business space, to provide improved quality and quantity of spaces for small/medium sized enterprises.
Site designations and constraints	 Hornsey Road/Marlborough Road Priority Employment Location Locally listed buildings nearby at 427-429 Hornsey Road
Development considerations	 This site plays a valuable role in supporting a variety of small business, arts, cultural and educational organisations in the borough, therefore its retention and possible improvements to strengthen this role is supported. Upgrades to the wastewater network may be required as a result development on this site (including as a result of cumulative impacts). Developers should engage with Thames Water at the earliest opportunity to determine whether wastewater capacity exists.
Estimated timescale	2026/27-2030/31

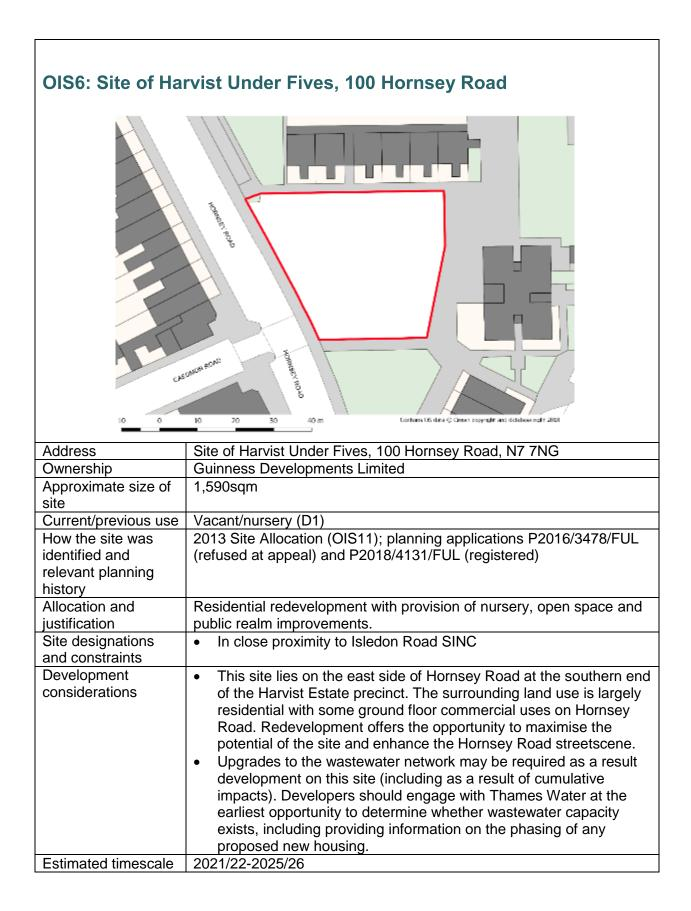
OIS4: 1 Kingsland Passage and the BT Telephone Exchange, Kingsland Green



Address	1 Kingsland Passage and the BT Telephone Exchange, Kingsland Green, Dalston, E8 2BB
Ownership	MRC Pension Trust Limited; British Telecommunications PLC
Approximate size of site	4,734sqm
Current/previous use	1 Kingsland Passage is currently used as offices (B1). Some of the telephone exchange is still in use but most of the building is vacant.
How the site was identified and relevant planning history	2013 Site Allocation (OIS7) and planning permission P2016/4155/FUL
Allocation and justification	Mixed use commercial and residential development, which maximises the provision of office use at the ground floor and lower levels. Development which improves the quality and quantity of existing business floorspace provision is encouraged. 1 Kingsland Passage has planning permission for 360sqm of additional B1(a) office floorspace.
Site designations and constraints	 Balls Pond Road East Priority Employment Location Archaeological Priority Area: Kingsland Medieval Hamlet (Tier 2)
Development considerations	 New development should improve permeability between the neighbouring Burder Close Estate. Comprehensive development of 1 Kingsland Passage and the BT Telephone Exchange is encouraged. Some accommodation for a new exchange will need to be reprovided on-site or nearby. This is likely to be significantly smaller than the current building. The site falls within the Crossrail 2 safeguarding limits (March 2015). Liaison with Crossrail 2 should take place at an early stage as part of any development proposals for this site.

	This site is adjacent to Dalston (in the London Borough of
	Hackney) which will be subject to significant growth/change over
	the next 10-15 years and has scope for intensification to provide
	for employment and housing.
	 Upgrades to the wastewater network may be required as a result
	development on this site (including as a result of cumulative
	impacts). Developers should engage with Thames Water at the
	earliest opportunity to determine whether wastewater capacity
	exists, including providing information on the phasing of any
	proposed new housing.
	Upgrades to the existing water network infrastructure may be
	required as a result of demand anticipated from development on
	this site (including as a result of cumulative impacts). Developers
	should engage with Thames Water at the earliest opportunity to
	determine the specific impact on infrastructure.
Estimated timescale	2026/27-2030/31

OIS5: Bush Industrial Estate, Station Road		
Address	Bush Industrial Estate, Station Road, N19 5UN	
Ownership	British Telecommunications PLC; Coal Pension Properties Limited	
Approximate size of site	33,907sqm	
Current/previous use	Warehousing (B2/B8)	
How the site was identified and relevant planning history	2013 Site Allocation (OIS9) and GLA SHLAA Call for Sites 2017	
Allocation and justification	Retention and intensification for industrial uses (B1(c), B2 and B8). Office floorspace will only be acceptable as part of a hybrid workspace scheme.	
Site designations and constraints	 Station Road Locally Significant Industrial Site In close proximity to St. John's Grove Conservation Area Locally listed buildings nearby at 142 and 144 Huddleston Road Whittington Park, Foxham Gardens and Tufnell Park Open Spaces located nearby Foxham Gardens SINC Partially within protected viewing corridors 	
Development considerations	 Adequate access and servicing arrangements in relation to industrial uses should be incorporated into any proposal. Delivery and servicing should be accommodated on-site 	
Estimated timescale	2026/27-2030/31	



OIS7: Highbury Delivery Office, 2 Hamilton Lane		
2 0 20 20 20 60 80 Contract C		
Address	Highbury Delivery Office, 2 Hamilton Lane, N5 1SW	
Ownership	Saichania Limited	
Approximate size of site	1,447sqm	
Current/previous use	Sui Generis delivery office	
How the site was identified and relevant planning history	Planning application P2017/3805/FUL (refused)	
Allocation and justification	Retention and re-provision of business floorspace, an element of residential use may be acceptable.	
Site designations	Highbury Fields Conservation Area	
and constraints	 Grade II listed properties nearby on Highbury Park Archaeological Priority Area: Highbury Grange and Manor House (Tier 2) 	
Development considerations	 Given the backland location, any development should be subordinate to the buildings that front the street. 	
Estimated timescale	 Upgrades to the wastewater network may be required as a result development on this site (including as a result of cumulative impacts). Developers should engage with Thames Water at the earliest opportunity to determine whether wastewater capacity exists, including providing information on the phasing of any proposed new housing. 2021/22-2025/26 	
Estimated timescale		

OIS8: Legard Works, 17a Legard Road	
Address	Legard Works, 17a Legard Road, N5 1DE
Ownership	Re-Creo (Legard Road) Limited
Approximate size of site	909sqm
Current/previous use	B1 and B8
How the site was identified and relevant planning history	Planning permission P2017/3833/FUL
Allocation and	Retention and re-provision of business floorspace, and potential for
justification	limited intensification of business use.
Site designations	None
and constraints	
Development	Adequate access and servicing arrangements in relation to the
considerations	proposed business use should be incorporated into any proposal.
Estimated timescale	2021/22-2025/26

OIS9: Ladbroke House, 62-66 Highbury Grove	
	A C de la 2 der carege as catesenge 20
Address	Ladbroke House, 62-66 Highbury Grove, N5 2AD
Ownership	Education Funding Agency
Approximate size of site	2,564sqm
Current/previous use	Education (D1)
How the site was identified and relevant planning history	Planning permission P2017/3006/FUL
Allocation and justification	Retention of education use.
Site designations and constraints	 Highbury Fields Conservation Area Grade II listed Christ Church and Vicarage nearby Locally listed building adjacent at 60 Highbury Grove In close proximity to Highbury Grove Clock Tower Open Space and Highbury Fields Metropolitan Open Land and SINC.
Development considerations	No site specific considerations, relevant policies apply.
Estimated timescale	2021/22-2025/26

OIS10: 500-502 Hornsey Road and Grenville Works, 2A Grenville Road



Address	500-502 Hornsey Road and Grenville Works, 2A Grenville Road, N19 4EH
Ownership	Private ownership
Approximate size of site	1,950sqm
Current/previous use	Light industrial (B1(c))
How the site was identified and relevant planning history	Planning application P2016/1642/FUL (refused)
Allocation and justification	Business-led redevelopment with re-provision and intensification for business use (particularly B1(c)).
Site designations and constraints	 Hornsey Road/Marlborough Road Priority Employment Location In close proximity to the Upper Holloway Railway Cutting SINC
Development considerations	• Appropriate servicing and delivery arrangements for proposed business use should be accommodated on-site and not result in unacceptable congestion on the local highways or cause harm to neighbouring amenity.
	 Upgrades to the wastewater network may be required as a result development on this site (including as a result of cumulative impacts). Developers should engage with Thames Water at the earliest opportunity to determine whether wastewater capacity exists.
Estimated timescale	2021/22-2025/26

OIS11: Park View Estate, Collins Road		
Address	Park View Estate, Collins Road, N5	
Ownership	London Borough of Islington	
Approximate size of site	17,796sqm	
Current/previous use	Sui Generis (pram sheds and garages)	
How the site was identified and relevant planning history	Planning permission P2017/2444/FUL	
Allocation and justification	Residential development including the provision/improvement of residential amenity space, community floorspace; and public realm improvements.	
Site designations and constraints	 Adjacent to the Highbury New Park Conservation Area Locally listed buildings at 120-126 Highbury New Park and 169 Green Lanes 	
Development considerations Estimated timescale	 Any development should respect the integrity of the existing estate and ensure high quality design. Upgrades to the wastewater network may be required as a result development on this site (including as a result of cumulative impacts). Developers should engage with Thames Water at the earliest opportunity to determine whether wastewater capacity exists, including providing information on the phasing of any proposed new housing. 2021/22-2025/26 	

OIS12: 202-210 Fairbridge Road



Address	202-210 Fairbridge Road, N19 3HT
Ownership	Dominvs Property Developments Limited
Approximate size of	967sqm
site	
Current/previous use	MOT garage (B2 use class)
How the site was identified and	Planning permission P2017/2754/FUL
relevant planning history	
Allocation and	The site has planning permission for a mixed use business (B1 and
justification	B8) and residential scheme.
	Should the site be subject to further amendments or new applications, proposals should prioritise intensification of business floorspace.
Site designations and constraints	 Hornsey Road/Marlborough Road Priority Employment Location Adjacent to the Upper Holloway Railway Cutting SINC
Development considerations	• The building should be designed to avoid harm to residential amenity from sources of noise and vibration, particularly from the adjacent rail line.
	 Adequate access and servicing arrangements in relation to the proposed business/industrial use should be incorporated into any proposal.
	• Upgrades to the wastewater network may be required as a result development on this site (including as a result of cumulative impacts). Developers should engage with Thames Water at the earliest opportunity to determine whether wastewater capacity exists.
Estimated timescale	2021/22-2025/26
<u>.</u>	

OIS13: Highbury Roundhouse Community Centre, 71 Ronald's Road

	a b b b b b b b b b b b b b b b b b b b
Address	Highbury Roundhouse Community Centre, 71 Ronald's Road, N5 1XB
Ownership	London Borough of Islington
Approximate size of site	1,874sqm
Current/previous use	Community Centre (D1)
How the site was identified and relevant planning history	Planning permission P2013/0311/FUL
Allocation and	Re-provision of the community centre. Residential development may
justification	be acceptable on the Ronalds Road frontage.
Site designations and constraints	 In close proximity to Whistler Street and Highbury Fields Conservation Areas Adjacent to locally listed buildings at 73 Ronalds Road and 1 Battledean Road Adjacent to Arvon Road and Olden Gardens Open Space Adjacent to Drayton Park/Olden Garden SINC
Development	 Upgrades to the wastewater network may be required as a result
considerations	development on this site (including as a result of cumulative
	impacts). Developers should engage with Thames Water at the earliest opportunity to determine whether wastewater capacity exists, including providing information on the phasing of any proposed new housing.
Estimated timescale	2021/22-2025/26

OIS14: 17-23 Beaumont Rise		
Address	17-23 Beaumont Rise, N19 3AA	
Ownership	London Borough of Islington	
Approximate size of site	1,609sqm	
Current/previous use How the site was identified and relevant planning history	Vacant council building (previously Elthorne Community Care Centre) Planning permission P2017/2330/FUL	
Allocation and justification	New housing including supported living accommodation, with provision of staff facilities, private and communal amenity space and communal rooms.	
Site designations and constraints	 In close proximity to Elthorne Park and Sunnyside Gardens open spaces In close proximity to the Margaret MacMillan Nursery School and Elthorne Park and Sunnyside Gardens SINCs 	
Development considerations Estimated timescale	 The site contains a large amount of greenspace with a significant variety of plant and tree species. Any proposal should seek to retain and enhance the overall ecological value of the site. Upgrades to the wastewater network may be required as a result development on this site (including as a result of cumulative impacts). Developers should engage with Thames Water at the earliest opportunity to determine whether wastewater capacity exists, including providing information on the phasing of any proposed new housing. 2021/22-2025/26 	

OIS15: Athenaeum Court, 94 Highbury New Park		
Address	Athenaeum Court, 94 Highbury New Park, N5 2DN	
Ownership	London Borough of Islington	
Approximate size of site	1,070sqm	
Current/previous use	Housing estate	
How the site was identified and relevant planning history	Pre-application discussions with London Borough of Islington Housing Service	
Allocation and justification	Infill residential development	
Site designations	Adjacent to the Highbury New Park Conservation Area	
and constraints	 Adjacent to the Highbory New Function Alexandres Adjacent to and opposite a number of Grade II listed buildings at 55-73 and 80-90 Highbury New Park Partially within Archaeological Priority Area: New River and New River Head Reservoirs (Tier 2) In close proximity to Petherton Green Open Space 	
Development considerations Estimated timescale	 Any development should respect the integrity of the existing estate and ensure high quality design. Upgrades to the wastewater network may be required as a result development on this site (including as a result of cumulative impacts). Developers should engage with Thames Water at the earliest opportunity to determine whether wastewater capacity exists, including providing information on the phasing of any proposed new housing. 2021/22-2025/26 	

ototo Car Dark 4

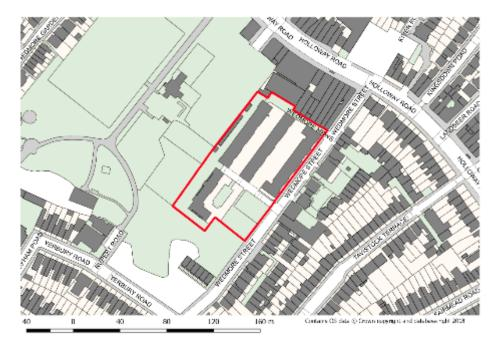
OIS16: Harvist E	OIS16: Harvist Estate Car Park	
OIS16: Harvist Estate Car Park		
Address	Harvist Estate Car Park, N7 7NJ	
Ownership	London Borough of Islington	
Approximate size of site	31,879sqm	
Current/previous use	Housing estate	
How the site was identified and relevant planning history	Application P2018/2767/FUL (registered)	
Allocation and justification	Residential development with associated amenity space and improvements to the public realm.	
Site designations and constraints	Adjacent to the Isledon Road SINC	
Development considerations Estimated timescale	 Any development should respect the integrity of the existing estate and ensure high quality design. Upgrades to the wastewater network may be required as a result development on this site (including as a result of cumulative impacts). Developers should engage with Thames Water at the earliest opportunity to determine whether wastewater capacity exists, including providing information on the phasing of any proposed new housing. 2021/22-2025/26 	

OIS17: Hathersage and Besant Courts, Newington Green



AddressHathersage and Besant Courts, Newington Green, N1 4RFOwnershipLondon Borough of IslingtonApproximate size of site6,942sqmCurrent/previous useVarious sites within existing estate including car parking and other underused spacesHow the site was identified and relevant planning historyLondon Borough of Islington Housing Service proposalsAllocation and justificationNew housing, play space, open spaceand improvements to communal facilities and landscaping.Site designations and constraints• Newington Green Conservation Area• Partially within Archaeological Priority Area: Newington Green Hamlet (Tier 2)• Locally listed buildings in close proximity to the site at 125 Newington Green Road and 90 Mildmay Park• Opposite Newington Green Road and ensure high quality design.• Any proposal should improve permeability and create links through the estate to Newington Green Road.• Any development considerations• Upgrades to the wastewater network may be required as a result development on this site (including as a result of cumulative impacts). Developers should engage with Thames Water at the earliest opportunity to determine whether wastewater capacity exists, including providing information on the phasing of any proposed new housing.Estimated timescale2021/22-2025/26		
Approximate size of site6,942sqmCurrent/previous useVarious sites within existing estate including car parking and other underused spacesHow the site was identified and relevant planning historyLondon Borough of Islington Housing Service proposalsAllocation and justificationNew housing, play space, open spaceand improvements to communal facilities and landscaping.Site designations and constraints• Newington Green Conservation Area• Newington Green Road and 90 Mildmay Park• Opposite Newington Green Gardens Open Space and SINCDevelopment considerations• Any proposal should improve permeability and create links through the estate to Newington Green Road.• Any development should respect the integrity of the existing estate and ensure high quality design.• Upgrades to the wastewater network may be required as a result development on this site (including as a result of cumulative impacts). Developers should engage with Thames Water at the earliest opportunity to determine whether wastewater capacity exists, including providing information on the phasing of any proposed new housing.	Address	Hathersage and Besant Courts, Newington Green, N1 4RF
siteCurrent/previous useVarious sites within existing estate including car parking and other underused spacesHow the site was identified and relevant planning historyLondon Borough of Islington Housing Service proposalsAllocation and justificationNew housing, play space, open spaceand improvements to communal facilities and landscaping.Site designations and constraints• Newington Green Conservation Area • Partially within Archaeological Priority Area: Newington Green Hamlet (Tier 2)Development considerations• Any proposal should improve permeability and create links through the estate to Newington Green Road.• Any development should respect the integrity of the existing estate and ensure high quality design.• Upgrades to the wastewater network may be required as a result development on this site (including as a result of cumulative impacts). Developers should engage with Thames Water at the earliest opportunity to determine whether wastewater capacity exists, including providing information on the phasing of any proposed new housing.	Ownership	London Borough of Islington
Current/previous useVarious sites within existing estate including car parking and other underused spacesHow the site was identified and relevant planning historyLondon Borough of Islington Housing Service proposalsAllocation and justificationNew housing, play space, open spaceand improvements to communal facilities and landscaping.Site designations and constraints• Newington Green Conservation Area • Partially within Archaeological Priority Area: Newington Green Hamlet (Tier 2)Development considerations• Any proposal should improve permeability and create links through the estate to Newington Green Road.• Any development should respect the integrity of the existing estate and ensure high quality design.• Upgrades to the wastewater network may be required as a result development on this site (including as a result of cumulative impacts). Developers should engage with Thames Water at the earliest opportunity to determine whether wastewater capacity exists, including providing information on the phasing of any proposed new housing.	Approximate size of	6,942sqm
How the site was identified and relevant planning historyLondon Borough of Islington Housing Service proposalsAllocation and justificationNew housing, play space, open spaceand improvements to communal facilities and landscaping.Site designations and constraints• Newington Green Conservation Area • Partially within Archaeological Priority Area: Newington Green Hamlet (Tier 2)• Locally listed buildings in close proximity to the site at 125 Newington Green Road and 90 Mildmay Park • Opposite Newington Green Road.• Any proposal should improve permeability and create links through the estate to Newington Green Road.• Any development considerations• Upgrades to the wastewater network may be required as a result development on this site (including as a result of cumulative impacts). Developers should engage with Thames Water at the earliest opportunity to determine whether wastewater capacity exists, including providing information on the phasing of any proposed new housing.	site	
identified and relevant planning historyNew housing, play space, open spaceand improvements to communal facilities and landscaping.Allocation and justificationNew housing, play space, open spaceand improvements to communal facilities and landscaping.Site designations and constraints• Newington Green Conservation Area • Partially within Archaeological Priority Area: Newington Green Hamlet (Tier 2)• Locally listed buildings in close proximity to the site at 125 Newington Green Road and 90 Mildmay Park • Opposite Newington Green Road.Development considerations• Any proposal should improve permeability and create links through the estate to Newington Green Road.• Any development should respect the integrity of the existing estate and ensure high quality design.• Upgrades to the wastewater network may be required as a result development on this site (including as a result of cumulative impacts). Developers should engage with Thames Water at the earliest opportunity to determine whether wastewater capacity exists, including providing information on the phasing of any proposed new housing.	Current/previous use	underused spaces
justificationfacilities and landscaping.Site designations and constraints• Newington Green Conservation Area• Partially within Archaeological Priority Area: Newington Green Hamlet (Tier 2)• Locally listed buildings in close proximity to the site at 125 Newington Green Road and 90 Mildmay Park• Opposite Newington Green Gardens Open Space and SINCDevelopment considerations• Any proposal should improve permeability and create links through the estate to Newington Green Road.• Any development should respect the integrity of the existing estate and ensure high quality design.• Upgrades to the wastewater network may be required as a result development on this site (including as a result of cumulative impacts). Developers should engage with Thames Water at the earliest opportunity to determine whether wastewater capacity exists, including providing information on the phasing of any proposed new housing.	identified and relevant planning	London Borough of Islington Housing Service proposals
 Site designations and constraints Newington Green Conservation Area Partially within Archaeological Priority Area: Newington Green Hamlet (Tier 2) Locally listed buildings in close proximity to the site at 125 Newington Green Road and 90 Mildmay Park Opposite Newington Green Gardens Open Space and SINC Development considerations Any proposal should improve permeability and create links through the estate to Newington Green Road. Any development should respect the integrity of the existing estate and ensure high quality design. Upgrades to the wastewater network may be required as a result development on this site (including as a result of cumulative impacts). Developers should engage with Thames Water at the earliest opportunity to determine whether wastewater capacity exists, including providing information on the phasing of any proposed new housing. 		
 Development considerations Any proposal should improve permeability and create links through the estate to Newington Green Road. Any development should respect the integrity of the existing estate and ensure high quality design. Upgrades to the wastewater network may be required as a result development on this site (including as a result of cumulative impacts). Developers should engage with Thames Water at the earliest opportunity to determine whether wastewater capacity exists, including providing information on the phasing of any proposed new housing. 		 Newington Green Conservation Area Partially within Archaeological Priority Area: Newington Green Hamlet (Tier 2) Locally listed buildings in close proximity to the site at 125 Newington Green Road and 90 Mildmay Park
		 Any proposal should improve permeability and create links through the estate to Newington Green Road. Any development should respect the integrity of the existing estate and ensure high quality design. Upgrades to the wastewater network may be required as a result development on this site (including as a result of cumulative impacts). Developers should engage with Thames Water at the earliest opportunity to determine whether wastewater capacity exists, including providing information on the phasing of any
	Estimated timescale	2021/22-2025/26

OIS18: Wedmore Estate Car Park



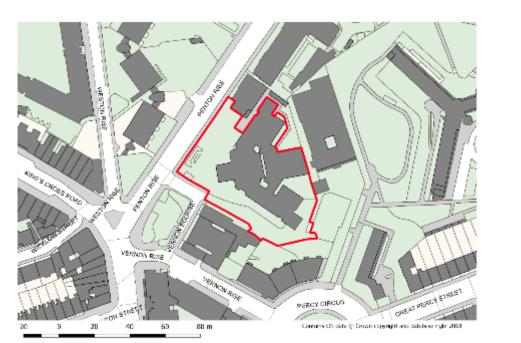
Address	Wedmore Estate Car Park, N19 4EG
Ownership	London Borough of Islington
Approximate size of	8,296sqm
site	
Current/previous use	Housing estate
How the site was	Planning application P2017/4763/FUL
identified and	
relevant planning	
history	
Allocation and	Residential development
justification	
Site designations and constraints	Adjacent to Mercers Road/Tavistock Terrace Conservation Area
	Adjacent to Whittington Park Open Space and SINC
Development considerations	 Any development should respect the integrity of the existing estate and ensure high quality design
	 Development proposals should provide a street frontage onto Wedmore Street.
	 Landscape and public realm improvements should be incorporated into any new development, as well as the re-provision of the existing playground.
	• Upgrades to the wastewater network may be required as a result development on this site (including as a result of cumulative impacts). Developers should engage with Thames Water at the earliest opportunity to determine whether wastewater capacity
	exists, including providing information on the phasing of any
	proposed new housing.
Estimated timescale	2021/22-2025/26

OIS19: 25-27 Horsell Road



Address	25-27 Horsell Road, N5 1XL
Ownership	CER Horsell Road S.A.R.L
Approximate size of	814sqm
site	
Current/previous use	Office floorspace
How the site was	London Borough of Islington's Call for Sites; planning application
identified and	P2015/1655/FUL
relevant planning	
history	
Allocation and justification	Planning Committee resolved to approve planning application ref: P2015/1655/FUL on 18/07/2016, subject to legal agreement as yet unsigned, for mixed use development including residential uses and reconfigured office use.
	Should the site be subject to further amendments or new applications, intensification of business floorspace should be prioritised.
Site designations	 Adjacent to the St. Mary Magdalene Conservation Area
and constraints	 Adjacent to locally listed building at 1 Ronalds Road
Development considerations	No site specific considerations, relevant policies apply.
Estimated timescale	2021/22-2025/26

OIS20: Vernon Square, Penton Rise



Address	Vernon Square, Penton Rise, WC1X 9EW
Ownership	SOAS University of London
Approximate size of	3,840sqm
site	
Current/previous use	Vacant, previously used as higher education facilities by SOAS.
How the site was	Response to Site Allocations Direction of Travel consultation (2018).
identified and	
relevant planning	
history	
Allocation and	Refurbishment/redevelopment for business-led development, subject
justification	to justifying the loss of social infrastructure.
Site designations	Central Activities Zone (CAZ)
and constraints	Northdown Street Priority Employment Location
	New River Conservation Area
	In close proximity to Grade II listed Bevin Court Estate
	In close proximity to Vernon Square and Holford Gardens Open
	Spaces
	Partially within a protected viewing corridor
Development	Development proposals should look to retain and refurbish the
considerations	existing building, which is considered to make a positive
	contribution to the Conservation Area.
Estimated timescale	2026/27-2030/31

OIS21: Former railway sidings adjacent to Caledonian Road Station	
Address	Former railway sidings adjacent to and potentially including Caledonian Road Station
Ownership	London Underground Limited
Approximate size of site	1,103sqm
Current/previous use	London Underground Station and former railway sidings
How the site was identified and relevant planning history	Islington Tall Buildings Study
Allocation and justification	Residential-led, mixed use development including the introduction of retail uses at ground level. The station must be retained and protected.
Site designations and constraints	 Partially within the Caledonian Road (Cottage Road) Local Shopping Area Partially within the Holloway Road to Caledonian Road Railsides SINC Caledonian Road Station is a Grade II listed building, and 467 Caledonian Road, which forms part of the site, is locally listed
Development considerations	 The Islington Tall Buildings Study suggests that air rights above the Grade II listed station could be utilised to accommodate a special local landmark building up to a height of 12 storeys (37m). This would enhance the townscape of the Caledonian Road Station hub and contribute to a unique identity at this important gateway. Any development must protect, enhance and contribute to biodiversity value of the site. Any development should ensure that noise and vibration impacts from the rail line are prevented/mitigated.

	 Development should not adversely impact the operation of the station. Upgrades to the wastewater network may be required as a result development on this site (including as a result of cumulative impacts). Developers should engage with Thames Water at the earliest opportunity to determine whether wastewater capacity exists, including providing information on the phasing of any proposed new housing.
Estimated timescale	2026/27-2030/31

OIS22: 114 Balls Pond Road and 1 King Henry's Walk	
Address	114 Balls Pond Road and 1 King Henry's Walk, N1 4NL
Ownership	London Power Networks Plc
Approximate size of site	3,048sqm
Current/previous use	Electricity substation
How the site was	Through review of Islington's Employment Growth Areas/Priority
identified and	Employment Locations.
relevant planning	
history	
Allocation and justification	Residential development.
Site designations and constraints	None
Development	Any redevelopment would be subject to UK Power Networks
considerations	determining that the site was surplus to requirements.
Estimated timeseele	 Upgrades to the wastewater network may be required as a result development on this site (including as a result of cumulative impacts). Developers should engage with Thames Water at the earliest opportunity to determine whether wastewater capacity exists, including providing information on the phasing of any proposed new housing.
Estimated timescale	2026/27-2030/31

OIS23: 1 Lowther Road	
Citezet i zenergen ad ábies efetet	
Address	1 Lowther Road, N7 8US
Ownership	Camden and Islington NHS Foundation Trust
Approximate size of site	1,101sqm
Current/previous use	Healthcare (D1)
How the site was identified and relevant planning history	NHS Estates review
Allocation and justification	Protection of the existing healthcare use of the site. Intensification/consolidation of healthcare/social and community infrastructure uses is encouraged.
Site designations and constraints	 Within a protected viewing corridor Adjacent to St Mary Magdalene Conservation Area Opposite a Grade II listed building at 14 Chillingworth Road Locally listed buildings nearby at 2, 4, 8 and 10 Chillingworth Road
Development considerations	No site specific considerations, relevant policies apply.
Estimated timescale	2021/22-2025/26

OIS24: Pentonville Prison, Caledonian Road (EL DY 120 ns OS data 🤇 (n

Address	Pentonville Prison, Caledonian Road, N7 8TT
Ownership	Ministry of Justice
Approximate size of	33,178sqm
site	
Current/previous use	Prison
How the site was	Site identified as a result of publicity surrounding the Ministry of
identified and	Justice's estate renewal/asset disposal programme
relevant planning	
history	
Allocation and	Subject to justifying the loss of social infrastructure, a heritage-led,
justification	predominantly residential scheme delivering a significant amount of
	genuinely affordable housing, and including appropriate provision of
	community uses, open space and an element of business use, may be
	acceptable.
Site designations	Grade II listed building
and constraints	Locally listed buildings within, and in close proximity to, the site.
Development	Active frontages should be provided, particularly along Caledonian
considerations	Road.
	The opportunity to integrate this site back into the urban context
	needs to be carefully considered, improving permeability and
	including provision of new east-west and north-south access
	through the site where possible.
	• Upgrades to the wastewater network may be required as a result
	development on this site (including as a result of cumulative
	impacts). Developers should engage with Thames Water at the
	earliest opportunity to determine whether wastewater capacity
	exists, including providing information on the phasing of any
F ational to define a state	proposed new housing.
Estimated timescale	2031/32-2035/36

OIS25: Charles Simmons House, 3 Margery Street		
1 1		
Address	Charles Simmons House, 3 Margery Street, WC1X 0HP	
Ownership	London Borough of Islington	
Approximate size of site	408sqm	
Current/previous use	Housing estate	
How the site was identified and relevant planning history	Planning permission P2015/3050/FUL	
Allocation and justification	Residential development with some community floorspace and retail uses.	
Site designations	Central Activities Zone (CAZ)	
and constraints	Adjacent to the New River Conservation Area	
	Locally listed building opposite the site (52 Lloyd Baker Street)	
	Within protected viewing corridors	
Development	A building set back from the pavement edge with a landscaped	
considerations	area in the front may be appropriate.	
Estimated timescale	2021/22-2025/26	

OIS26: Amwell Street Water Pumping Station			
	A Construction of the Cons		
Address	Amwell Street Water Pumping Station, EC1R		
Ownership	Thames Water Utilities Limited		
Approximate size of site	2,921sqm		
Current/previous use	Water infrastructure (operational)		
How the site was identified and relevant planning history	GLA SHLAA Call for Sites 2017		
Allocation and justification	Conservation of heritage assets and sensitive re-use of existing buildings for residential or office use.		
Site designations	Central Activities Zone (CAZ)		
and constraints	Grade II listed site		
	Grade II listed site		
	New River Conservation Area		
	 New River Conservation Area In close proximity to the New River Head Engine and Pump 		
	 New River Conservation Area In close proximity to the New River Head Engine and Pump House, which is a local landmark 		
	 New River Conservation Area In close proximity to the New River Head Engine and Pump House, which is a local landmark Adjacent to Grade II* listed buildings at New River Head 		
	 New River Conservation Area In close proximity to the New River Head Engine and Pump House, which is a local landmark Adjacent to Grade II* listed buildings at New River Head Archaeological Priority Area: New River and New River Head 		
	 New River Conservation Area In close proximity to the New River Head Engine and Pump House, which is a local landmark Adjacent to Grade II* listed buildings at New River Head Archaeological Priority Area: New River and New River Head Reservoirs (Tier 2) 		
	 New River Conservation Area In close proximity to the New River Head Engine and Pump House, which is a local landmark Adjacent to Grade II* listed buildings at New River Head Archaeological Priority Area: New River and New River Head Reservoirs (Tier 2) Within protected viewing corridors 		
	 New River Conservation Area In close proximity to the New River Head Engine and Pump House, which is a local landmark Adjacent to Grade II* listed buildings at New River Head Archaeological Priority Area: New River and New River Head Reservoirs (Tier 2) Within protected viewing corridors Site is located within a groundwater Source Protection Zone 		
Development	 New River Conservation Area In close proximity to the New River Head Engine and Pump House, which is a local landmark Adjacent to Grade II* listed buildings at New River Head Archaeological Priority Area: New River and New River Head Reservoirs (Tier 2) Within protected viewing corridors Site is located within a groundwater Source Protection Zone Upgrades to the wastewater network may be required as a result 		
	 New River Conservation Area In close proximity to the New River Head Engine and Pump House, which is a local landmark Adjacent to Grade II* listed buildings at New River Head Archaeological Priority Area: New River and New River Head Reservoirs (Tier 2) Within protected viewing corridors Site is located within a groundwater Source Protection Zone Upgrades to the wastewater network may be required as a result development on this site (including as a result of cumulative 		
Development	 New River Conservation Area In close proximity to the New River Head Engine and Pump House, which is a local landmark Adjacent to Grade II* listed buildings at New River Head Archaeological Priority Area: New River and New River Head Reservoirs (Tier 2) Within protected viewing corridors Site is located within a groundwater Source Protection Zone Upgrades to the wastewater network may be required as a result 		
Development	 New River Conservation Area In close proximity to the New River Head Engine and Pump House, which is a local landmark Adjacent to Grade II* listed buildings at New River Head Archaeological Priority Area: New River and New River Head Reservoirs (Tier 2) Within protected viewing corridors Site is located within a groundwater Source Protection Zone Upgrades to the wastewater network may be required as a result development on this site (including as a result of cumulative impacts). Developers should engage with Thames Water at the 		
Development	 New River Conservation Area In close proximity to the New River Head Engine and Pump House, which is a local landmark Adjacent to Grade II* listed buildings at New River Head Archaeological Priority Area: New River and New River Head Reservoirs (Tier 2) Within protected viewing corridors Site is located within a groundwater Source Protection Zone Upgrades to the wastewater network may be required as a result development on this site (including as a result of cumulative impacts). Developers should engage with Thames Water at the earliest opportunity to determine whether wastewater capacity 		

10 Monitoring

- 10.1 Monitoring of Local Plan policies is essential to determine the extent to which those policies are delivering the Local Plan vision and objectives.
- 10.2 The Authorities Monitoring Report (AMR) is the principal mechanism for monitoring the Local Plan. The AMR will report at least annually on a broad range of quantitative and qualitative indicators to enable a full assessment of how successfully the Local Plan is being implemented.
- 10.3 The AMR indicators are not fixed and may change over different iterations of the AMR. However, each AMR will include baseline quantitative indicators to identify completions across various use classes. This completion data will be assessed spatially with reference to relevant Local Plan policies and designations; this could include development located within or in proximity to a specific designation.
- 10.4 The AMR will include specific monitoring of site allocations, utilising all relevant quantitative and qualitative information. This could include information on the status of a particular site allocation, for example, whether a planning permission has been granted, implemented, completed or has lapsed; and (where relevant) the reasons why specific sites have not come forward in line with the estimated timescales within the allocation. It could also include data on how the quantum of development which is coming forward through applications compares to the site capacity assumptions identified in the Local Plan.
- 10.5 Further qualitative indicators will be set out where necessary; this may include indicators to monitor trends at a local, regional and/or national level which have the potential to impact on the delivery of the Local Plan.
- 10.6 The AMR will set out the up-to-date housing trajectory which identifies past housing completion figures and sets out Islington's five-year housing supply. The AMR will also set out an up-to-date pipeline for business floorspace, particularly offices.
- 10.7 The Council are required to review the Local Plan every five years from the date of adoption, to determine whether the Local Plan needs to be updated, e.g. in light of changing circumstances. The AMR will be a key consideration as part of any Local Plan review. Data and trends identified in the AMR may (individually or combined with other considerations) trigger a need for a partial or full update to the Local Plan.
- 10.8 In line with the Town and Country Planning (Local Planning) (England) Regulations 2012 (as amended), the AMR will also provide information on neighbourhood planning, what acts of co-operation and engagement have been carried out under the Duty to Co-operate, and CIL receipts and expenditure.

11 Appendices

Appendix 1: Policies superseded by Local Plan – Site Allocations DPD

- 1. Regulation 8(5) of the Town and Country Planning (Local Planning) (England) Regulations 2012 states that where a local plan contains a policy that is intended to supersede another policy in the adopted development plan, it must state that fact and identify the superseded policy.
- 2. The Site Allocations DPD wholly supersedes the Site Allocations DPD (adopted June 2013). Table A1.1 identifies the full list of policies in these documents which will be superseded.

Policy document	Policy/allocation name
Site Allocations (June 2013)	Policy SA1: Proposals within allocated sites
Site Allocations (June 2013)	ARCH1: Archway Tower and Island site
	(the Core Site)
Site Allocations (June 2013)	ARCH2: Whittington Hospital ancillary
	buildings, N19
Site Allocations (June 2013)	ARCH3: The Archway Campus, Highgate
	Hill, N19
Site Allocations (June 2013)	ARCH4: Archway Heights, 16 Archway
	Road, N19 3TF
Site Allocations (June 2013)	FP1: Finsbury Park Core Site
Site Allocations (June 2013)	FP2: 129-131 & 133 Fonthill Road and 13
	Goodwin Street, N4
Site Allocations (June 2013)	FP3: 185-187 Isledon Road, N7 7JR
Site Allocations (June 2013)	FP4: 97-103 Fonthill Road, N4 3JH
Site Allocations (June 2013)	FP5: Highbury Vale Police Station, 211
	Blackstock Road, N5
Site Allocations (June 2013)	FP6: Cyma Service Station, 201A Seven
	Sisters Road, N4 3NG
Site Allocations (June 2013)	FP7: 107-129 Seven Sisters Road, N7 7QG
Site Allocations (June 2013)	FP8: Holloway Fire Station, 262 Hornsey
	Road, N7 7QT
Site Allocations (June 2013)	FP9: Holloway Police Station, 284 Hornsey
	Road, N7 7QY
Site Allocations (June 2013)	NH1: Morrison's supermarket and adjacent
	car park, 10 Hertslet Road, and 8-32 Seven
	Sisters Road, N7 6AG
Site Allocations (June 2013)	NH2: 368-376 Holloway Road (Argos and
	adjoining shops), N7 6PN
Site Allocations (June 2013)	NH3: 254-268 Holloway Road, N7 6NE
Site Allocations (June 2013)	NH4: 443-453 Holloway Road, N7 6LJ

Table A1.1 – Policies superseded by Local Plan – Site Allocations DPD

Site Allocations (June 2013) Site Allocations (June 2013) Site Allocations (June 2013)	NH5: Territorial Army Centre, 65-69 Parkhurst Road, N7 NH6: 2, 4 & 4A, Tufnell Park Road and rear of Odeon Cinema, N7
, , , , , , , , , , , , , , , , , , ,	NH6: 2, 4 & 4A, Tufnell Park Road and rear
Site Allocations (June 2013)	
	NH7: Islington Scout Hut Centre, 319
Cite Allegetiene (hune 2012)	Holloway Road, N7 9SU
Site Allocations (June 2013)	NH8: Pollard Close Allotments, N7
Site Allocations (June 2013)	NH9: 392A and 394 Camden Road, N7
Site Allocations (June 2013)	NH10: Ada Lewis House, 1 Dalmeny Avenue, N7 0LD
Site Allocations (June 2013)	NH11: Heywood House Hotel, 261 Camden Road, N7 0HS
Site Allocations (June 2013)	HC1: 85 Canonbury Road, N1 2DG
Site Allocations (June 2013)	HC2: 12-30 Highbury Corner, 2-50 Holloway Road (including 3, 3A and 4 Highbury Crescent).
Site Allocations (June 2013)	HC3: London Metropolitan University (LMU) Campus Area, Holloway Road
Site Allocations (June 2013)	HC4: 11-13 Benwell Road, N7 7BL
Site Allocations (June 2013)	HC5: Queensland Road redevelopment, Queensland Road, N7
Site Allocations (June 2013)	HC6: Highbury and Islington Station and Corsica Street
Site Allocations (June 2013)	AUS1: Almeida Street sorting office, and Former North London Mail Centre, N1 1AA
Site Allocations (June 2013)	AUS2: Royal Bank of Scotland, 40-42 Islington High Street, N1 8EQ
Site Allocations (June 2013)	AUS3: 65-70 White Lion Street, N1 9PP
Site Allocations (June 2013)	AUS4: Islington High St/Chapel Market/White Lion Street, N1
Site Allocations (June 2013)	AUS5: Sainsbury's, 31-41 Liverpool Road, N1 0RW
Site Allocations (June 2013)	AUS6: 1-7 Torrens Street, EC1V 1NQ
Site Allocations (June 2013)	AUS7: 161-169 Essex Road, N1 2SN
Site Allocations (June 2013)	KC1: Pentonville Road, Rodney Street and Cynthia Street, N1 9TT
Site Allocations (June 2013)	KC2: King's Cross Triangle, bounded by York Way, East Coast Main Line & Channel Tunnel Rail Link, N1
Site Allocations (June 2013)	KC3: 62-68 York Way, N1 9AG
Site Allocations (June 2013)	KC4: 176-178 York Way, N1
Site Allocations (June 2013)	KC5: Gifford Street Embankment, 351 Caledonian Road, N1 1DW
Site Allocations (June 2013)	OIS1: Aberdeen House/Lodge, Highbury Grove, N5 2EA
Site Allocations (June 2013)	OIS2: Land adjacent to community centre, Hilldrop Road, N7 0JD
Site Allocations (June 2013)	OIS3: Leroy House, 436 Essex Road, N1 3QP
Site Allocations (June 2013)	OIS4: 174-178 Courtauld Road, N19
Site Allocations (June 2013)	OIS5: The Ivories, Northampton Street, N1 2HY

Site Allocations (June 2013)	OIS6: Belgravia Workshops, 157- 163 Marlborough Road, N19 4NF
Site Allocations (June 2013)	OIS7: 1 Kingsland passage and the BT Telephone Exchange
Site Allocations (June 2013)	OIS8: Tufnell Park Neighbourhood Office, 243 Junction Road, N19 5QG
Site Allocations (June 2013)	OIS9: Bush Industrial Estate, N19 5UN
Site Allocations (June 2013)	OIS10: Ashmount School, Ashmount Road, N19 3BH
Site Allocations (June 2013)	OIS11: 100 Hornsey Road London N7 7NG

Appendix 2: Glossary and abbreviations

Glossary

Term	Definition
Active frontages	A building accommodating uses on the ground floor which generate passing trade and provide a shop-type window display providing visual interest for pedestrians.
Affordable workspace	Business floorspace/workspace which is leased to the Council at a peppercorn rate for a specified period and managed by a Council approved operator. Affordable workspace should be let to end occupiers at rents significantly below the prevailing market rent for the specific sector and/or location. Actual rental values will be considered on a case-by-case basis through the Council's Affordable Workspace Commissioning Process.
Agent-of-change	The principle that the person or organisation responsible for change – e.g. a planning applicant who proposes new residential units near an existing cultural use – is responsible for managing the impact of that change. This includes impacts from noise, vibration and lighting.
Amenity	Amenity is a qualitative measure that relates to the character, sense of wellbeing and enjoyment of an area. It can be influenced by a number of factors, both individually and cumulatively.
Ancillary use	An ancillary use supports or is closely associated with the primary use/function of a building/unit/land. A use would only be considered ancillary if its scale and/or function does not detract from the primary purpose of the building/unit/land.
Archaeological priority areas	Areas suspected to contain archaeological remains and for which a survey is required.
Area Action Plan	A Development Plan Document that provides a planning framework for an area of significant change and/or conservation.

Brownfield land/previously developed land	As defined in the NPPF, land which is or was occupied by a permanent structure, including the curtilage of the developed land (although it should not be assumed that the whole of the curtilage should be developed) and any associated fixed surface infrastructure. This excludes: land that is or was last occupied by agricultural or forestry buildings; land that has been developed for minerals extraction or waste disposal by landfill, where provision for restoration has been made through development management procedures; land in built-up areas such as residential gardens, parks, recreation grounds and allotments; and land that was previously developed but where the remains of the permanent structure or fixed surface structure have blended into the landscape.
Business floorspace/buildings/development/uses	Activities or uses that fall within the B-use class. Sui generis uses which are akin to business floorspace, such as depots or builders merchants, can be classed as business floorspace for the purposes of the Local Plan.
Business-led development	Development where the majority of floorspace is for business uses.
CAZ Fringe spatial strategy areas	Angel and Upper Street spatial strategy area and King's Cross and Pentonville Road spatial strategy area, which are both contiguous with the CAZ.
Central Activities Zone	The Central Activities Zone is the area of central London where planning policy promotes the development of offices and a broad range of other uses such as retail and cultural uses and activities.
Change of Use	A type of development that requires planning permission if it is judged to be 'material'. However, this excludes any change between uses which are within the same Use Class as defined in the Use Classes Order. It also excludes changes of use that are Permitted Development as defined in the General Permitted Development Order.
Character	Individual distinctiveness created from a combination of natural and built elements with historic, socio-economic and other factors.
Commercial floorspace/buildings/development/uses	Activities or uses which involve business activities and/or the sale of good or services. For the purposes of the Local Plan, this is broad term which encompasses business and retail uses.

Commercial storey	Floor to floor height of commercial buildings, typically in the range of 4m to
	4.5m.
Commercial-led development	Development where the majority of
	floorspace/uses is commercial.
Conservation areas	An area of special architectural or historic
	interest whose character or appearance is
	protected. Conservation area guidelines
	have been produced to guide
	development decisions in each area.
Creative industries	Activities which have their origin in
	individual creativity, skill and talent, and
	which have their potential for wealth and
	job creation through the generation and
	exploitation of intellectual property.
Cultural Quarter	Areas where cultural provision should be
	expanded, and/or where there is already a
	broader level of cultural activity which
	should be retained and enhanced.
Cultural uses	Cultural uses are unique assets which add
Cultural uses	significant value to the social fabric and
	•
	economy of Islington. Such uses often
	have distinct social and economic
	benefits, although cannot be specifically
	defined (in terms of planning use classes).
	Cultural facilities evident in Islington
	includes music and other entertainment
	venues, cinemas, artist studios and
	galleries, theatres, pubs, museums and
	the Emirates Stadium, working men's
	clubs, arts and crafts spaces, bingo halls,
	community centres, in addition to a
	number of heritage assets.
Density	The amount of development proportionate
	to a building or site. High density
	development refers to a high proportion of
	development on site or within a building,
	which does not necessarily mean tall or
	taller buildings.
Design and access statement	A document submitted as part of a
	planning application which explains how a
	proposed development is a suitable
	response to the site and its setting, and
	demonstrates that it can be adequately
	accessed by prospective users. Specific
	requirements for design and access
	statements are set out in legislation.
Development	The carrying out of building, engineering,
	mining or other operations in, on, over or
	under the land; or the making of any
	material change in the use of any
	buildings or other land, as defined in the
	Town and Country Planning Act 1990 as
	amended. Unless it is defined under the

	Act as 'permitted development', planning permission is required for the carrying out of any development of land.
Development Management	Development Management is a positive and proactive approach to shaping, considering, determining and delivering development proposals. It is led by the local planning authority, working closely with those proposing developments and other stakeholders. It is undertaken in the spirit of partnership and inclusiveness, and supports the delivery of key priorities and outcomes.
Development Plan	The Development Plan sets out the local planning authority's policies and proposals for the development and use of land. The Development Plan for Islington consists of the London Plan and Development Plan Documents. Planning applications are determined in accordance with the plan unless material considerations indicate otherwise
Development Plan Documents	Statutory planning documents, produced by a planning authority, that form part of the Development Plan. This includes the Local Plan and the London Plan.
Employment floorspace/development/uses	Activities or uses that generate employment.
Employment-led development	Development where the majority of floorspace is for employment uses.
Entertainment uses	Entertainment uses generally fall within the A3, A4 and A5 uses; live music and dance venues (D2 use); and nightclubs, casinos and amusement arcades (Sui Generis uses), as defined under the Town and Country Planning (Use Classes) Order 1987 and its subsequent amendments. Depending on their impact, other uses may also be considered to fall within this definition, such as private members' clubs, restaurants and casinos in hotels, and premises that contain a mix of retail and entertainment (Sui Generis uses).
Essential services	Certain types of shops, commonly small and independent shops, that perform an essential service and should be easily accessible to all residents. These essential services include butchers, bakers, greengrocers, grocers, fishmongers, chemists, post offices, newsagents, dry cleaners and laundrettes.

Function	In relation to a specific area, function is defined as that areas predominant role, although some areas can have supporting functions. For example, Islington's town centres all have an overtly A1 retail function but some also have a distinct cultural or night-time economy element. The introduction of certain uses can undermine the function of an area and cause harmful impacts either individually or cumulatively.
Genuinely affordable housing	Genuinely affordable housing is primarily considered to be social rented accommodation. Intermediate housing, in particular London Living Rent, which is demonstrably affordable to those on low to moderate incomes such as key workers in the borough, could fall within the definition of 'genuinely affordable'. Shared ownership housing is, in the majority of circumstances, not affordable to those on low to moderate incomes and therefore in most cases would not constitute 'genuinely affordable housing'; however, it may be classed as an acceptable 'genuinely affordable' intermediate tenure on a case-by-case basis, depending on the size of units and location within the borough, and where the total monthly costs including the rental element are demonstrably affordable. In such circumstances, the rental element must be secured at an affordable level through
Grade A offices	legal agreement.New or significantly refurbished office with high specification, which attracts higher rental values. Grade A office space tends to be located in central commercial locations.
Green infrastructure	The network of green spaces, street trees, green roofs, and other assets such as natural drainage features, which together provide multiple benefits for people and wildlife.
Gross External Area	A method of measuring the area of a building which includes walls, plant rooms and outbuildings, but excludes external space such as balconies and terraces. The calculation of Gross External Area, including what parts of a building are included within the calculation, should adhere to guidance produced by the Royal Institute of Chartered Surveyors (RICS).

Gross Internal Area	A method of measuring the area of a building which refers to the entire area inside the external walls of a building and includes corridors, lifts, plant rooms, service accommodation (e.g. toilets).The calculation of Gross Internal Area, including what parts of a building are included within the calculation, should adhere to guidance produced by the Royal Institute of Chartered Surveyors (RICS).
Health and wellbeing	Ensuring health and wellbeing means creating a healthy environment whilst not contributing to negative health outcomes and further widening health inequalities.
Heritage	Inherited resources, artefacts or intangible attributes that are valued by individuals or communities for their cultural or natural characteristics.
Heritage Assets	A building, monument, site, place, area or landscape positively identified as having a degree of significance meriting consideration in planning decisions. Heritage assets are the valued components of the historic environment. They include designated heritage assets (e.g. listed buildings) and non-designated assets identified by the local planning authority during the process of decision- making or through the plan-making process (e.g. locally listed buildings). A heritage asset holds meaning for society over and above its functional utility. It is this heritage significance that justifies a degree of protection in planning decisions.
Heritage-led development	Development which, as a starting point, is based on the principle of conserving heritage assets (i.e. historic buildings, structures or places), but also increases their economic viability, and improves the cultural offer to both local residents and visitors.
Historic green spaces	Spaces listed on Historic England's Register of Parks and Gardens; squares protected by the London Squares Preservation Act 1931; and areas listed on the London Garden's Trust Inventory of Historic Green Spaces.

Hybrid space	The main feature of hybrid space is that it
Hybrid space	straddles different B-use classes. It is
	often created in older industrial building
	stock which has been repurposed for
	more modern industrial uses, but can also
	be provided in newly developed space.
	Hybrid space is space suitable for
	industrial activities/occupiers that 'serve
	the services', meaning that they provide
	services which support the expanding
	central London business market, and the
	wider London economy. Hybrid space
	must have a predominantly industrial
	function, which could combine features of
	light industrial, studio and production
	space, as well as storage and logistics;
	however, it can include
	supporting/complementary elements of
	office provided they are ancillary. As such,
	hybrid space is likely to be considered a
	Sui Generis use. Fundamentally, hybrid
	space must be conducive to occupation by
	a range of industrial and light industrial
	users due to its flexible design.
Inclusive design	An approach to the design and
	management of the built environment and
	open spaces that takes personal and
	cultural differences into account to ensure
	parity of experience; it goes beyond a
	basic requirement for physical
	accessibility (as required by Building
	Regulations) to focus on the quality of
	individual experience.
Independent retailer/service	Generally defined as a single retail/service
	outlet, or a chain of two or three stores,
	managed by either a sole trader or a
	family firm.
Industrial	Activities or uses that fall within light
floorspace/buildings/development/uses/land	industrial (B1c), general industry (B2) and
	storage and distribution (B8) uses, and
	some sui generis akin to industrial uses
	such as depots and builder's merchants.
Infrastructure	Infrastructure includes the roads, transport
	(including walking and cycling routes),
	public utilities, buildings or facilities and
	the services provided by them which are
	used both by residents and those who
	come to work, study in, or visit the
	borough. Infrastructure can be split into
	two areas, strategic and social.
	Development of infrastructure can often
	be a statutory duty undertaken by
	government departments and other
	statutory bodies and similar organisations.
	statutory boulds and similar organisations.

Landmark	A building or site which is a prominent
Lanumark	identifying feature in a landscape, usually
	with historical or architectural significance.
	This includes designated local landmarks.
Legibility	The degree to which a place and its layout
Legionity	can be easily read, understood and
	navigated, by all people including those
	with sensory and or cognitive
	impairments.
Listed building	A building of special architectural or
Listed building	historic interest, as listed under the
	Planning (Listed Buildings and
	Conservation Areas) Act 1990. Listed
	Buildings are graded under the English
	Heritage classification to show their
	relative importance, with Grade I buildings
	being of exceptional interest, Grade II*
	being particularly important buildings of
	more than special interest, and Grade II
	buildings being of special interest. The
	setting of a listed building can also be an
	important consideration, dependent on the
	contribution it makes to the significance of
	the listed building or its appreciation. A
	development may affect the setting of a
	listed building where it has a visual,
	historic or associational relationship with
	the listed building.
Local Plan	A Development Plan Document or
	collection of Development Plan
	Documents which is used to guide future
	development of a local area. A Local Plan
	can consist of either strategic or non-
	strategic policies, or a combination
	of the two.
Local Shopping Area	Retail areas that provide local services,
	particularly essential convenience retailing
	which caters for daily shopping needs.
	Some Local Shopping Areas also have a
	more diverse mix of commercial uses,
	particularly leisure uses, which can help to
	sustain the vibrancy of these areas. Local
	Shopping Areas complement the more
	significant retail offer in designated Town
	Centres.
Locally listed building	A building, structure or feature of local
	importance due to its architectural,
	historical or environmental significance.
	Buildings are added to the local list in
	recognition of their value as historic assets
	which contribute to the quality of the local
	environment by enhancing the street
	scene and sustaining a sense of
	distinctiveness. Groups of buildings that

	contribute significantly to the appearance of a street are also eligible for inclusion on the local list.	
Locally Significant Industrial Sites	Designated areas where light industrial (B1c), general industry (B2) and storage and distribution (B8) are the priority land uses.	
London Plan	The spatial development strategy for the whole of Greater London produced by the Mayor of London. The London Plan forms part of Islington's Development Plan.	
Main Town Centre uses	As set out in the NPPF, main town centre uses include retail development (including warehouse clubs and factory outlet centres); leisure, entertainment and more intensive sport and recreation uses (including cinemas, restaurants, drive- through restaurants, bars and pubs, nightclubs, casinos, health and fitness centres, indoor bowling centres and bingo halls); offices; and arts, culture and tourism development (including theatres, museums, galleries and concert halls, hotels and conference facilities).	
Major development	For housing, development where 10 or more homes will be provided, or the site has an area of 0.5 hectares or more. For non-residential development, it means additional floorspace of 1,000sqm or more, or a site of 1 hectare or more, or as otherwise provided in the Town and Country Planning (Development Management Procedure) (England) Order 2015.	
Metropolitan Open Land	Extensive areas of land bounded by urban development that fulfils a similar function to Green Belt and is protected from inappropriate development.	
Micro enterprises	A micro enterprise is a business or organisation with no more than 10 employees (as defined by European Commission Recommendation 2003/361/EC). Micro floorspace/workspace/units would therefore be space which can accommodate micro enterprises and enable their effective operation.	
Minor development	Development which is not a major development as defined in the Town and Country Planning (Development Management Procedure) (England) Order 2015, i.e. for housing, development where between 1 to 9 will be provided, or the site has an area of less than 0.5 hectares. For	

	non-residential development, it means
	additional floorspace of less than
	1,000sqm or a site of less than 1 hectare,
	or any other development which does not
	meet the definition of major development
	set out in the legislation.
Mixed-use development	Development involving a mix of
	complementary uses.
National Planning Policy Framework	A document which sets out the
	government's position on planning in
	England.
Net Internal Area	A method of measuring the area of a
	building which includes entrance halls,
	kitchens and cleaners' cupboards, but
	excludes corridors, internal walls,
	stairwells, lifts, WCs and other communal
	areas. It is also referred to as 'net lettable'
	or 'usable' area for offices and retail units.
	The calculation of Net Internal Area,
	including what parts of a building are
	included within the calculation, should
	adhere to guidance produced by the Royal
	Institute of Chartered Surveyors (RICS).
Night-time economy	All economic activity taking place between
	the hours of 6pm and 6am. Activities
	associated with the night- time economy
	are varied and include eating, drinking,
	entertainment, shopping but also include
	cleaning, hospitality, logistics and
	distribution, transport and medical
	services which employ a large number of
	night- time workers.
Non-strategic policies	Detailed policies for specific areas,
	neighbourhoods or types of development
Office-led development	Development where the majority of
·	floorspace/uses is office within use class
	B1(a)
Open space	All space of public value (public or
	private), including public landscaped
	areas, parks and playing fields. Areas of
	water such as rivers, lakes and reservoirs
	are also classed as open space. Open
	spaces are predominantly undeveloped
	but can include buildings or structures that
	are ancillary to the open space use.
Permeability	The degree to which people can easily
	move through a place.
Planning brief	A document prepared by the local
5	authority in advance of a planning
	application being made, which explains
	which planning policies will be relevant to
	a particular site.

Planning Obligations	Dianning obligations are contributions
Planning Obligations Planning Practice Guidance	Planning obligations are contributions from developers, either in the form of physical works and/or financial payments to fulfil a range of functions, including to mitigate the impact of a development and to make development acceptable in planning terms. Planning obligations may be agreed through a unilateral agreement or legal agreement, under Section 106 of the Town and Country Planning Act 1990. Web based guidance which provides
Policies Map	further detail on national planning policy. The Policies Map illustrates various policy
Primary Shopping Area	designations identified in the Local Plan. Spatial designations that contain the greatest concentration of A1 shops within a Town Centre; are the most accessible part of the Town Centre; and are key to protecting the character and function of Town Centres, ensuring their continued
Private open space	vibrancy, vitality and viability. Land within the curtilage of an existing property, including private gardens and amenity space. Private Open Space does not include privately-owned space that is wholly or partly publicly-accessible - this is included within the definition of open space.
Protected views	Protected views include strategic and local views, and views of local landmarks within and across Islington. These views provide a view of St. Paul's and/or a unique panoramic view of Islington and other parts of London, or, in the case of local landmarks, provide a view of the landmark as part of the broader townscape (particularly street level views).
Public open space	Public open space is open space which is wholly or partly publicly-accessible but can include privately-owned spaces to which the public have some level/degree of access, including un-adopted civic spaces and roads.
Public realm	The space between, around and within buildings that is publicly accessible, including streets, squares, forecourts, parks and open spaces.
Regeneration	The economic, social and environmental renewal and improvement of a site or area.
Residential storey	Floor to floor height of residential buildings, typically 3m.
Retail floorspace/buildings/development/uses	Activities or uses that fall within the A1 use class.

Section 106 Agreements	Planning obligations are legally binding agreements typically negotiated between local authorities and developers in the context of planning applications. They are a mechanism by which measures are secured to make acceptable development which would otherwise be unacceptable in planning terms.
Site allocation	As specified in the Town and Country Planning (Local Planning) (England) Regulations 2012, a site allocation policy is 'a policy which allocates a site for a particular use or development'. Site specific policies are set out for land and buildings on sites which are likely to be subject to development proposals during the lifetime of the plan, to help secure specific land uses, meet identified development needs and/or ensure the infrastructure required to support growth is in place.
Site of Importance for Nature Conservation	Sites of Importance for Nature Conservation (SINCs) are areas designated for their importance for wildlife, biodiversity and access to nature. SINCs are graded in terms of importance, with Metropolitan grade being the highest grade, then Borough Grade 1, Borough Grade 2 and Sites of Local Importance. Sites of Metropolitan Importance are those which contain the best examples of London's habitats and rare species that are of significance to London. Sites of Borough Importance are those identified to have an importance to Islington, and any damage would mean a significant loss to the borough. A site of Local Importance is identified because of its value to the nearby community, especially in areas that are deficient in wildlife sites.
Small and Medium Enterprises	Small and Medium Enterprises (SMEs) (as defined by European Commission Recommendation 2003/361/EC) are businesses/organisations with between 10 and 49 employees (small enterprise) or 51 and 250 employees (medium enterprise). SME floorspace/workspace/units would therefore be space which can accommodate SMEs and enable the effective operation of a small or medium enterprise.
Small shops/retail unit	A shop unit of around 80sqm gross internal area or less, which is particularly

	suitable for small and independent retailers.	
Social and community infrastructure	Infrastructure that is available to, and serves the needs of, local communities and others, which is often funded in some way by a grant or investment from a government department, public body and/or the voluntary sector. Social and community facilities comprises a wide variety of facilities/buildings including those which accommodate social services such as day-care centres, luncheon clubs, and drop-in centres; education and training facilities including early years providers, nurseries, schools, colleges and universities; children and young peoples' play facilities; health facilities; youth centres; libraries; community meeting facilities; community halls; places of worship; sport, leisure and recreation facilities; and policing facilities. Social and community infrastructure generally falls within Use Classes C2, D1 or D2, and possibly some Sui Generis uses. This list is not intended to be exhaustive and other facilities can be included as social and community infrastructure.	
Source Protection Zones	Areas of influence around groundwater sources used for public drinking which provide additional protection to safeguard drinking water quality, through constraining the proximity of an activity that may impact upon a drinking water abstraction.	
Spatial policies	These focus on a specific part of the borough.	
Spatial strategy	The development strategy for a specific area.	
Strategic infrastructure	Strategic infrastructure covers the areas of transport and the public realm, waste, utilities, and climate change adaptation and mitigation measures.	
Strategic policies	Policies which set out an overall strategy for the pattern, scale and quality of development in the borough.	
Supplementary planning documents	Supplementary planning documents provide further guidance on Local Plan policies. They do not form part of the Development Plan and are not subject to independent examination.	
Sustainable development	Development that meets the needs of the present without compromising the ability of future generations to meet their own needs.	

	Buildings of more than 30 metres, or those
Tall buildings	that are more than twice the contextual
	reference height of surrounding context
	(whichever is the lesser).
Town Centres	A defined area of predominantly retail,
Town Centres	• •
	leisure, business and other main town
	centre uses. Town centres in Islington
	have a primary shopping area where the
	core retail uses are focused. Islington has
	both Major and District Town Centres. The
	hierarchy of Town Centres is designated in the London Plan and their boundaries
Use Classes	shown on Islington's Policies Map.
Use classes	The Town and Country Planning (Use
	Classes) Order 1987 (as amended) puts
	uses of land and buildings into various
	categories known as 'Use Classes'. It is
	generally the case that planning permission is required to change from one
	use class to another, although certain permitted development rights exist which
	allow some uses to change without
	planning permission.
Viability	Viability – in a retail sense - is a measure
Viability	of the ability and capacity to grow and
	develop the role of a retail area and
	bolster economic activity. This factors in
	whether the area has scope to respond to
	changing dynamics in the retail sector.
	Factors that influence viability include the
	introduction of uses which detract from the
	existing mix of uses and affect any
	agglomeration benefits; uses which
	reduce footfall to particular parts of
	centres; and uses which affect perception
	of safety and occurrence of crime. Viability
	is intrinsically linked with vitality.
Visitor accommodation	Visitor accommodation refers to any
	building or place that provides temporary
	or short term accommodation on a
	commercial basis. This includes hotels,
	hostels, bed and breakfasts, guesthouses,
	some apart-hotels, youth/backpackers
	hostels and any other visitor
	accommodation model that meets this
	definition; this includes proposals for the
	short-term letting of residential units for 90
	days or more per annum. Visitor
	accommodation generally falls within the
	C1 use class, but can in some instances
	be classed as a sui generis use.
Vitality	Vitality - in a retail sense - is the ability of
	a retail area to maintain economic activity
	in the face of potential impacts. Vitality is

	inherently linked with viability and is largely affected by the same factors as viability.
--	--

Abbreviations

Abbreviation	Meaning
AAP	Area Action Plan
AMR	Annual Monitoring Report
APA	Archaeological Priority Area
CAZ	Central Activities Zone
DPD	Development Plan Document
GIA	Gross Internal Area
GLA	Greater London Authority
IIA	Integrated Impact Assessment
LSA	Local Shopping Area
LSIS	Locally Significant Industrial Site
NPPF	National Planning Policy Framework
SINC	Site of Importance for Nature Conservation
SME	Small and medium sized enterprises
SPD	Supplementary Planning Document
SPZ	Source Protection Zone

Appendix 3: Change in Site Allocation references from previous drafts

- The Site Allocations Direction of Travel consultation document (February 2018) used different references for site allocations (denoted by DOT). Table A3.1 identifies the change in reference numbers from the Direction of Travel draft to the current Regulation 19 draft, for ease of reference. It also highlights where reference numbers have changed between Regulation 18 and Regulation 19 drafts.
- 2. This appendix is intended to assist those responding to the plan, particularly where they have responded on multiple iterations. It is only relevant for the plan preparation period and will be removed prior to adoption.

Site name	Direction of Travel draft (Feb 2018) site reference	Regulation 18 draft (Nov 2018) site reference	Regulation 19 draft (Nov 2018) site reference (where changed from Regulation 18 draft)
Vorley Road/Archway Bus Station, N19	DOT1	ARCH1	No change
4-10 Junction Road (buildings adjacent to Archway Underground Station), N19 5RQ	DOT2	ARCH2	No change
Archway Central Methodist Hall, Archway Close, N19 3TD	DOT3	ARCH3	No change
Whittington Hospital Ancillary Buildings, N19	DOT4	ARCH4	No change
Archway Campus, Highgate Hill, N19	DOT5	ARCH5	No change
Job Centre, 1 Elthorne Road, N19 4AL	DOT6	ARCH6	No change
207A Junction Road, N19 5QA	DOT7	ARCH7	No change
Brookstone House, 4-6 Elthorne Road, N19 4AJ	DOT8	ARCH8	No change
724 Holloway Road, N19 3JD	DOT9	ARCH9	No change
Elthorne Estate, Archway, N19 4AG	DOT10	ARCH10	No change
City North Islington Trading Estate,	DOT11	FP1	No change

Table A3.1: Change in Site Allocation references from previous drafts

Fonthill Road and 8-			
10 Goodwin Street, N4			
Morris Place/Wells	DOT12	FP2	No change
Terrace (including			J
Clifton House), N4			
2AL			
Finsbury Park	DOT13	FP3	No change
Station and Island,			
Seven Sisters Road,			
N4 2DH			
129-131 & 133	DOT14	FP4	No change
Fonthill Road & 13			
Goodwin Street, N4			
Highbury Vale	DOT15	FP5	N/A – site removed
Police Station, 211			as development on
Blackstock Road,			site is near
N5 2LL			completion
Cyma Service	DOT16	FP6	No change
Station, 201A Seven			
Sisters Road, N4			
3NG	DOT/7		
Holloway Police	DOT17	FP7	No change
Station, 284			
Hornsey Road, N7			
7QY 113-119 Fonthill	DOT18	FP8	No oborgo
Road, N4 3HH		LLLLLLLLLLLLLLLLLLLLLLLLLLLLLLLLLLLLLL	No change
221-233 Seven	DOT19	FP9	No change
Sisters Road, N4	DOTIS		No change
2DA			
Former George	DOT20	FP10	No change
Robey Public	20120		i to onalige
House, 240 Seven			
Sisters Road, N4			
2HX			
139-149 Fonthill	DOT21	FP11	No change
Road, N4 3HF			
179-199 Hornsey	DOT22	FP12	No change
Road, N7 9RA			
Tesco, 103-115	DOT23	FP13	No change
Stroud Green Road,			
N4 3PX			
Andover Estate	DOT24	FP14	No change
bounded by Durham			
Road, Moray Road,			
Andover Road,			
Hornsey Road,			
Newington Barrow			
Way and Seven Sisters Road,			
London N7			
	1		

1		
DOT25	FP15	No change
	ED16	FP5
00120		115
	NH1	No change
00121		No change
DOT28	NH2	No change
		C
DOT29	NH3	No change
DOT30	NH4	No change
5.070/		
DOT31	NH5	No change
DOTO	NUIC	
D0132		N/A – site removed
		as development on site is near
		completion
DOT33	NH7	No change
20100		No onango
DOT34	NH8	No change
		Ŭ
DOT35	NH9	No change
		_
DOT36	ARCH12	No change
DOT37	NH10	N/A – site removed
		as development on
		site is near
		completion No change
00130		NU Change
DOT39	HC1	No change
DOT40	HC2	No change
-		
DOT41	NH13	No change
		-
	DOT29 DOT30 DOT31 DOT31 DOT32 DOT32 DOT33 DOT34 DOT35 DOT36 DOT36 DOT37 DOT38 DOT38 DOT39 DOT40	DOT26 FP16 DOT27 NH1 DOT28 NH2 DOT29 NH3 DOT30 NH4 DOT31 NH5 DOT32 NH6 DOT33 NH7 DOT34 NH8 DOT35 NH9 DOT36 ARCH12 DOT37 NH10 DOT38 NH11 DOT39 HC1 DOT39 HC2

	DOT 10		No shanna
236-250 Holloway	DOT42	NH14	No change
Road, N7 6PP and			
29 Hornsey Road,			
N7 7DD	DOT 10		
295 Holloway Road,	DOT43	N/A – site removed	N/A
N7 8HS		as development on	
		site is near	
		completion	
45 Hornsey Road	DOT44	NH15	NH10
(including land and			
railway arches 1-21			
to rear), N7 7DD			
and 252 Holloway			
Road, N7 6NE			
11-13 Benwell	DOT45	NH16	NH6
Road, N7 7BL			
Highbury and	DOT46	HC3	No change
Islington Station,			. të enange
Holloway Road, N5			
1RA			
Dixon Clark Court,	DOT47	HC4	No change
Canonbury Road,	born	1101	i to onango
N1 2UR			
65-70 White Lion	DOT48	AUS1	N/A – site removed
Street, N1 9PP	DO148	2031	
Slieel, NT 9FF			as development on site is near
Dride Oscart 00.00		41100	completion
Pride Court, 80-82	DOT49	AUS2	No change
White Lion Street,			
N1 9PF	DOTEO		No. change
Electricity	DOT50	AUS3	No change
substation, 84-89			
White Lion Street,			
N1 9PF	D077		
Land at 90-92 White	DOT51	AUS4	No change
Lion Street, N1 9PF			
94 White Lion Street	DOT52	AUS5	No change
(BSG House), N1			
9PF			
Sainsbury's, 31-41	DOT53	AUS6	No change
Liverpool Road, N1			
0RW			
1-7 Torrens Street,	DOT54	AUS7	No change
EC1V 1NQ			
161-169 Essex	DOT55	AUS8	No change
Road, N1 2SN			-
10-14 White Lion	DOT56	AUS9	No change
Street, N1 9PD			-
1-9 White Lion	DOT57	AUS10	No change
Street, N1 9PD			Ŭ Ŭ
Proposed Collins	DOT58	AUS11	No change
Theatre, 13-17			
Islington Green, N1			
2XN			
	I	I	1

Public Carriago	DOT59	AUS12	No chango
Public Carriage	D0159	A0312	No change
Office, 15 Penton			
Street, N1 9PU	DOTCO	AUS13	No chongo
N1 Centre, Parkfield	DOT60	AUS13	No change
Street, N1	D D D D D D D D D D		
46-52 Pentonville	DOT61	AUS14	No change
Road, N1 9HF			
46 Essex Road, N1	DOT62	AUS15	N/A – site removed
8LN and 160-162			as development on
Packington Street,			site is near
N1 7UĞ			completion
Angel Square, EC1V	DOT63	AUS16	No change
1NY			
Windsor Street Car	DOT64	AUS17	AUS15
Park, N1 8QF		A0017	A0010
	DOTO		No chongo
Fayers Site, 202-	DOT65	VR1	No change
228 York Way,			
Former Venus			
Printers, 22-23			
Tileyard Road, 196-			
200 York Way, N7			
9AX			
230-238 York Way,	DOT66	VR2	No change
N7 9AG			_
Tileyard Studios,	DOT67	VR3	No change
Tileyard Road, N7			······································
9AH			
20 Tileyard Road,	DOT68	VR4	No change
N7 9AH	DOTOO	VICT	No change
4 Brandon Road, N7	DOT69	VR5	No change
9AA	00109	VKS	No change
	DOT70		N
The Fitzpatrick	DOT70	VR6	No change
Building, 188 York			
Way, N7 9AD			
43-53 Brewery	DOT71	VR7	No change
Road, N7 9QH			
55-61 Brewery	DOT72	VR8	No change
Road, N7 9QH			_
Rebond House, 98-	DOT73	VR9	No change
124 Brewery Road,			
N7 9BG			
King's Cross	DOT74	KC1	No change
Triangle Site,			
bounded by York			
Way, East Coast			
Main Line &			
Channel Tunnel Rail			
Link, N1			
176-178 York Way,	DOT75	KC2	No change
N1 0AZ; 57-65			
Randell's Road, N1			
Regents Wharf, 10,	DOT76	KC3	No change
12, 14, 16 and 18 All			
Saints Street, N1			
	1		1

Pentonville Prison, Caledonian Road, N7 8TT	DOT77	OIS24	No change
Leroy House, 436 Essex Road, N1 3QP	DOT135	OIS1	No change
The Ivories, 6-8 Northampton Street, N1 2HY	DOT136	OIS2	No change
Belgravia Workshops, 157-163 Marlborough Road, N19 4NF	DOT137	OIS3	No change
1 Kingsland Passage and the BT Telephone Exchange, Kingsland Green	DOT138	OIS4	No change
Bush Industrial Estate, Station Road, N19 5UN	DOT139	OIS5	No change
Site of Harvist Under Fives, 100 Hornsey Road, N7 7NG	DOT140	OIS6	No change
Highbury Delivery Office, 2 Hamilton Lane, N5 1SW	DOT141	OIS7	No change
Legard Works, 17a Legard Road, N5 1DE	DOT142	OIS8	No change
Ladbroke House, 62-66 Highbury Grove, N5 2AD	DOT143	OIS9	No change
500-502 Hornsey Road and Grenville Works, 2A Grenville Road, N19 4EH	DOT144	OIS10	No change
Park View Estate, Collins Road, N5	DOT145	OIS11	No change
202-210 Fairbridge Road, N19 3HT	DOT146	OIS12	No change
Highbury Roundhouse Community Centre, 71 Ronald's Road, N5 1XB	DOT147	OIS13	No change
17-23 Beaumont Rise, N19 3AA	DOT148	OIS14	No change
Athenaeum Court, 94 Highbury New Park, N5 2DN	DOT149	OIS15	No change
Harvist Estate Car Park, N7 7NJ	DOT150	OIS16	No change

Hathersage and	DOT151	OIS17	No change
Hathersage and Besant Courts,	DOTIST	01317	No change
Newington Green,			
N1 4RF			
Wedmore Estate	DOT152	OIS18	No change
	001152	01310	No change
Car Park, N19 4NU Charles Simmons	DOT108	OIS25	No chongo
	001106	01525	No change
House, 3 Margery Street, WC1X 0HP			
Amwell Street Water	DOT126	OIS26	No chongo
	001126	01520	No change
Pumping Station,			
EC1R		HC5	No. ch an sia
2 Holloway Road,	N/A – site added at	HC5	No change
N7 8JL and 4	Regulation 18 draft		
Highbury Crescent,	(November 2018)		
London, N5 1RN		1100	No. ale are are
Land adjacent to 40-	N/A – site added at	HC6	No change
44 Holloway Road,	Regulation 18 draft		
N7 8JL	(November 2018)	1/04	
Former York Road	N/A – site added at	KC4	No change
Station, 172-174	Regulation 18 draft		
York Way	(November 2018)	KOF	
Belle Isle Frontage,	N/A – site added at	KC5	No change
land on the east side	Regulation 18 draft		
of York Way	(November 2018)	1/00	
8 All Saints Street,	N/A – site added at	KC6	No change
N1 9RJ	Regulation 18 draft		
	(November 2018)	1/07	
All Saints Triangle,	N/A – site added at	KC7	No change
Caledonian Rd, N1	Regulation 18 draft		
9RR	(November 2018)	ARCH11	No. ale are are
Dwell House, 619-	N/A – site added at	ARCHIT	No change
639 Holloway Road,	Regulation 18 draft		
N19 5SS	(November 2018)		No. ale are are
379-391 Camden	N/A – site added at	NH12	No change
Road and 341-345	Regulation 18 draft		
Holloway Road	(November 2018) N/A – site added at	01040	No. ch on so
25-27 Horsell Road,		OIS19	No change
N5 1XL	Regulation 18 draft		
Varnan Sauara	(November 2018) N/A – site added at	OIS20	No chongo
Vernon Square,		01520	No change
Penton Rise, WC1X	Regulation 18 draft		
9EW	(November 2018)	01921	No obongo
Former railway	N/A – site added at Regulation 18 draft	OIS21	No change
sidings adjacent to			
and potentially	(November 2018)		
including Caledonian Road			
Station			
114 Balls Pond	N/A – site added at	OIS22	No change
Road and 1 King	Regulation 18 draft		NU CHANYE
Henry's Walk, N1	(November 2018)		
4NL			

1 Lowther Road, N7 8US	N/A – site added at Regulation 18 draft (November 2018)	OIS23	No change
34 Brandon Road, London N7 9AA	N/A – site added at Regulation 18 draft (November 2018)	VR10	No change
Royal Bank of Scotland, 40-42 Islington High Street, N1 8EQ	N/A – site added at Regulation 18 draft (November 2018)	AUS18	AUS1

[This page has been deliberately left blank]

Would you like this information in another language or reading format such as Braille, large print, audio or Easy Read? Please contact us and where possible we will meet your request.

Please contact 020 7527 2720/6799

Planning Policy Islington Council Town Hall, Upper Street London N1 2UD

E: <u>planningpolicy@islington.gov.uk</u> W: www.islington.gov.uk/localplan

Published September 2019